IMPACTS FOR D8

Winds – High

Storm Surge – Extreme

Rainfall/Flash Flooding - High

**Tornadoes – Low** 

Waves - High

# TROPICAL STORM SALLY BRIEFING



11:00 AM CDT

Sunday, September 13, 2020

Prepared by:

Chris Landsea

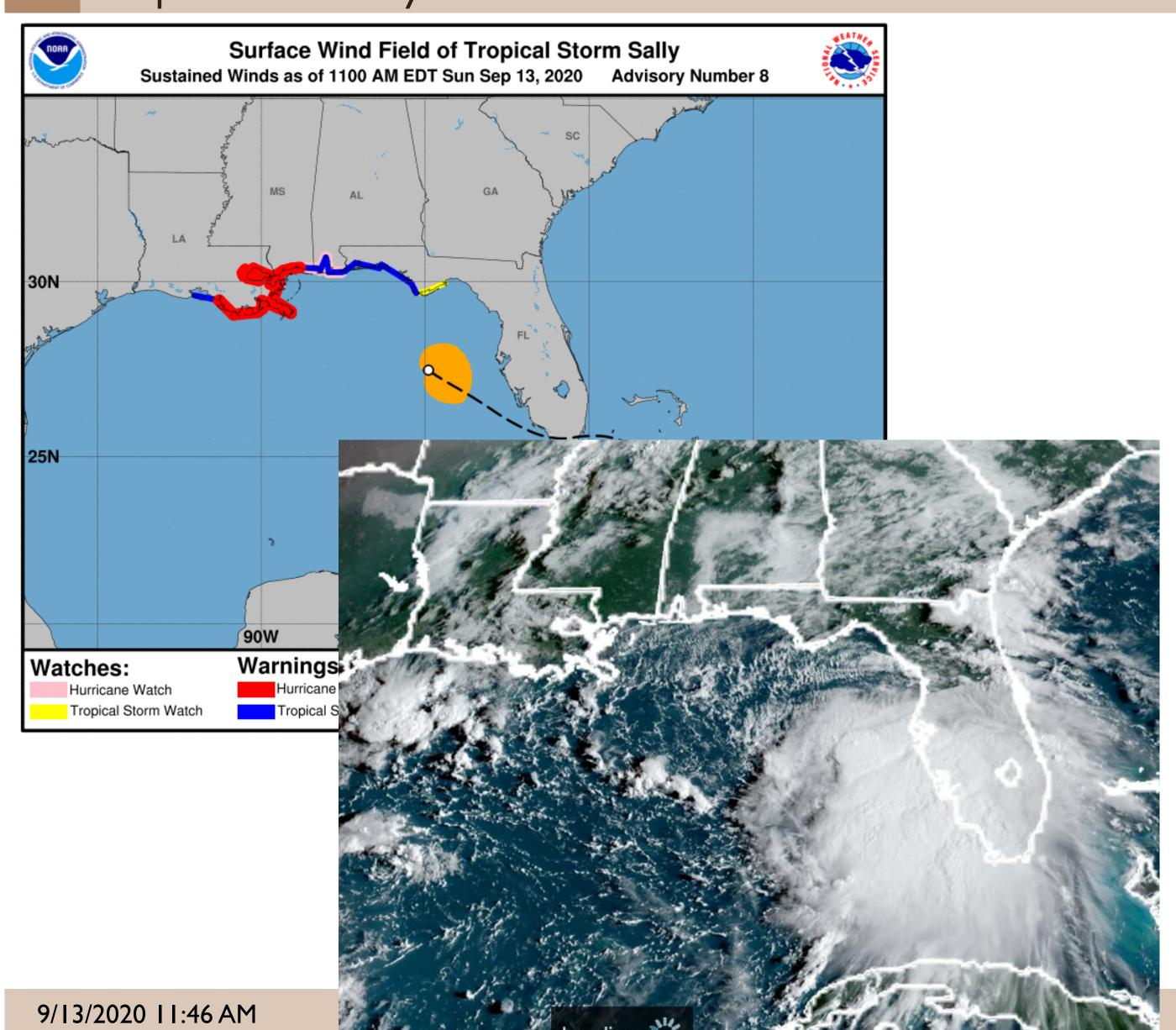
Tropical Analysis and Forecast Branch NWS National Hurricane Center



### Situation Overview

## Tropical Analysis and Forecast Branch NWS National Hurricane Center

#### Tropical Storm Sally



...SALLY EXPECTED TO STRENGTHEN
TONIGHT AND MONDAY...
...LIFE-THREATENING STORM SURGE,
HURRICANE-FORCE WINDS AND HEAVY
RAINFALL EXPECTED ALONG PORTIONS
OF THE NORTHERN GULF COAST
STARTING ON MONDAY...

SUMMARY OF 1000 AM CDT INFORMATION

LOCATION...27.5N 84.9W

ABOUT 115 NM W OF ST. PETERSBURG FL ABOUT 245 NM KM ESE OF MOUTH OF MISSISSIPPI RIVER MAXIMUM SUSTAINED WINDS 50 KT

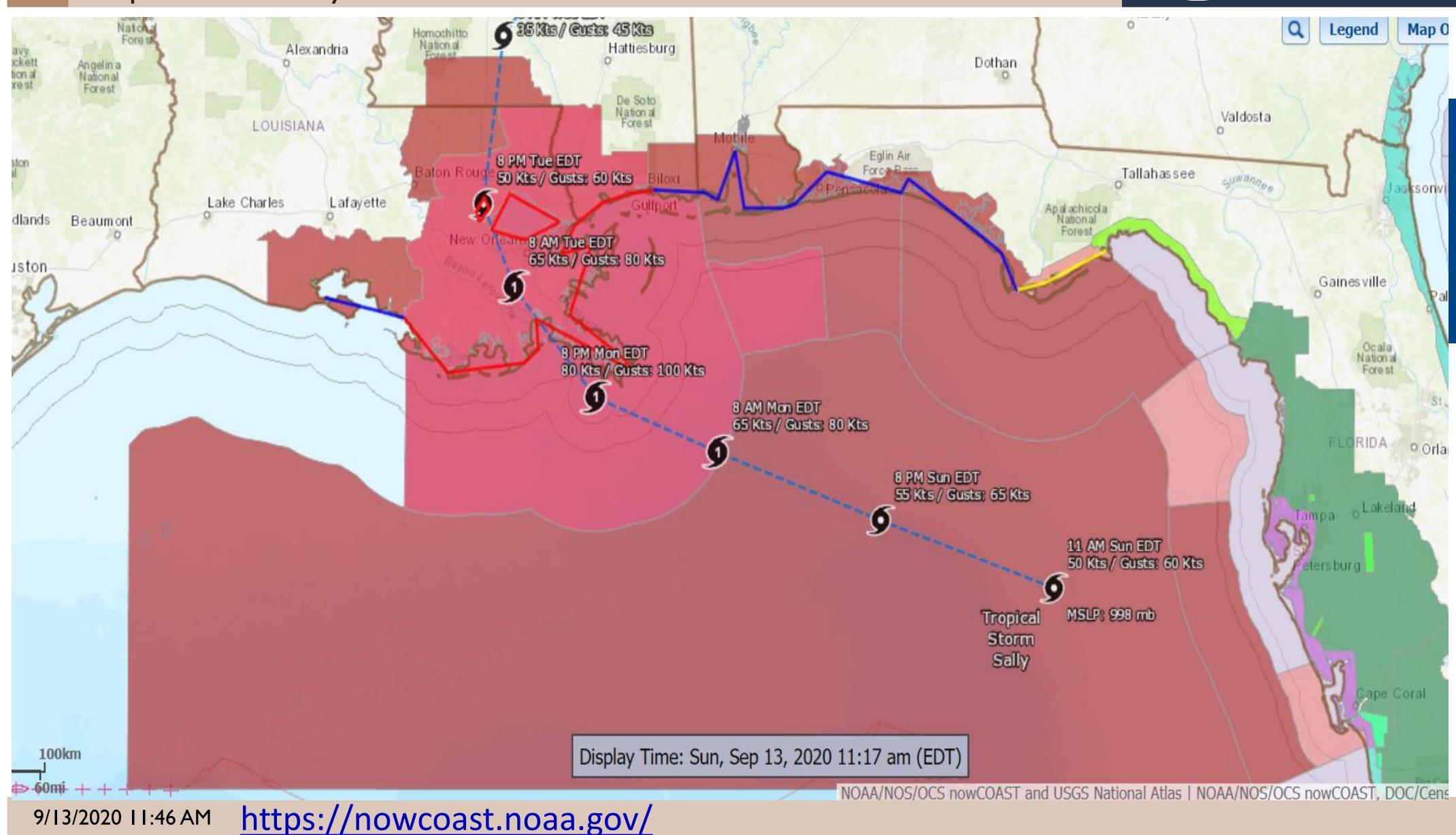
PRESENT MOVEMENT...WNW AT 11 KT

SIZE (IN NM)
50 KT..... 30NE 30SE 0SW 0NW.
34 KT..... 60NE 80SE 0SW 20NW.
12 FT SEAS.. 30NE 30SE 0SW 30NW.
PEAK SEAS 15 FT

## Hazards Map

#### Tropical Analysis and Forecast Branch NWS National Hurricane Center

### Tropical Storm Sally



Hurricane Warning

Tropical Storm Warning

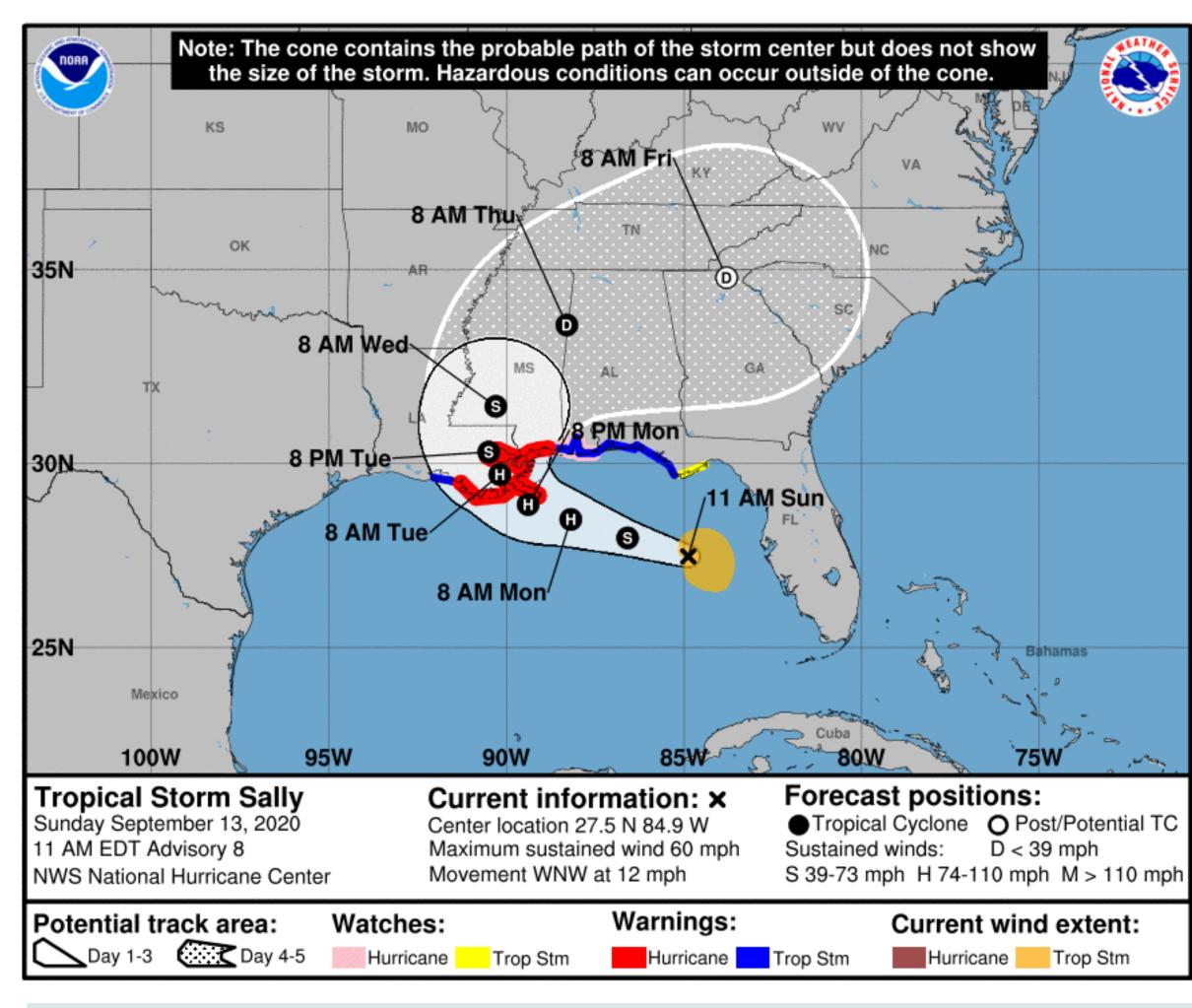
Hurricane Watch

Tropical Storm Watch

### Forecast Information

### Tropical Storm Sally





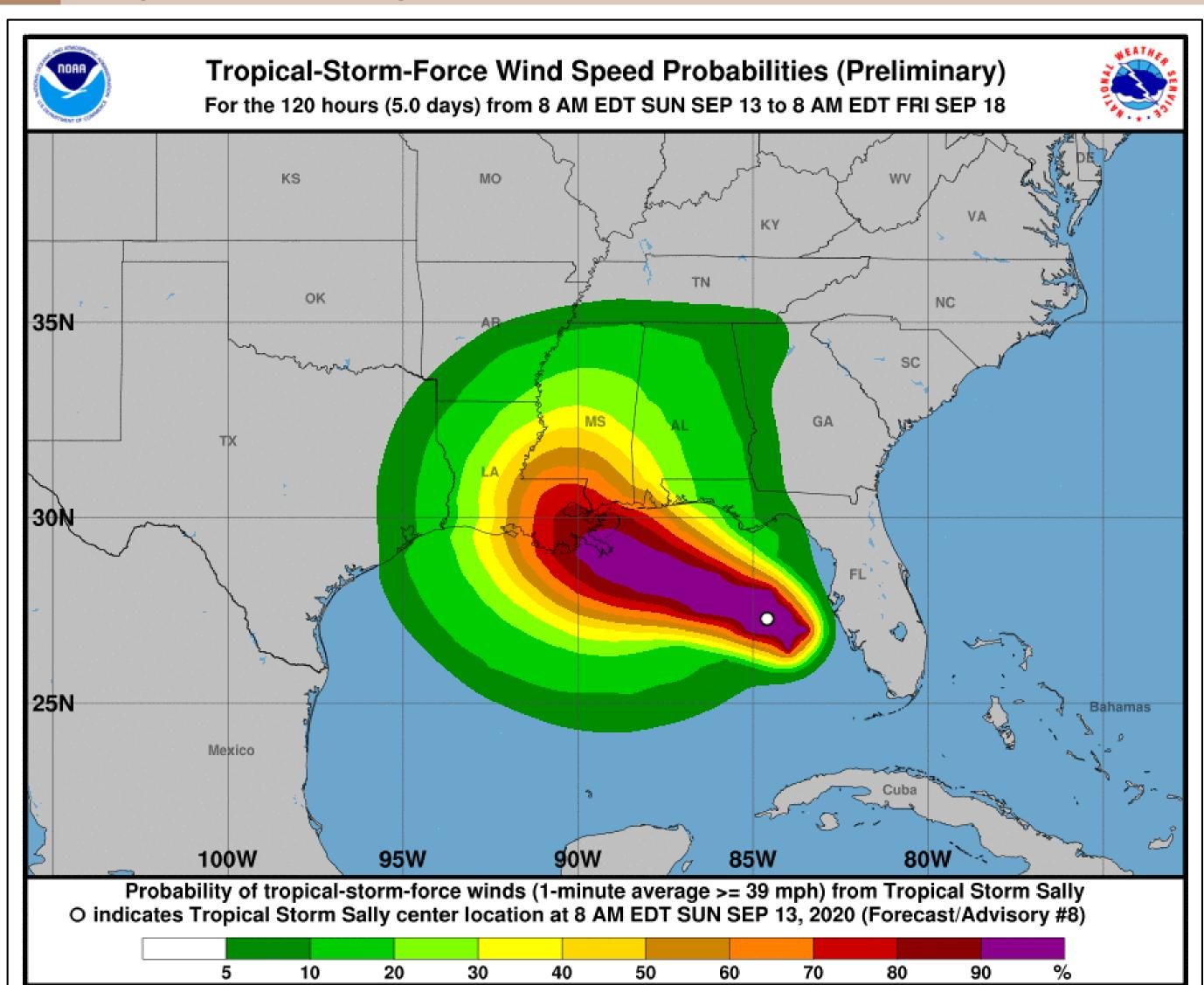
**NOTE:** Do not focus on the exact track. Impacts can occur well outside the area enclosed by the cone.

- Sally will turn gradually toward the NW and slow down during the next three days
- Steady strengthening is expected until landfall
- Landfall timing is uncertain due to the anticipated slow speed: Anytime between Monday noon and Tuesday morning
- Hurricane Category I forecast, but could attain Category 2 by landfall
- Current center forecast positions through the next 5 days illustrated by dots
- White swath of potential track is average track error added to each side of the forecast track through day 3
- Hatched swatch of potential track is average track error added to each side of the forecast track days 4-5

\*\* Swaths are calculated using average track errors and actual track may be well inside, or possibly outside the potential track areas indicated.

## T.S. Wind Speed Probabilities

### Tropical Storm Sally



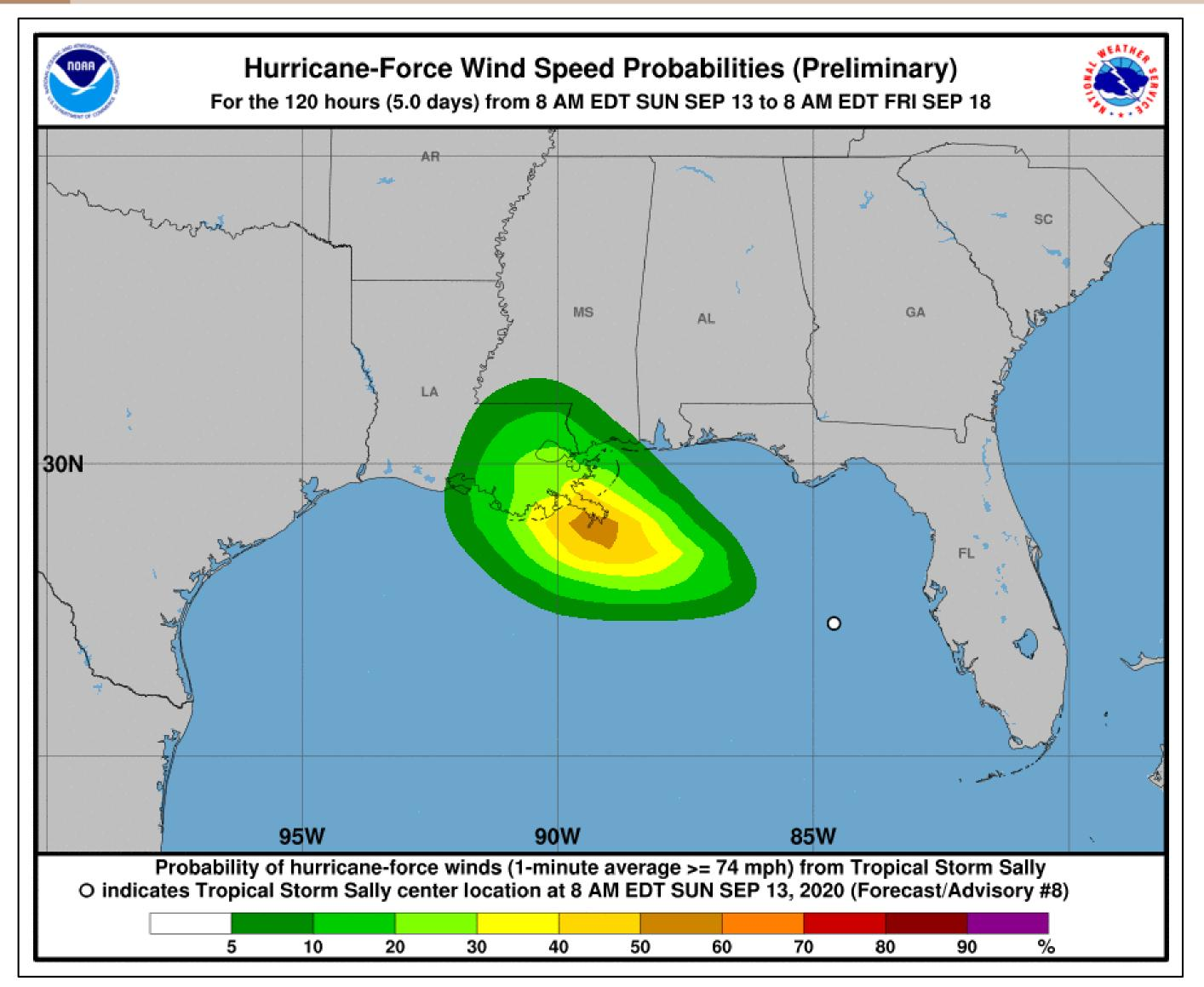


- Apalachicola, FL 20%
- Panama City and Destin, FL 20%
- Pensacola, FL 30%
- Mobile and Dauphin Island, AL 50%
- Pascagoula and Gulfport, MS 65%
- New Orleans, LA 75%
- Venice and Grand Isle, LA 85%
- Morgan City and Vermillion Bay, LA 65%
- Cameron and Lake Charles, LA 30%
- Port Arthur, LA (Sabine Pass) 15%
- Probabilities of sustained tropical storm force winds (34 kt to 63 kt)
   over the next 5 days, based off this cyclone's wind radii and track.
- Clear or dark green are the lowest chances of 0-30%.
- Yellow to orange is 31-70%
- Red through purple are the highest probabilities of 71%-100%
- See the color bar below the image for more details.

## Hurricane Wind Speed Probabilities

## Tropical Analysis and Forecast Branch NWS National Hurricane Center

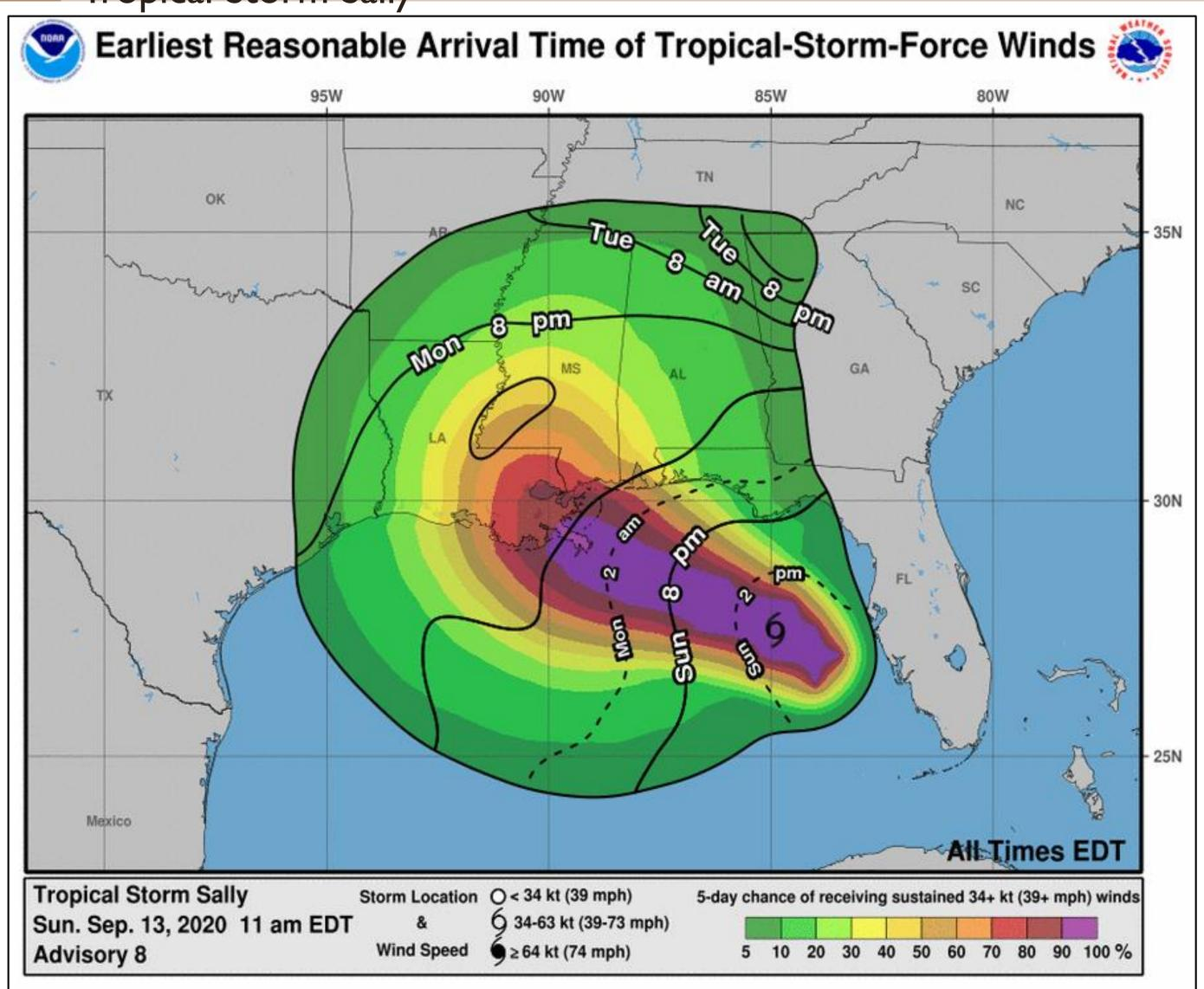
### Tropical Storm Sally



- Pascagoula and Gulfport, MS 10%
- New Orleans, LA 20%
- Venice and Grand Isle, LA 20%
- Morgan City and Vermillion Bay, LA 10%
- Probabilities of sustained hurricane force winds (64 kt +) over the next 5 days, based off this cyclone's wind radii and track.
- Clear or dark green are the lowest chances of 0-30%.
- Yellow to orange is 31-70%
- See the color bar below the image for more details.

## Earliest Reasonable Time of Arrival and Tropical Storm Windspeed Probabilities

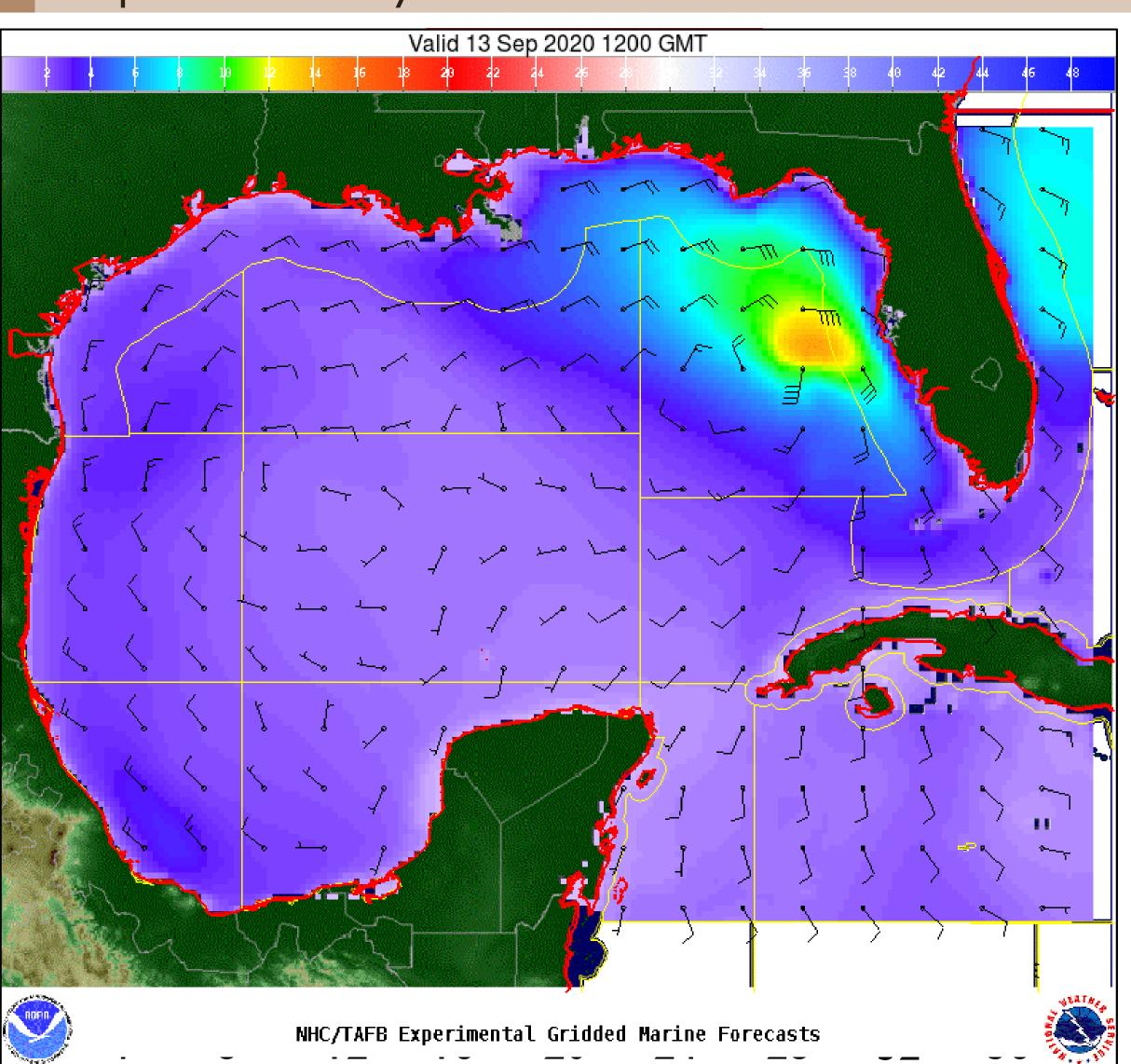
Tropical Storm Sally





## Tropical Analysis and Forecast Branch NWS National Hurricane Center

- Apalachicola, FL this evening
- Panama City and Destin, FL late tonight
- Pensacola, FL late tonight
- Mobile and Dauphin Island, AL Monday morning
- Pascagoula and Gulfport, MS Monday morning
- New Orleans, LA Monday morning
- Venice and Grand Isle, LA Monday morning
- Morgan City and Vermillion Bay, LA Monday noon
- Cameron and Lake Charles, LA Monday noon
- Port Arthur, LA (Sabine Pass) Monday afternoon
- The earliest reasonable time of arrival of Tropical Storm Force Winds (34kt to 63 kt) for this cyclone based off the current track and wind radii.
- Clear or dark green are the lowest chances of 0-30%.
- Yellow to orange is 31-70%
- Red through purple are the highest probabilities of 71%-100%
- See the color bar below the image for more details.



**Current Conditions** 

7am CDT, Sunday, September 13th, 2020

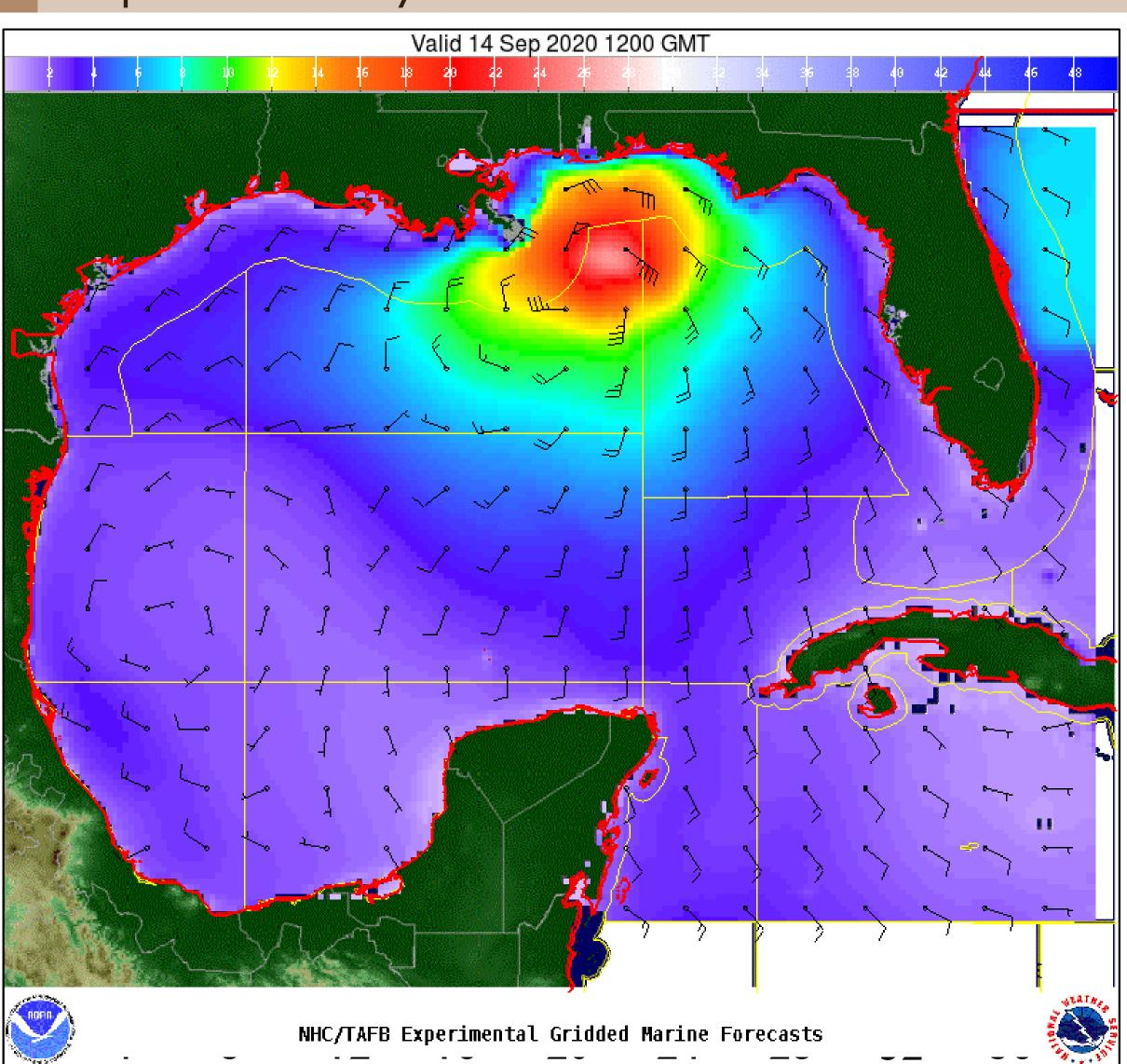
Peak Winds: 20 kt (in D8 SRR)

Peak Seas: 8 ft (in D8 SRR)

## Wind And Waves

## Tropical Analysis and Forecast Branch NWS National Hurricane Center

### Tropical Storm Sally

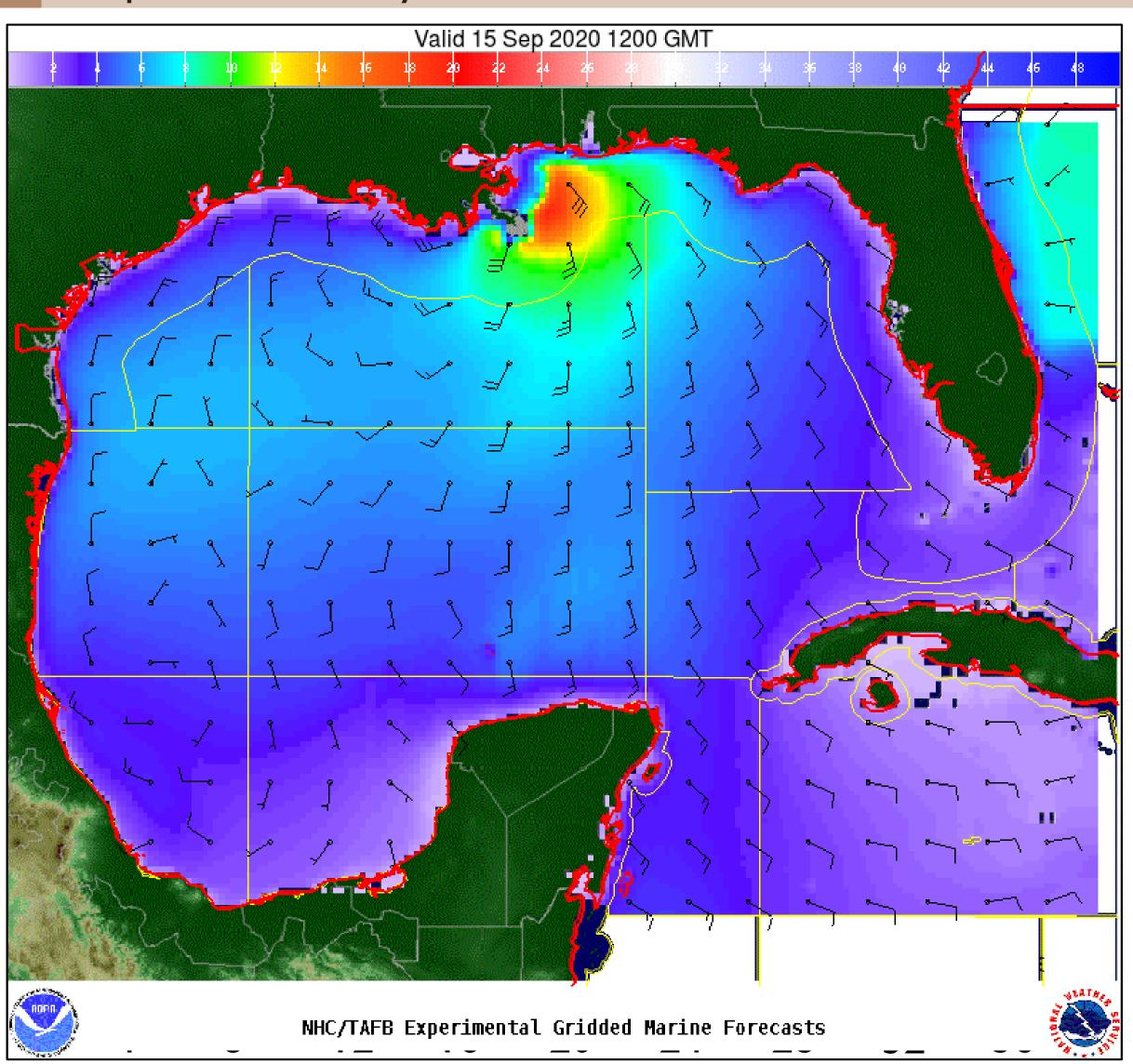


24 Hour Forecast

7am CDT, Monday, September 14th, 2020

Peak Winds: 65 kt

Peak Seas: 25 ft

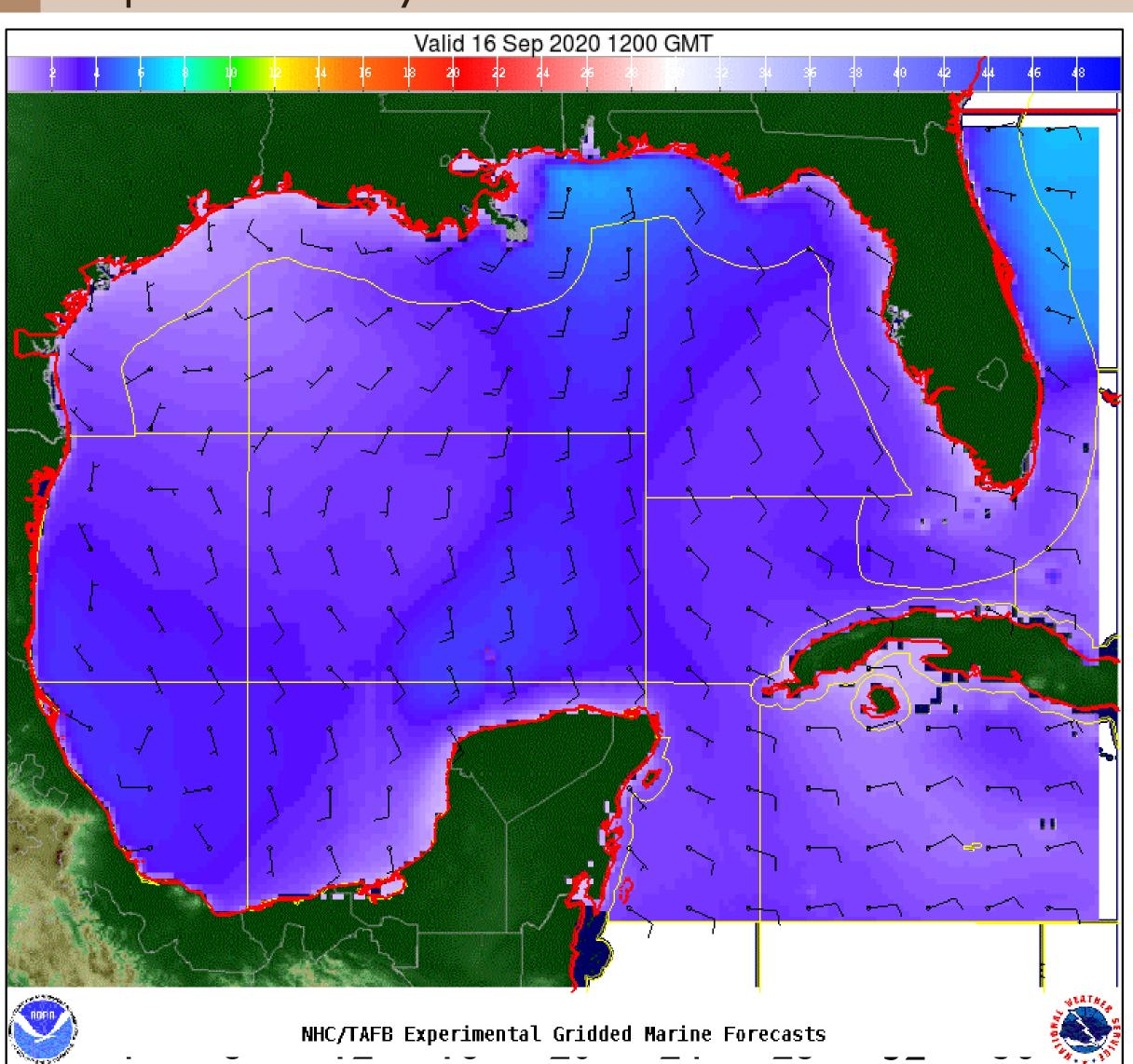


48 Hour Forecast

7am CDT, Tuesday, September 15<sup>th</sup>, 2020

Peak Winds: 65 kt

Peak Seas: 20 ft



72 Hour Forecast

7am CDT, Wednesday, September 16th, 2020

Peak Winds: 20 kt (over water)

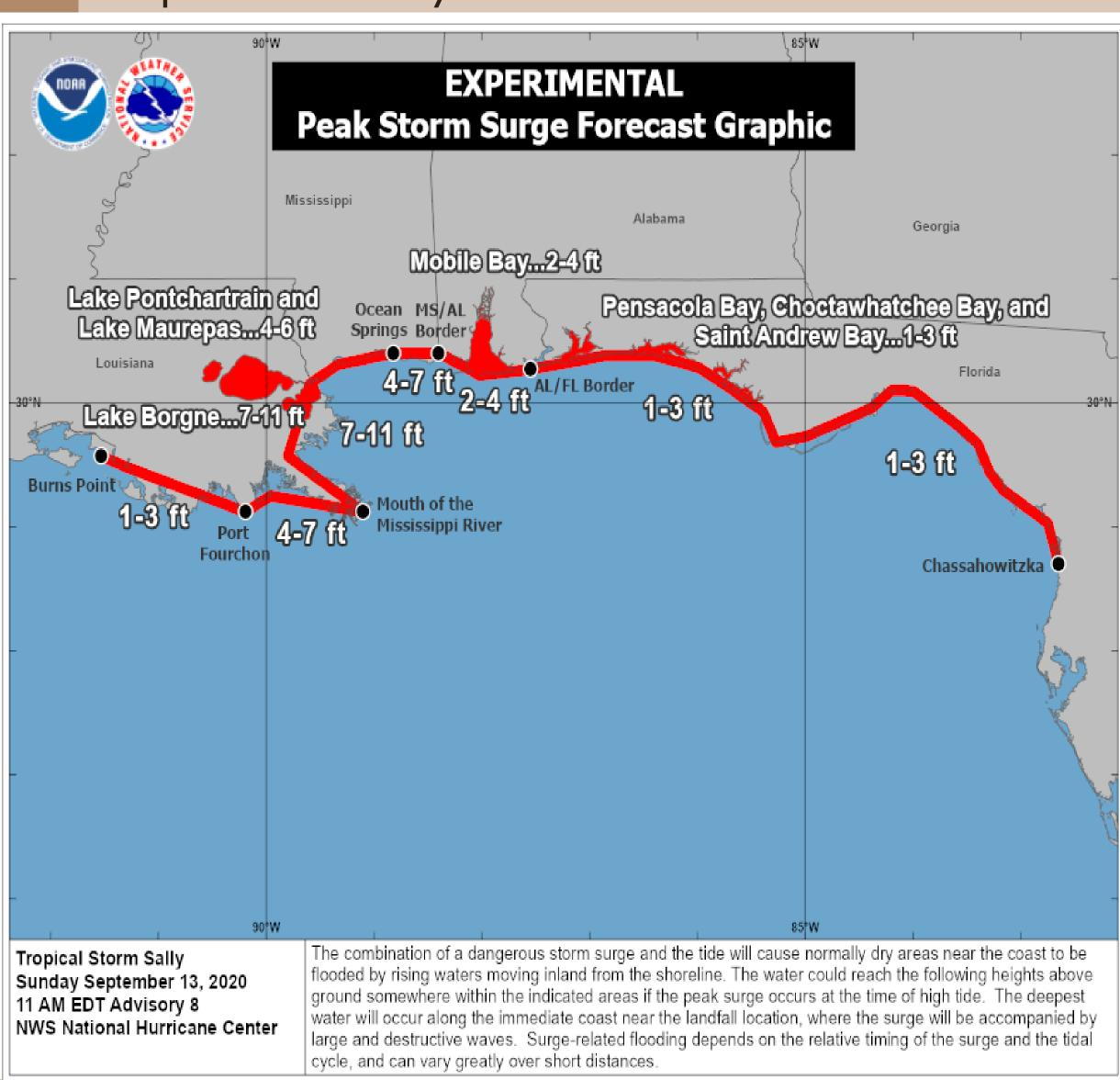
Peak Seas: 8 ft

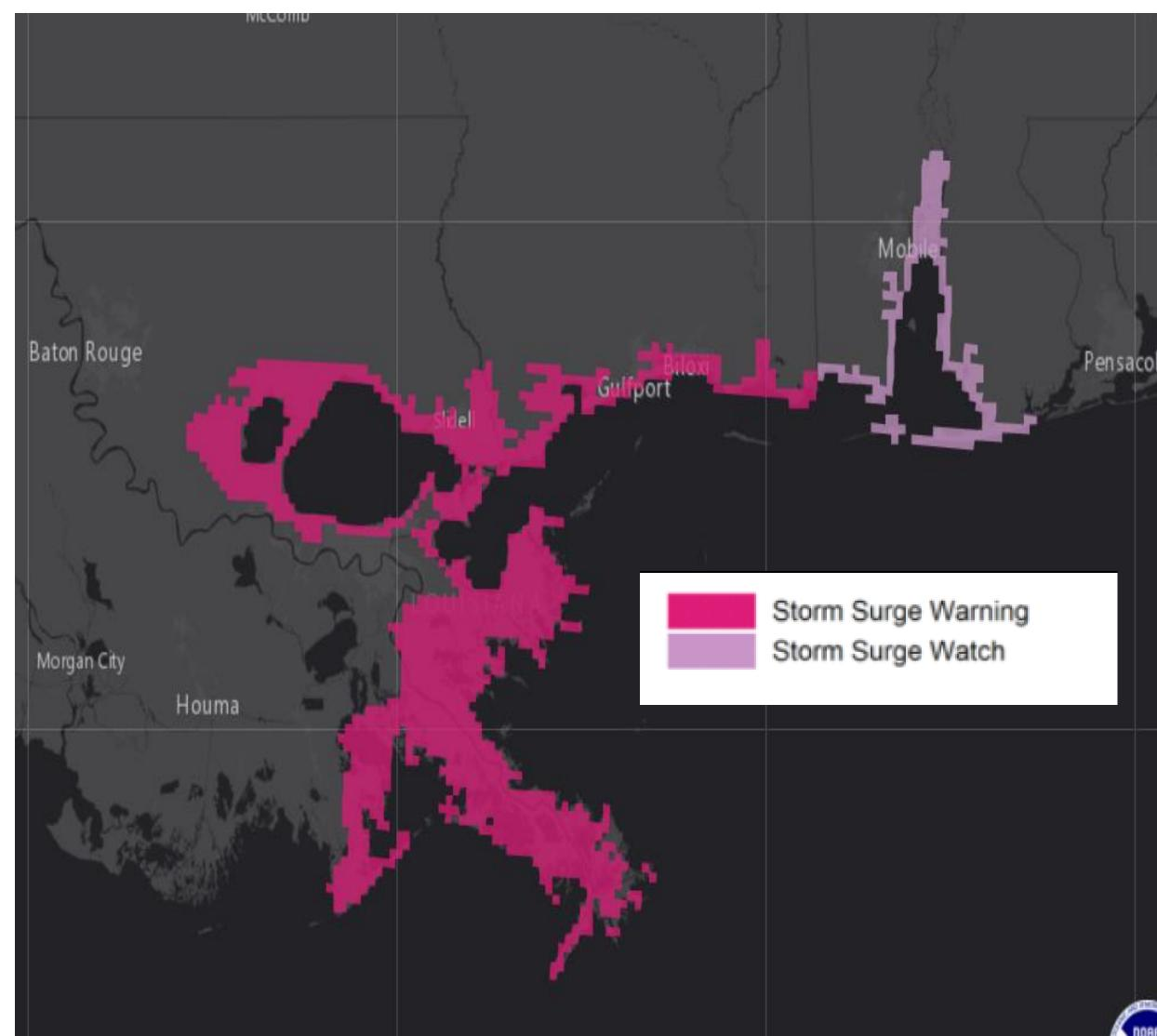
### Potential Peak Storm Surge and Storm Surge Warning



## Tropical Analysis and Forecast Branch NWS National Hurricane Center

### Tropical Storm Sally



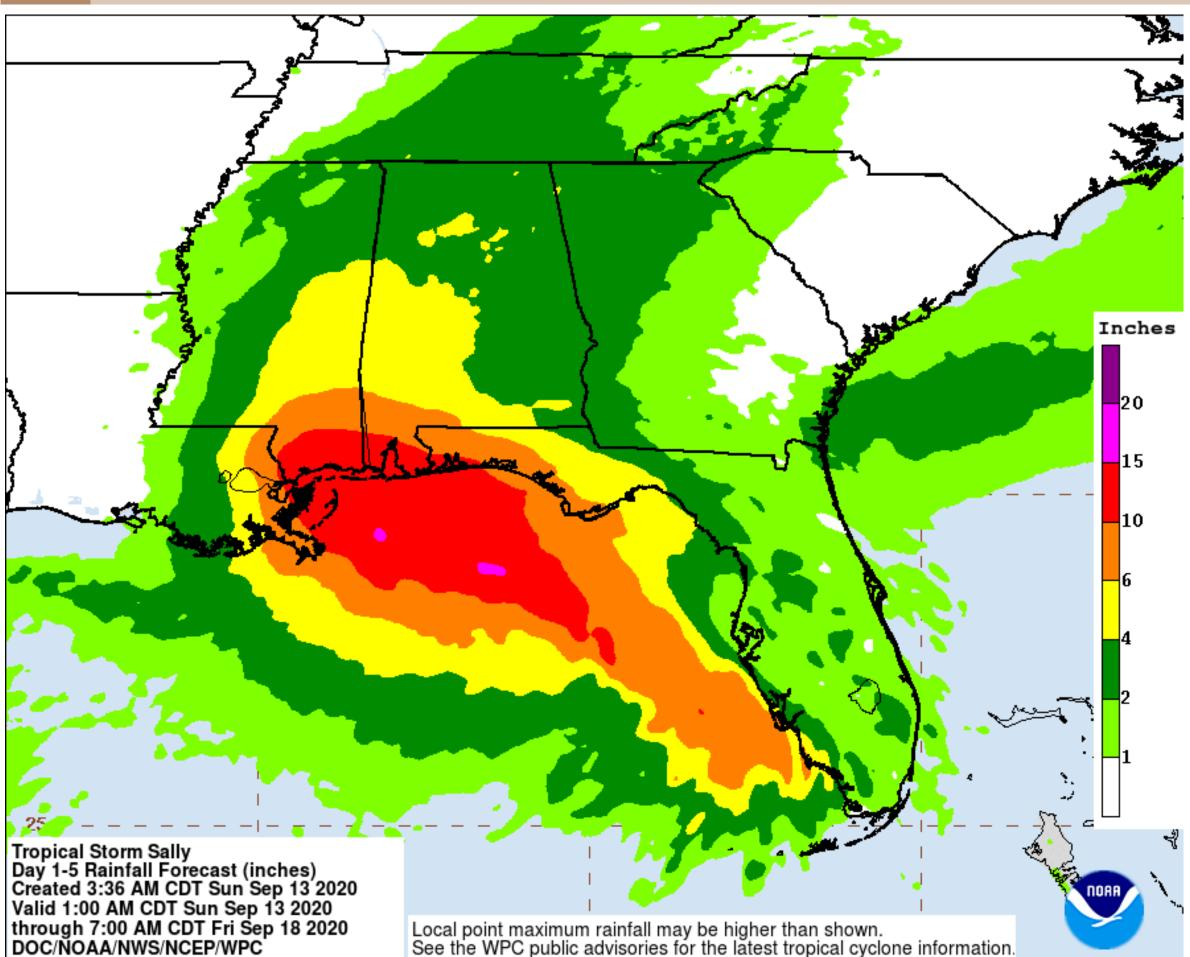


### Expected Storm Total Rainfall and Chance of Rainfall Flooding

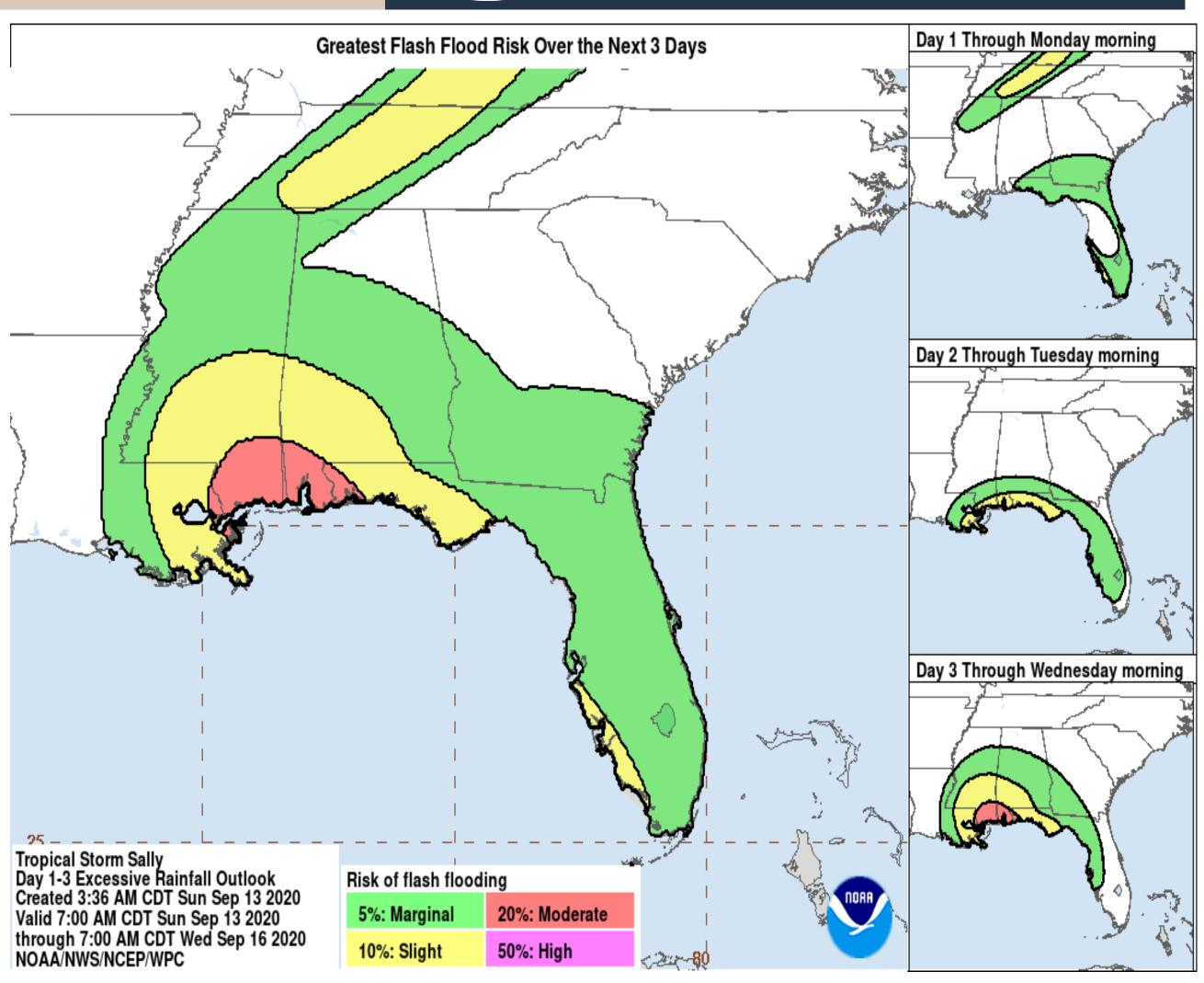
## SEATHER SERVICE

## Tropical Analysis and Forecast Branch NWS National Hurricane Center

### Tropical Storm Sally



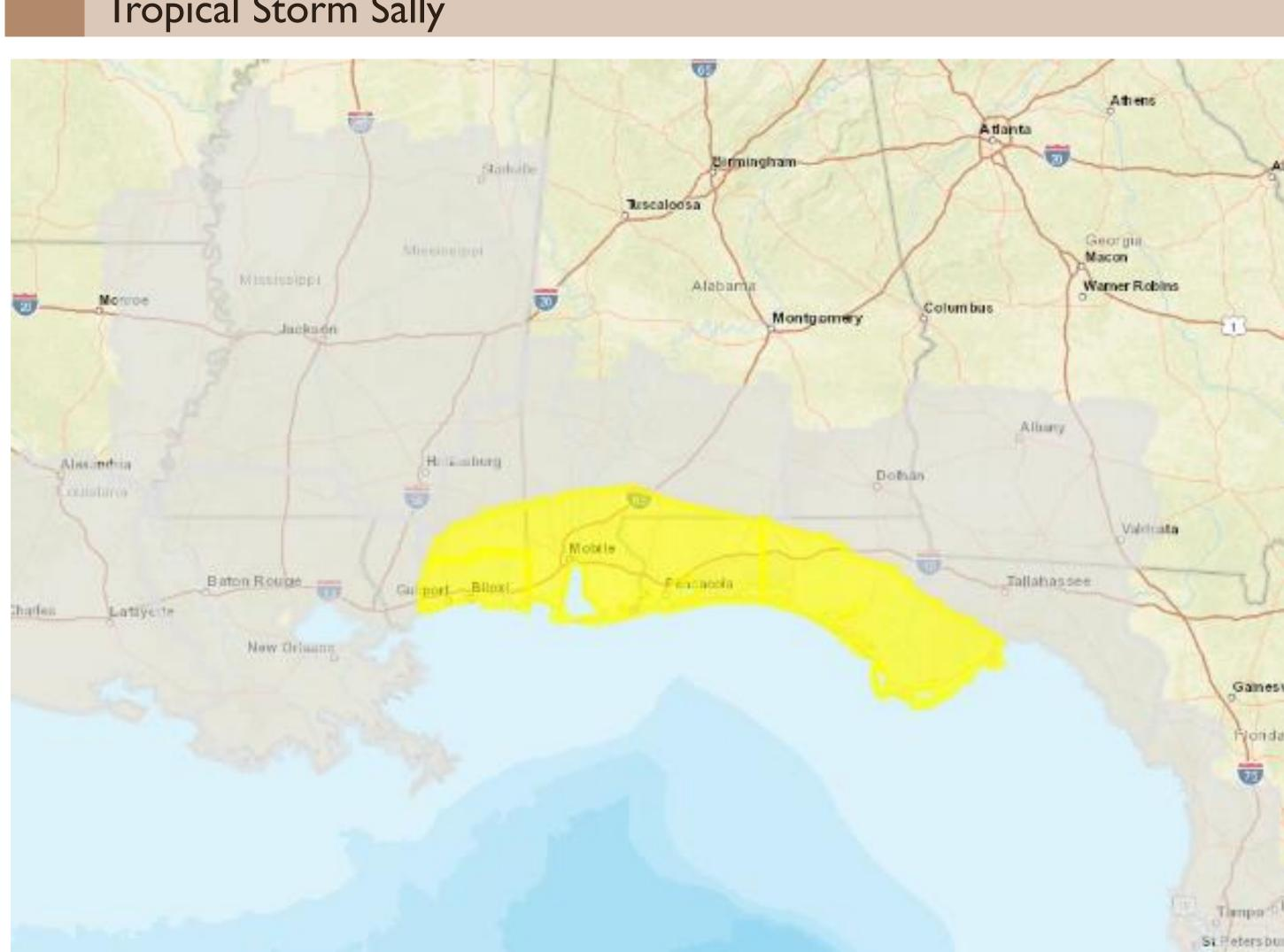
Total rainfall in inches through Friday morning



Valid through Wednesday morning

## Tornado Outlook – Day I

### Tropical Storm Sally





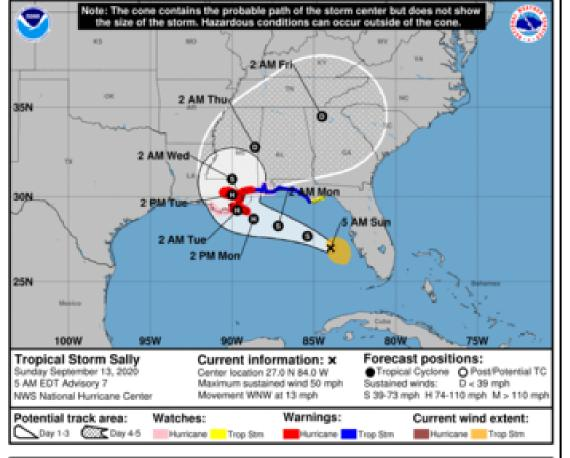
- Slight chance for a few tornadoes
- Valid through Wednesday morning





#### Key Messages for Tropical Storm Sally Advisory 7: 5:00 AM EDT Sun Sep 13, 2020

- 1. An extremely dangerous and life-threatening storm surge is now expected, and a Storm Surge Warning is in effect for areas outside the southeastern Louisiana Hurricane and Storm Damage Risk Reduction System from Port Fourchon Louisiana to the Mississippi/Alabama border. Residents in these areas should follow any advice given by local officials.
- 2. Hurricane conditions are expected by early Tuesday from Grand Isle, Louisiana to Ocean Springs, Mississippi, including Metropolitan New Orleans, with tropical storm conditions likely by Monday. Preparations should be rushed to completion in those areas.
- 3. Tropical Storm Sally is expected to produce flash flooding across southern and central Florida and prolong existing minor river flooding across Central Florida through Monday. Significant flash flooding and minor to isolated major river flooding is likely across portions of the Central Gulf Coast from Monday through the middle of the week.





For more information go to hurricanes.gov

- Marine Key Messages:
- Seas to build to 25-30 ft on Monday and Tuesday in NE Gulf of Mexico
- Seas to gradually subside on Wednesday

#### IMPACTS FOR D8

Winds – High

Storm Surge – Extreme

Rainfall/Flash Flooding - High

**Tornadoes – Low** 

Waves - High



# TROPICAL STORM SALLY BRIEFING

You can contact the Tropical Analysis and Forecast Branch at 305-229-4424

The Next Briefing Will Be: Monday I 1:00 AM CDT

You can always find get the latest graphics and information for this storm at www.hurricanes.gov