IMPACTS FOR D7

Winds/US Coast – Extreme

Winds/SRR – Extreme

Waves/US Coastal – Extreme

Waves/SRR – Extreme

HURRICANE MILTON BRIEFING

6:00 PM EDT Sunday, October 6, 2024 Prepared by: Eric Christensen Tropical Analysis and Forecast Branch NWS National Hurricane Center

NATIONAL URRECANE CENTER MIAMI FLORIDA

NHC_TAFB

<u>through next 5 days</u> US Storm Surge – <mark>High</mark> US Rainfall/Flash Flooding – <mark>High</mark> US Tornadoes – Unknown



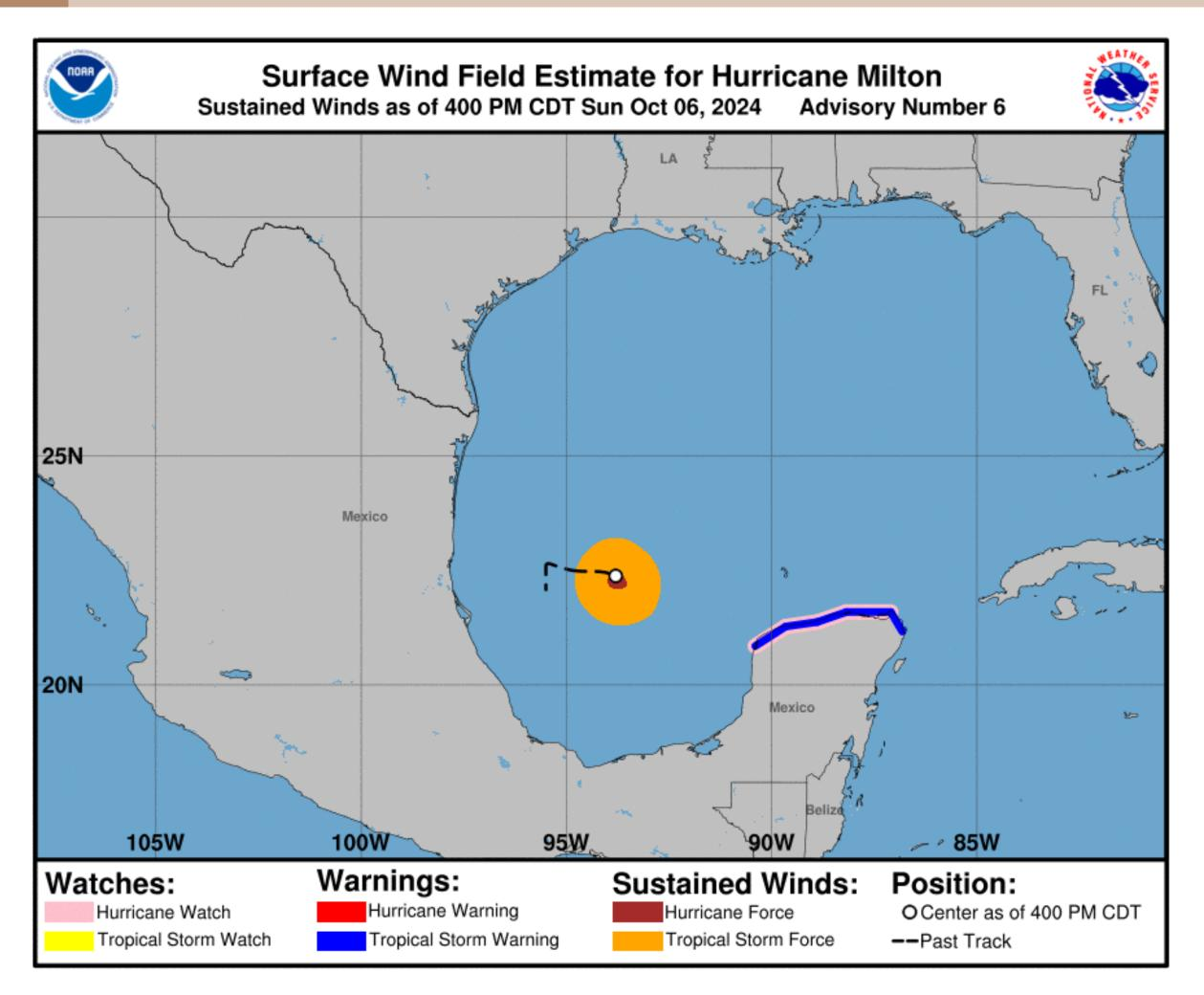
www.nhc.noaa.gov





Situation Overview

Hurricane Milton





...MILTON CONTINUING TO RAPIDLY INTENSIFY... ...HURRICANE WATCH ISSUED FOR THE NORTHERN COAST OF YUCATAN PENINSULA...

SUMMARY OF 400 PM CDT...2100 UTC...INFORMATION

LOCATION...22.4N 93.8W ABOUT 240 NM WNW OF PROGRESO MEXICO ABOUT 700 NM WSW OF TAMPA FLORIDA MAXIMUM SUSTAINED WINDS...75 KNOTS PRESENT MOVEMENT...E OR 100 DEGREES AT 6 KNOTS MINIMUM CENTRAL PRESSURE...983 MB





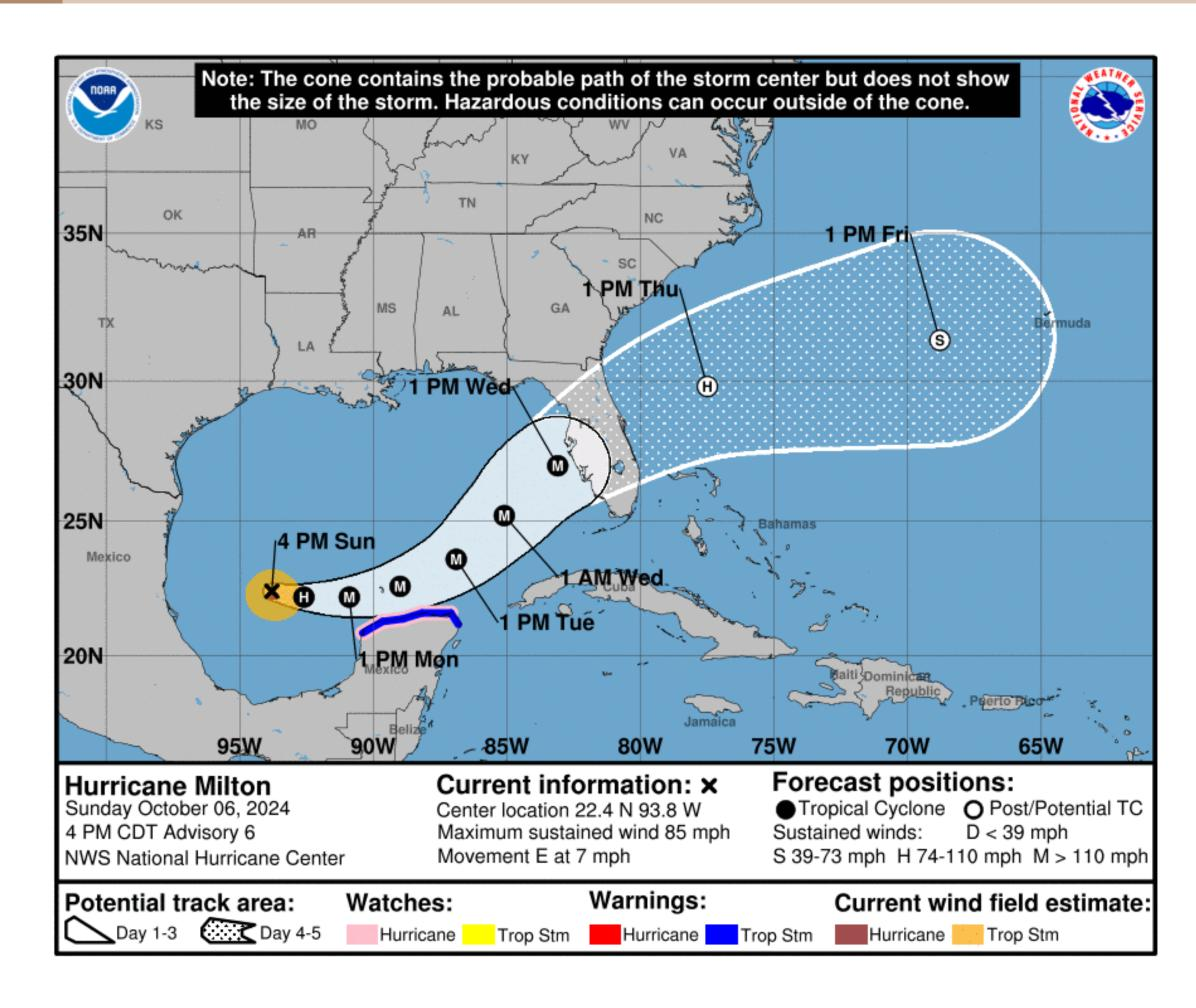






Forecast Information

Hurricane Milton



NOTE: Do not focus on the exact track. Impacts can occur well outside the area enclosed by the cone.

10/6/2024 6:05 PM



- Milton will intensify to a major hurricane Mon as it moves into more favorable conditions over the southcentral Gulf
- Milton is expected to maintain major hurricane intensity as it makes landfall on the west-central Florida coast on Wed.
- Hurricane conditions are expected off northeast Florida Thu into Fri
- Current center forecast positions through the next 5 days (if applicable) illustrated by dots
- White swath of potential track error added to each side of the forecast track through day 3
- Hatched swatch of potential track error added to each side of the forecast track days 4-5

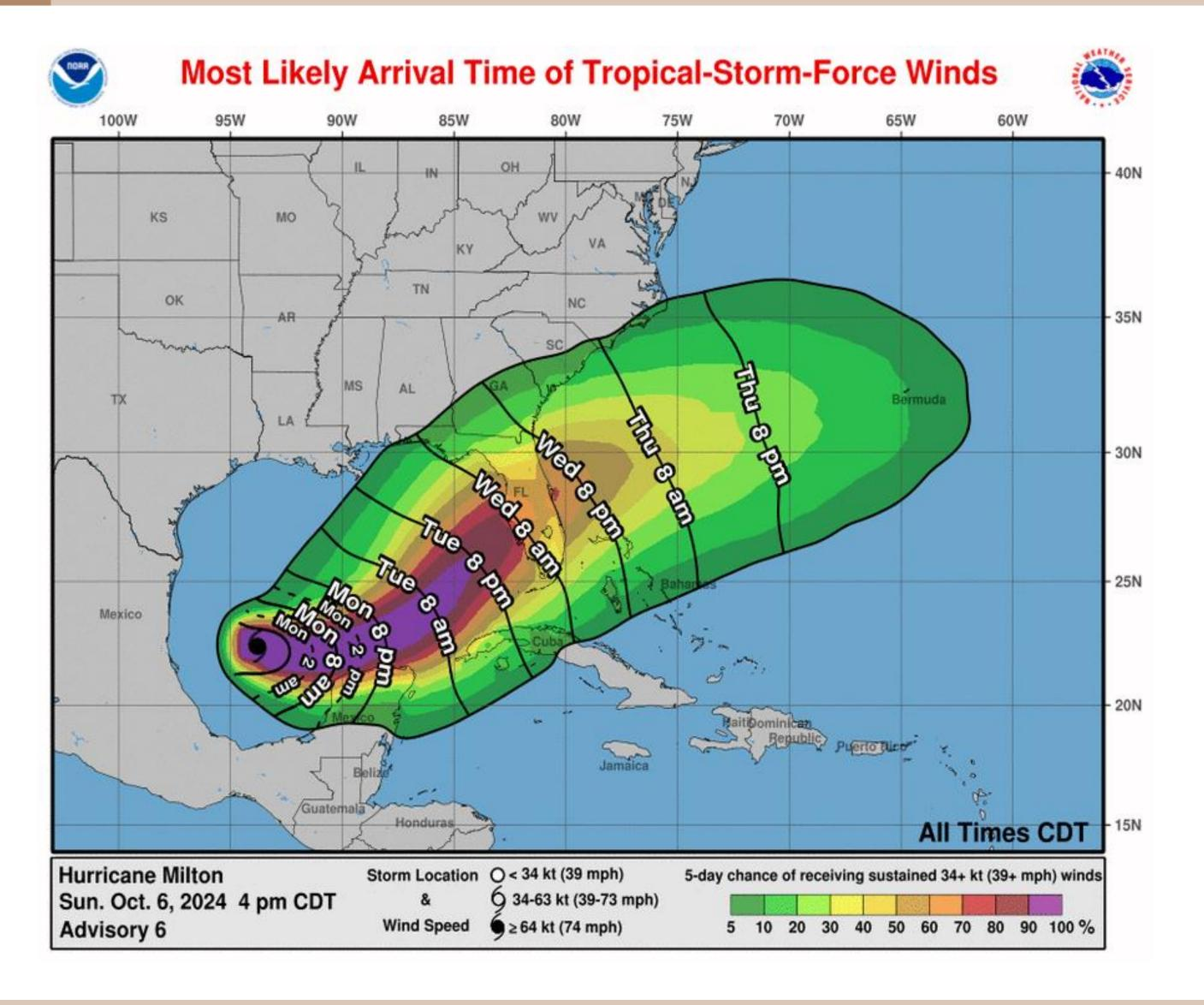
** Swaths are calculated using average track errors and actual track may be well inside, or possibly outside the potential track areas indicated.





T.S. Wind Speed Probabilities

Hurricane Milton



10/6/2024 6:05 PM



Venice – 84%	Cocoa Beach-72%
Tampa – 80%	Ft Pierce-67%
Naples-72%	West Palm Beach-56%
Ft Myers-60%	Ft Lauderdale-49%
Cedar Key – 58%	Mayport NS-45%
Key West – 48%	Jacksonville-28%
Marathon – 42%	Miami-26%

- Probabilities of sustained tropical storm force winds (34 kt to 63 kt) over the next 5 days, based off this cyclone's wind radii and track.
- Clear or dark green are the lowest chances of 0-30%.
- Yellow to orange is 31-70%
- Red through purple are the highest probabilities of 71%-100%
- See the color bar below the image for more details.

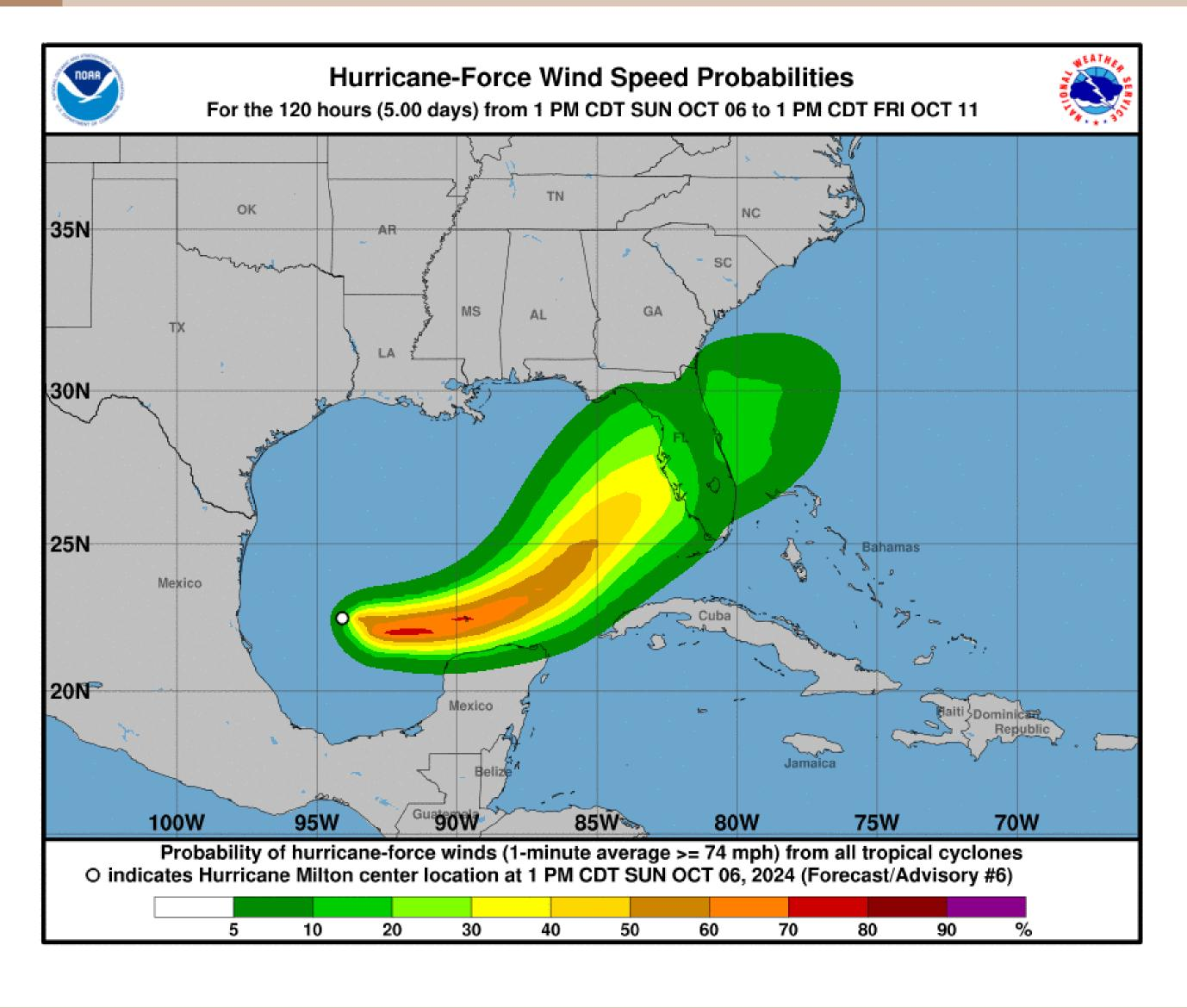






Hurricane Wind Speed Probabilities

Hurricane Milton



10/6/2024 6:05 PM

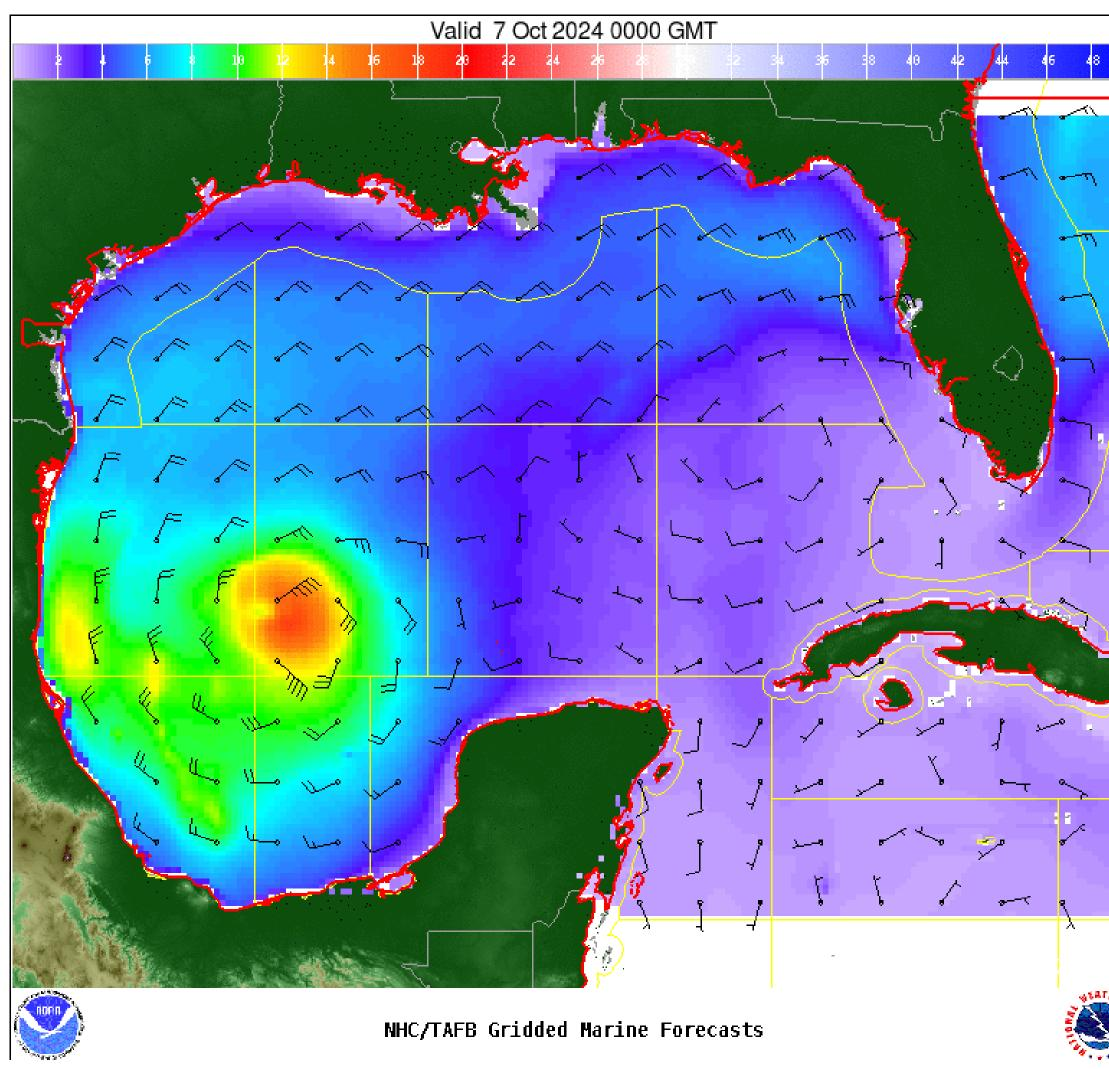


- Venice 35% Cocoa Beach-17% Tampa – 31% Ft Pierce-14% Naples - 21% West Palm Beach-9% Ft Myers - 16% Ft Lauderdale-6% Cedar Key - 18% Mayport NS-10% Key West – 6% Jacksonville-3% Marathon – 4% Miami-2%
- Probabilities of sustained hurricane force winds (64 kt +) over the next 5 days, based off this cyclone's wind radii and track.
- Clear or dark green are the lowest chances of 0-30%.
- Yellow to orange is 31-70%
- Red through purple are the highest probabilities of 71%-100%
- See the color bar below the image for more details.





Hurricane Milton



10/6/2024 6:05 PM





Current Conditions Sunday evening, Oct 6, 2024 Peak Winds: 55 kt Peak Seas: 16 ft

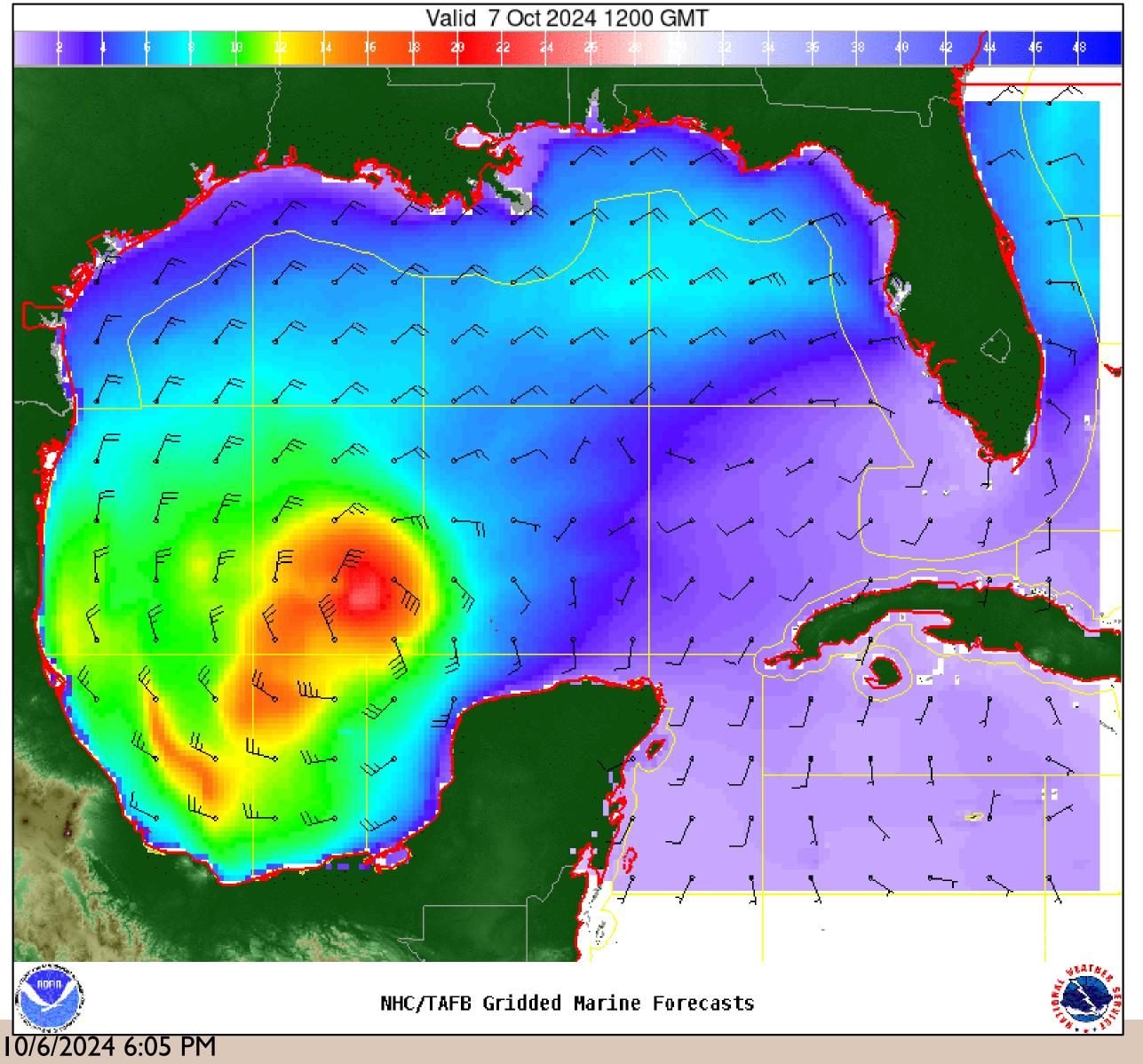
Wave heights are in feet







Hurricane Milton





Tropical Analysis and Forecast Branch NWS National Hurricane Center

24 Hour Forecast Monday morning, Oct 7, 2024 Peak Winds: 85 kt Peak Seas: 26 ft

Wave heights are in feet

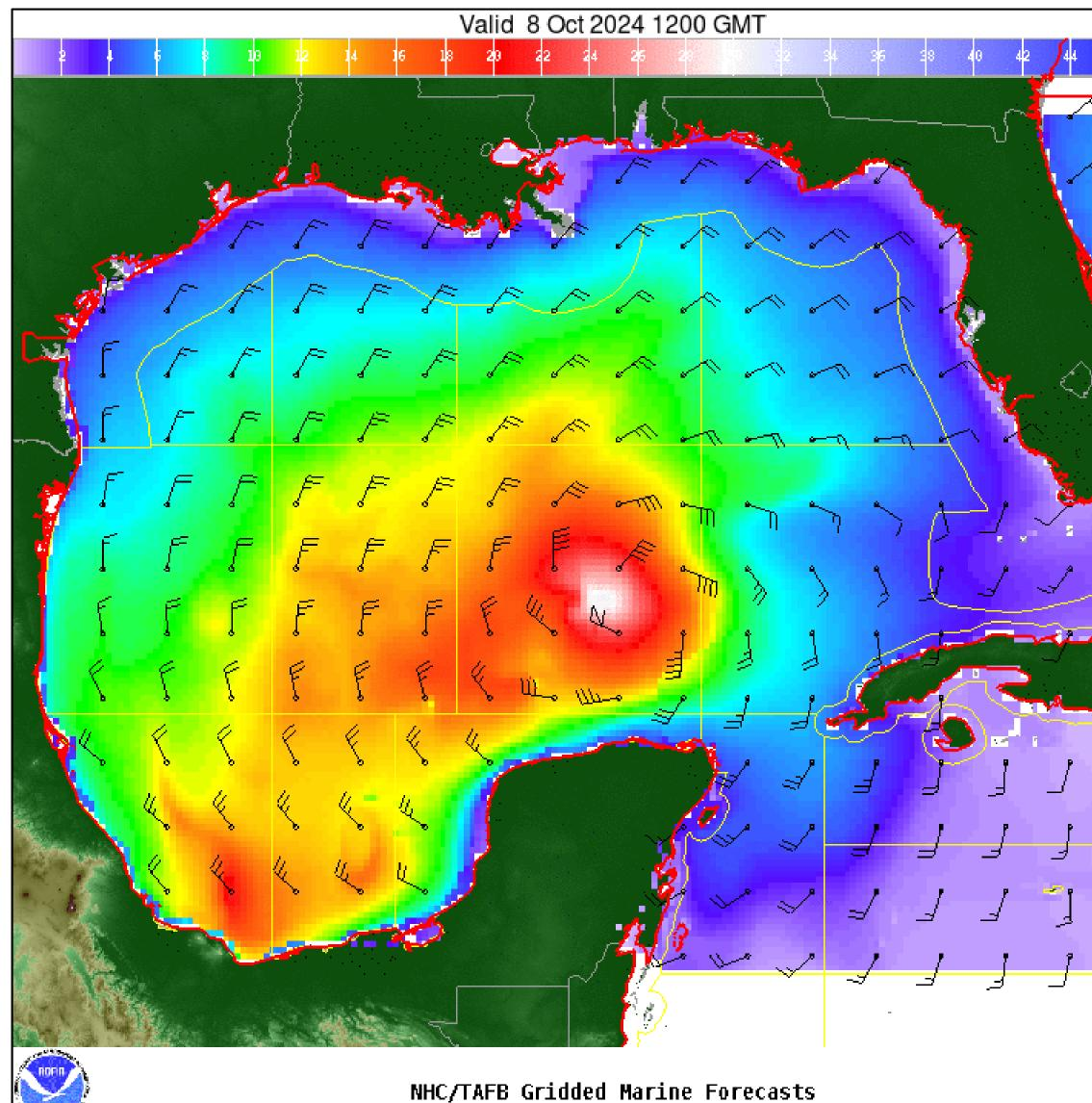
2	4	6	8	10	12	14	16	18
---	---	---	---	----	----	----	----	----





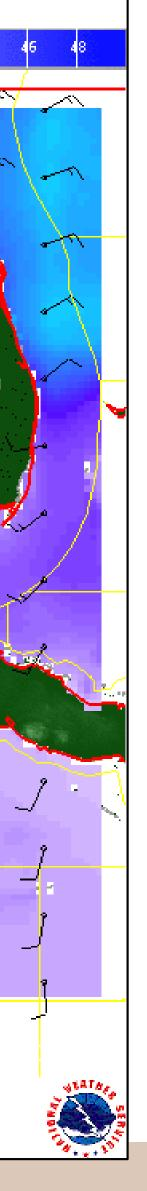


Hurricane Milton



10/6/2024 6:05 PM





48 Hour Forecast Tuesday morning, Oct 8, 2024

Peak Winds: 110 kt Peak Seas: 30 ft

Wave heights are in feet

2	4	6	8	10	12	14	16	18
---	---	---	---	----	----	----	----	----

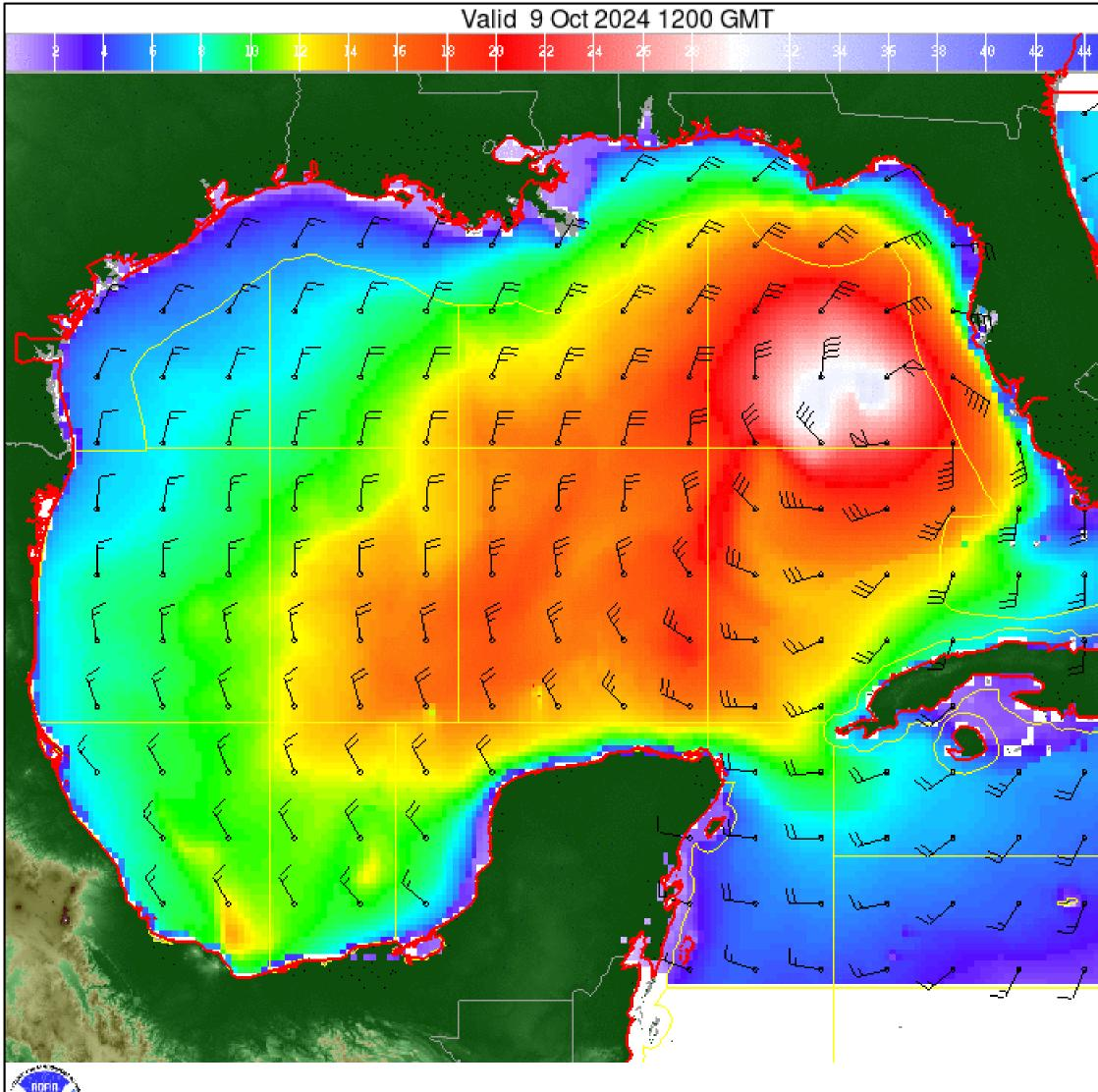






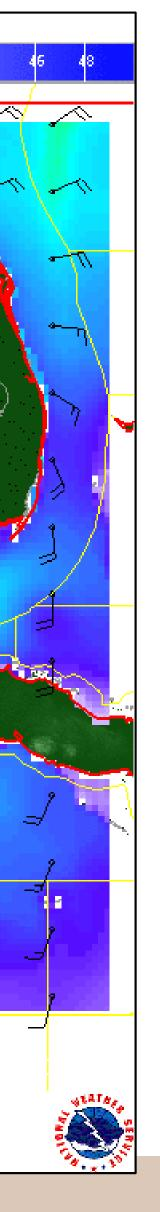
Hurricane Milton

10/6/2024 6:05 PM



NHC/TAFB Gridded Marine Forecasts





72 Hour Forecast

Wednesday morning, Oct 9, 2024

Peak Winds: 120 kt

Peak Seas: 41 ft

Wave heights are in feet

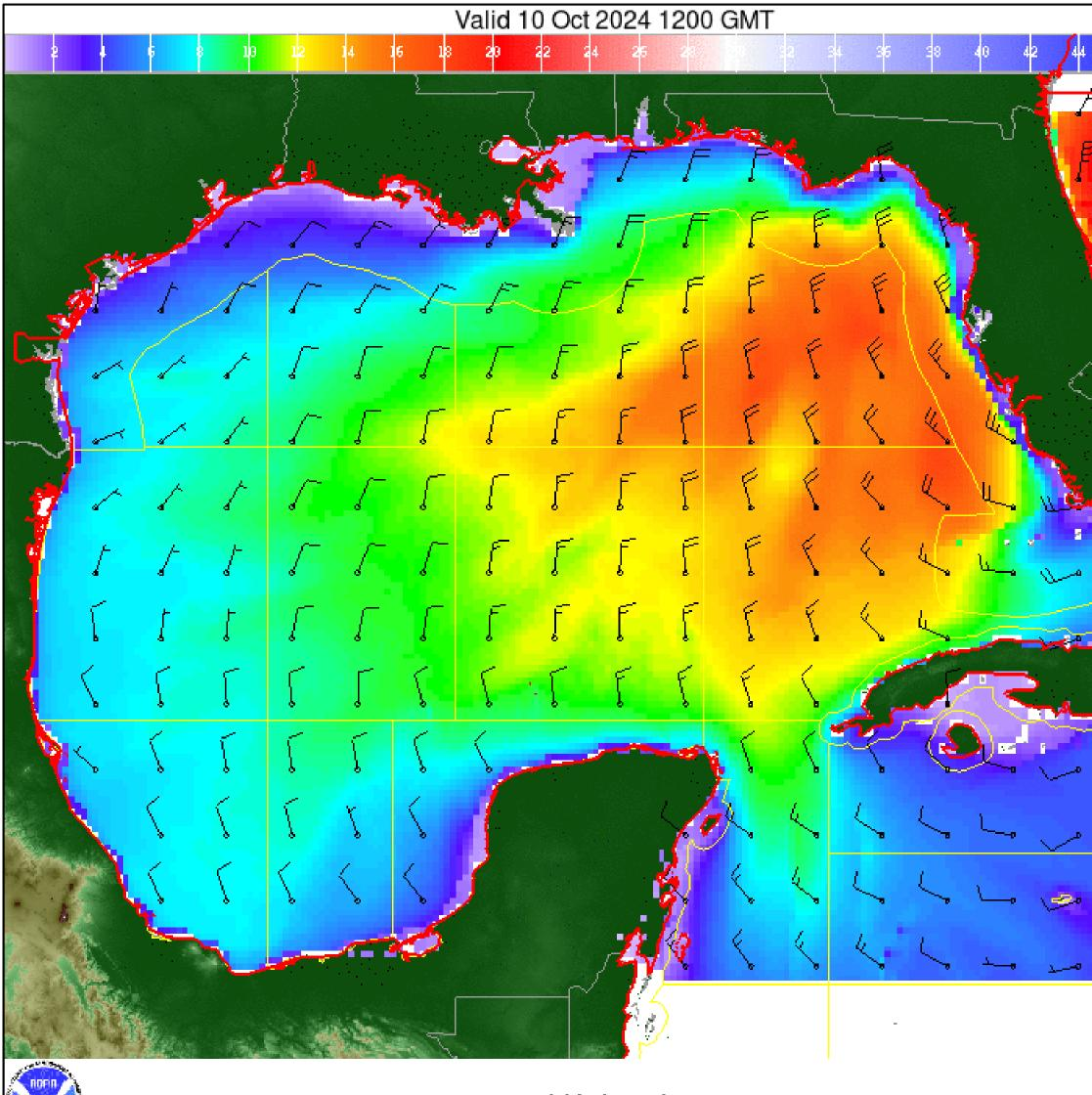
2 4 6 8 10 12 14 16	18
---------------------	----







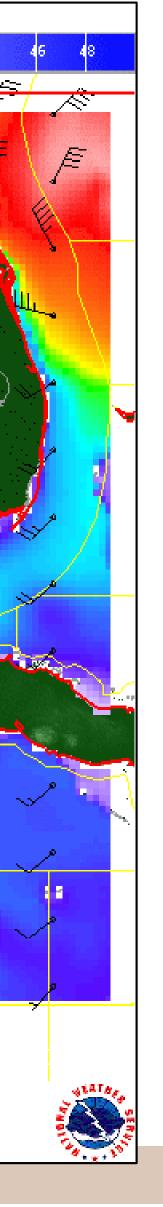
Hurricane Milton



10/6/2024 6:05 PM

NHC/TAFB Gridded Marine Forecasts





96 Hour Forecast Thursday morning, Oct 10, 2024 Peak Winds: 65 kt Peak Seas: 28 ft (Atlantic)

Wave heights are in feet

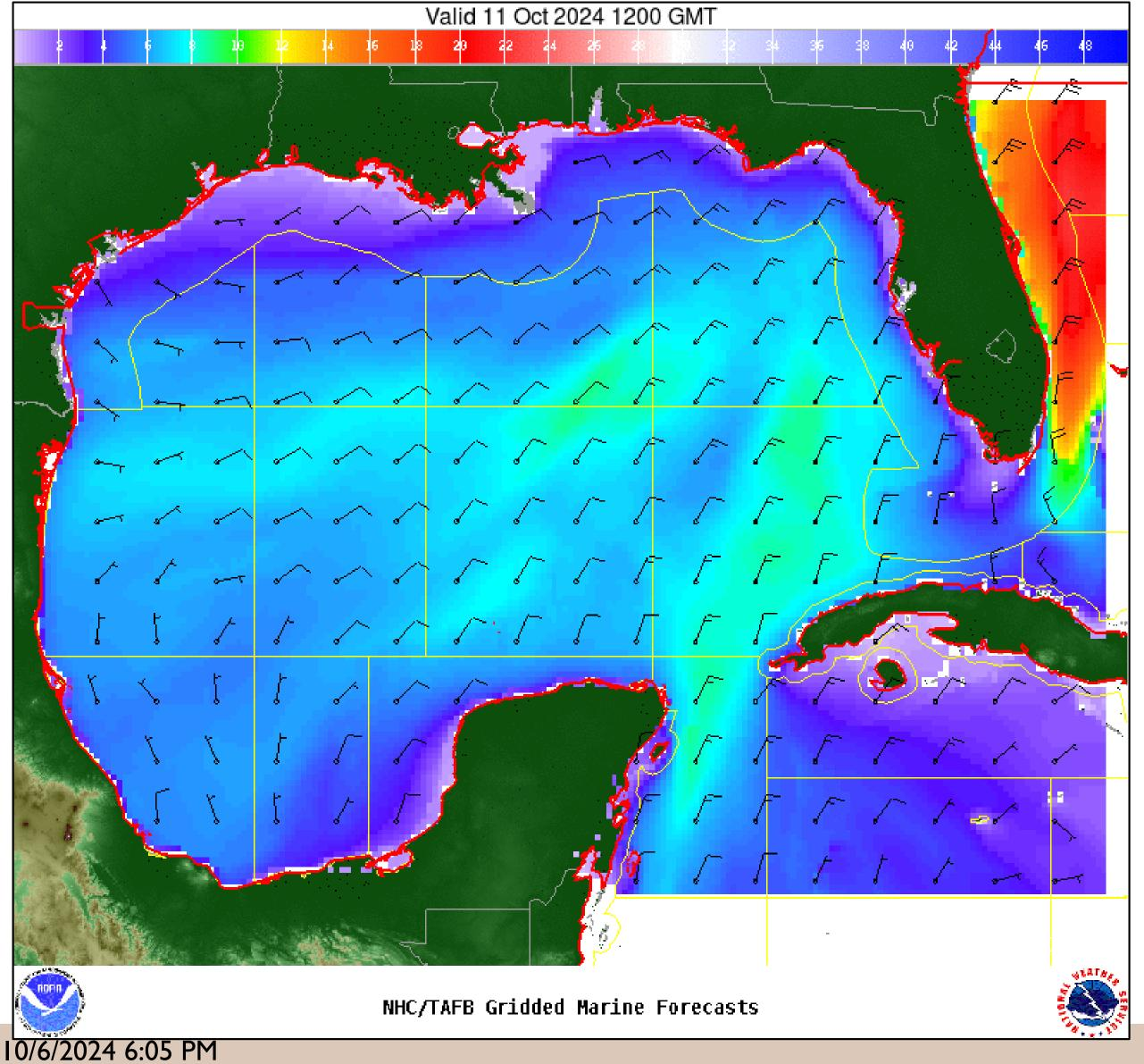
2 4 6 8 10 12 14 1	18
--------------------	----







Hurricane Milton





120 Hour Forecast Friday morning, Oct 11, 2024 Peak Winds: 55 kt Peak Seas: 26 ft

Wave heights are in feet

2	4	6	8	10	12	14	16	18
---	---	---	---	----	----	----	----	----



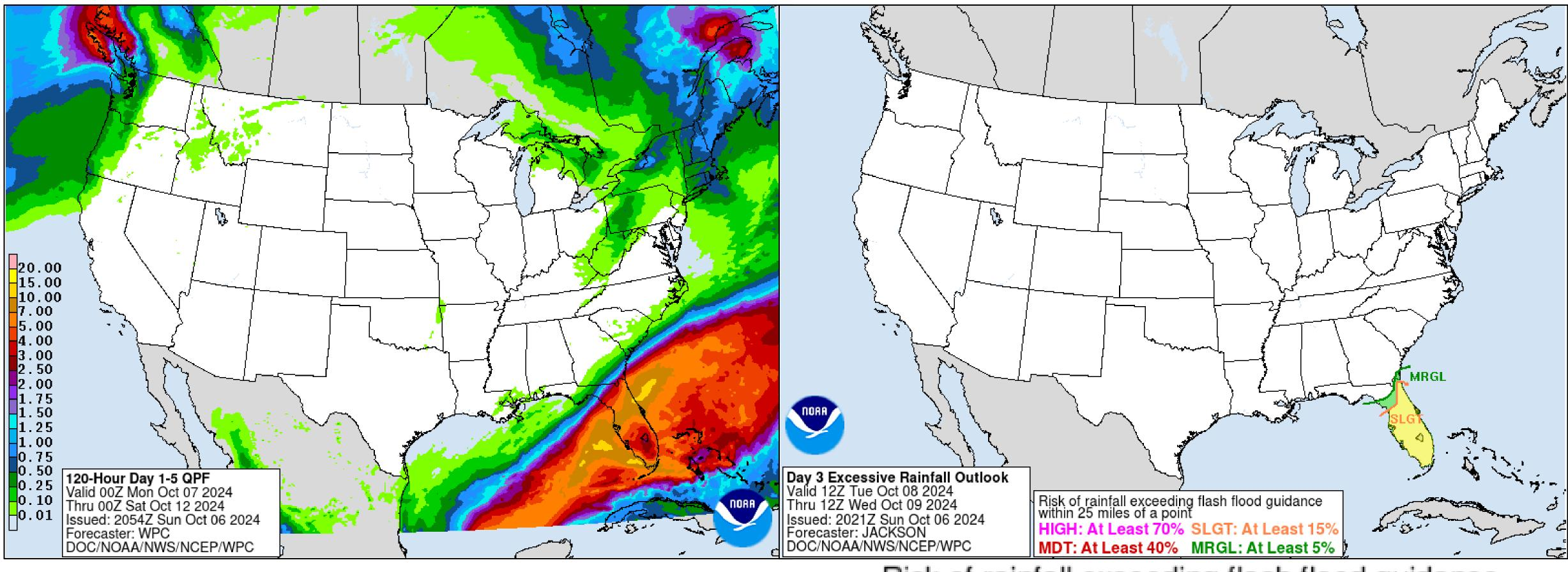




Expected Storm Total Rainfall and Chance of Rainfall Flooding

Hurricane Milton

Images from NWS Weather Prediction Center





Tropical Analysis and Forecast Branch NWS National Hurricane Center

Risk of rainfall exceeding flash flood guidance within 25 miles of a point

HIGH: > 50% SLGT: 10%-20% MDT: 20%-50% MRGL: 5%-10%

Refer to map legend for Valid Time

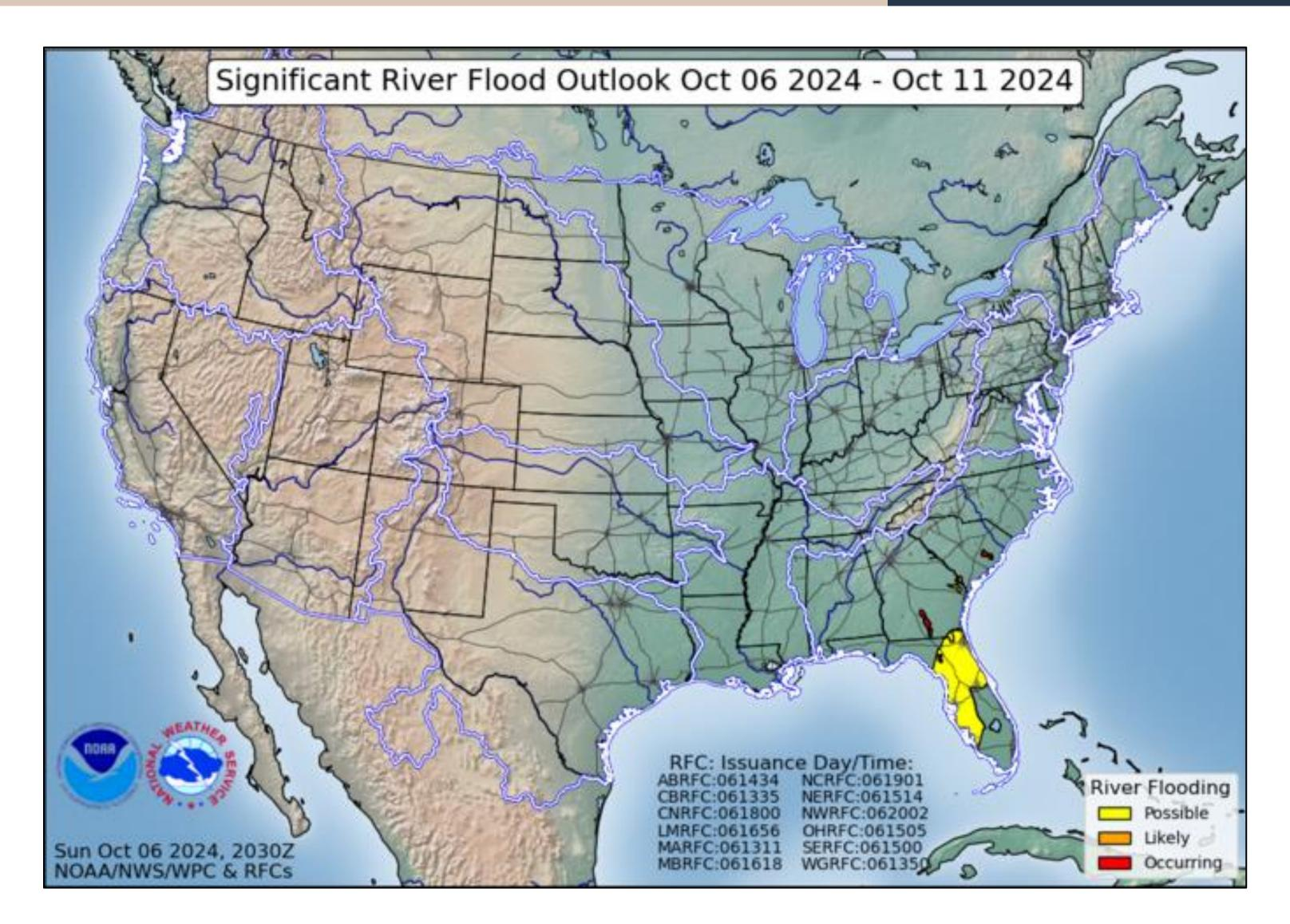
www.nhc.noaa.gov





Flood Outlook

Hurricane Milton



10/6/2024 6:05 PM



Tropical Analysis and Forecast Branch NWS National Hurricane Center



Key Messages

Hurricane Milton



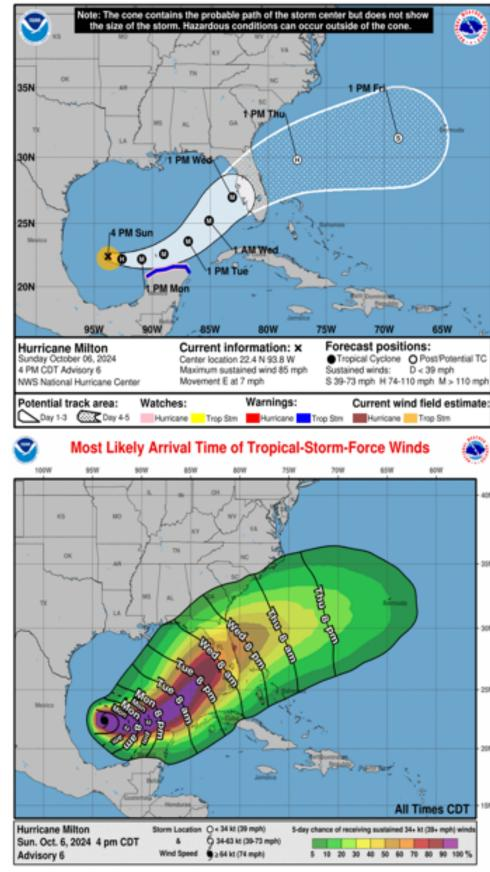
Key Messages for Hurricane Milton Advisory 6: 4:00 PM CDT Sun Oct 06, 2024

 Milton is forecast to be a major hurricane when it reaches the west coast of the Florida Peninsula midweek. Users are reminded to not focus on the details of the forecast as there remains significant uncertainty in the eventual track and intensity of Milton.

2. While it is too soon to specify the exact magnitude and location of the greatest impacts, there is an increasing risk of life- threatening storm surge and damaging winds for portions of the west coast of the Florida Peninsula beginning early Wednesday and Storm Surge and Hurricane Watches will likely be issued tonight or early Monday. Residents in the Florida Peninsula should follow any advice given by local officials and monitor updates to the forecast.

3. Areas of heavy rainfall will impact portions of Florida through Monday well ahead of Milton, with heavy rainfall more directly related to Milton expected on Tuesday through Wednesday night. This rainfall will bring the risk of considerable flash, urban, and areal flooding, along with the potential for moderate to major river flooding.

4. Tropical storm conditions are expected with hurricane conditions possible beginning Monday across portions of the northern Yucatan Peninsula of Mexico where a Tropical Storm Warning and Hurricane Watch are in effect.



For more information go to hurricanes.gov



Tropical Analysis and Forecast Branch NWS National Hurricane Center



- Marine Key Messages:
 - Seas to 41 ft in eastern Gulf by Wed
 - Rough seas off northeast Florida by Thu

www.nhc.noaa.gov







You can contact the Tropical Analysis and Forecast Branch at 305-229-4424

You can always find get the latest graphics and information for this storm at www.hurricanes.gov

NHC_TAFB

This briefing was prepared by: Eric Christensen eric.christensen@noaa.gov

TIME of NEXT NHC Advisory: 03 UTC: II PM EDT / 10 PM CDT

The Next Briefing Will Be: Monday9:00 AM EDT

