IMPACTS FOR D8 (through next 5 days)

Winds – **Extreme** 

**Storm Surge – Extreme** 

Rainfall/Flash Flooding – Extreme

**Tornadoes – Low** 

**Waves - Extreme** 

## HURRICANE IDA BRIEFING



5:00 PM CDT

Friday, August 27, 2021

Prepared by:

Amanda Reinhart

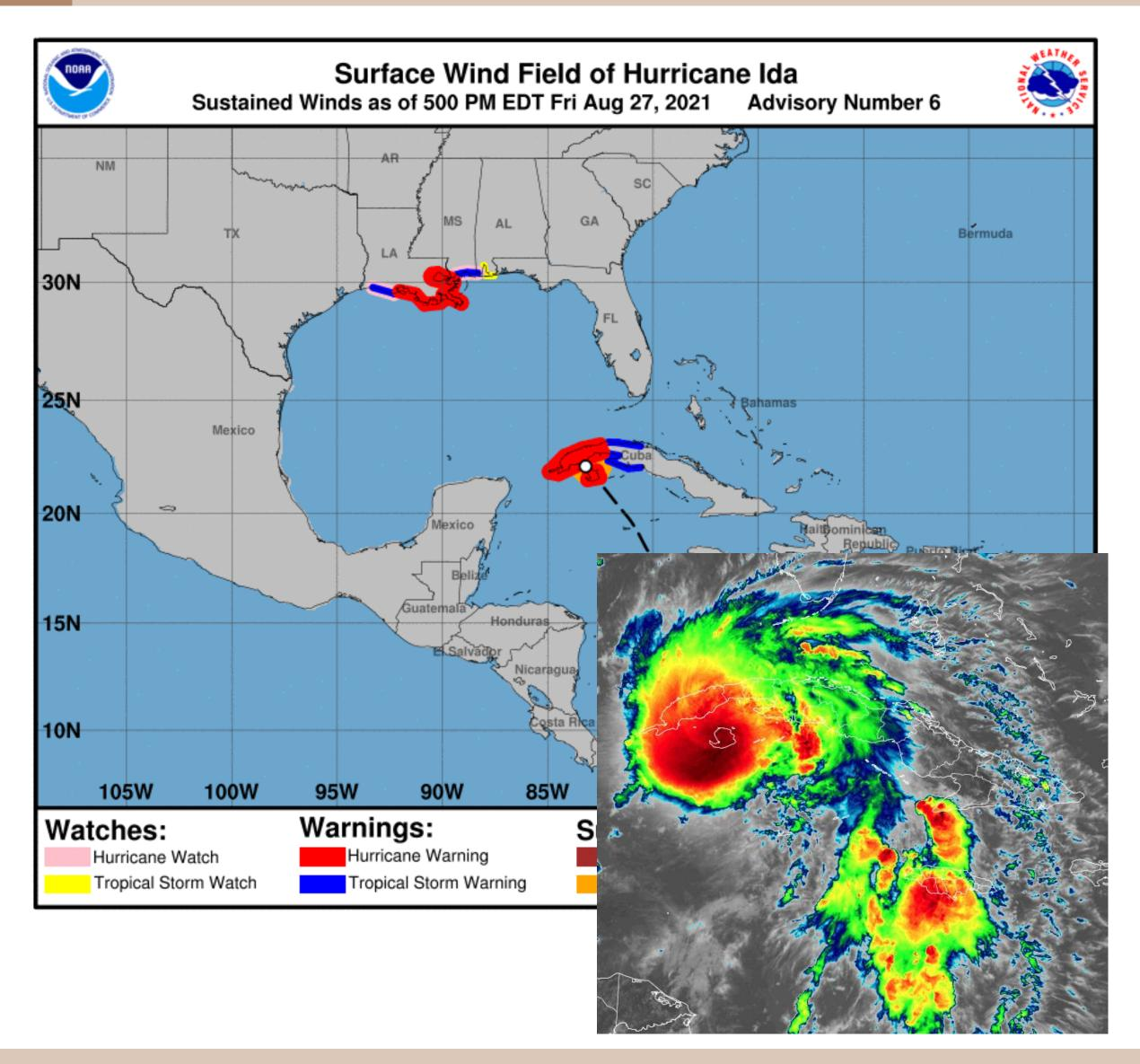
Tropical Analysis and Forecast Branch NWS National Hurricane Center



### Situation Overview

#### Hurricane Ida





## ...CENTER OF IDA APPROACHING WESTERN CUBA...

...STORM SURGE AND HURRICANE
WARNINGS ISSUED FOR PORTIONS OF
THE NORTHERN GULF COAST...

SUMMARY OF 400 PM CDT INFORMATION

LOCATION...22.IN 83.2W
ABOUT 40 NM NW OF THE ISLE OF YOUTH
ABOUT 80 NM SW OF HAVANA CUBA
MAXIMUM SUSTAINED WINDS...70 KT
PRESENT MOVEMENT...NW AT 15 KT

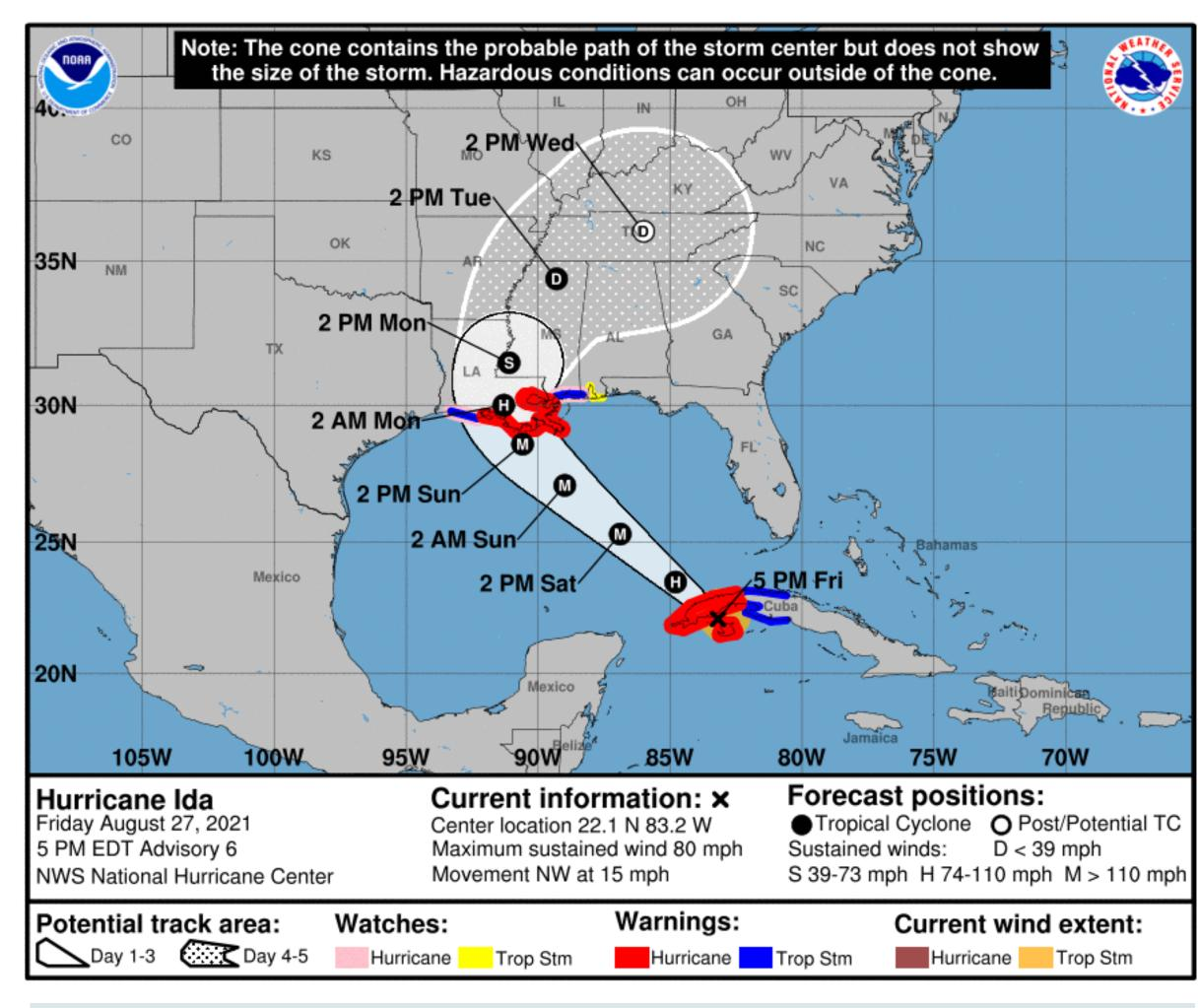
Peak Seas: 20 ft

12 FT SEAS... ONE 120SE 45SW 0NW

### Forecast Information

#### Hurricane Ida





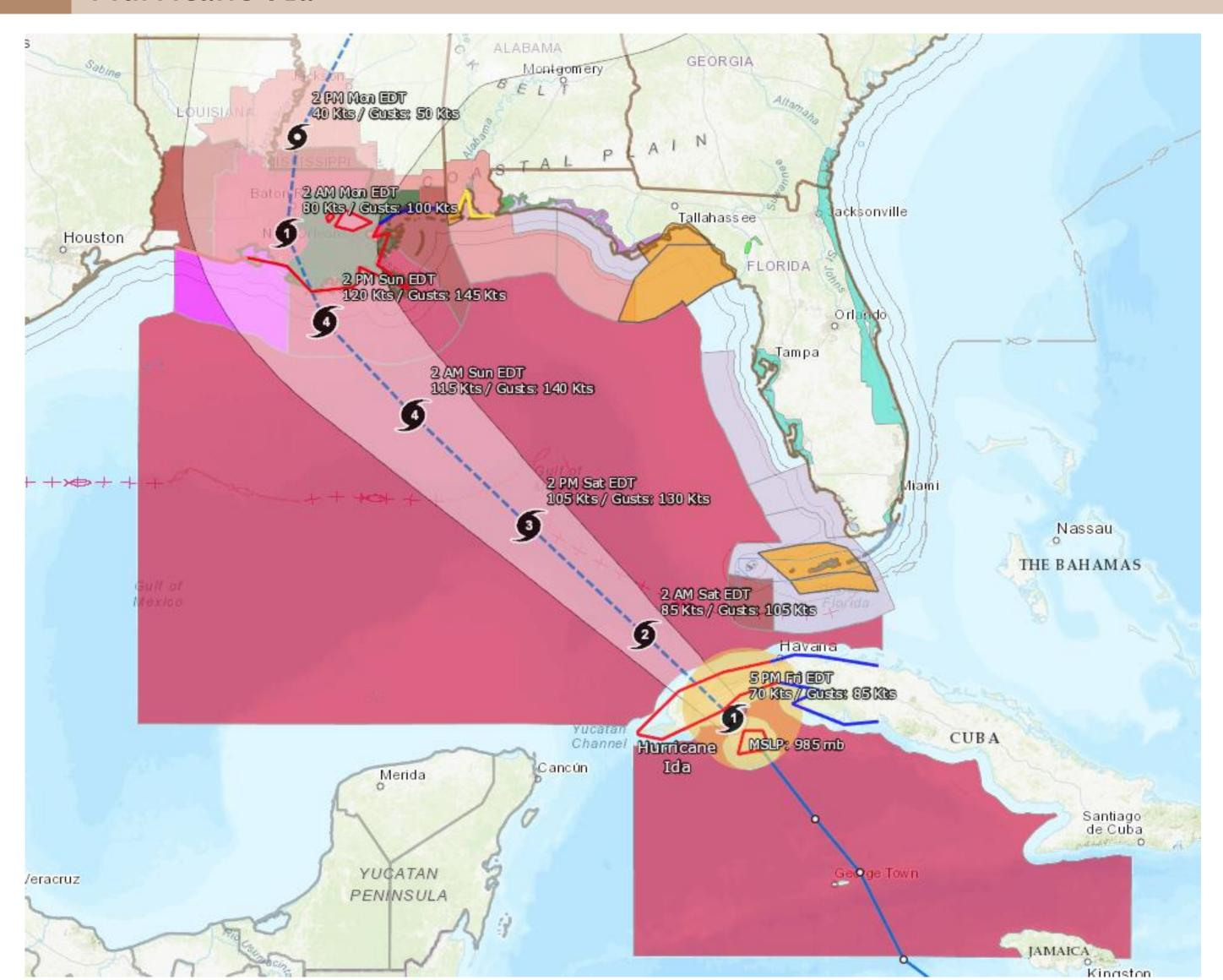
**NOTE:** Do not focus on the exact track. Impacts can occur well outside the area enclosed by the cone.

- The system will continue moving towards the westnorthwest during the next few days
- The system is expected to stay a hurricane as it moves into the Gulf of Mexico and strengthen into a major hurricane by Saturday
- Landfall expected as a major (Category 4) hurricane likely on Sunday into Sunday night along the Louisiana coast
- Current center forecast positions through the next 5 days (if applicable) illustrated by dots
- White swath of potential track error added to each side of the forecast track through day 3
- Hatched swatch of potential track error added to each side of the forecast track days 4-5

\*\* Swaths are calculated using average track errors and actual track may be well inside, or possibly outside the potential track areas indicated.

### Tropical Analysis and Forecast Branch NWS National Hurricane Center

#### Hurricane Ida





Copy/paste image from https://nowcoast.noaa.gov/

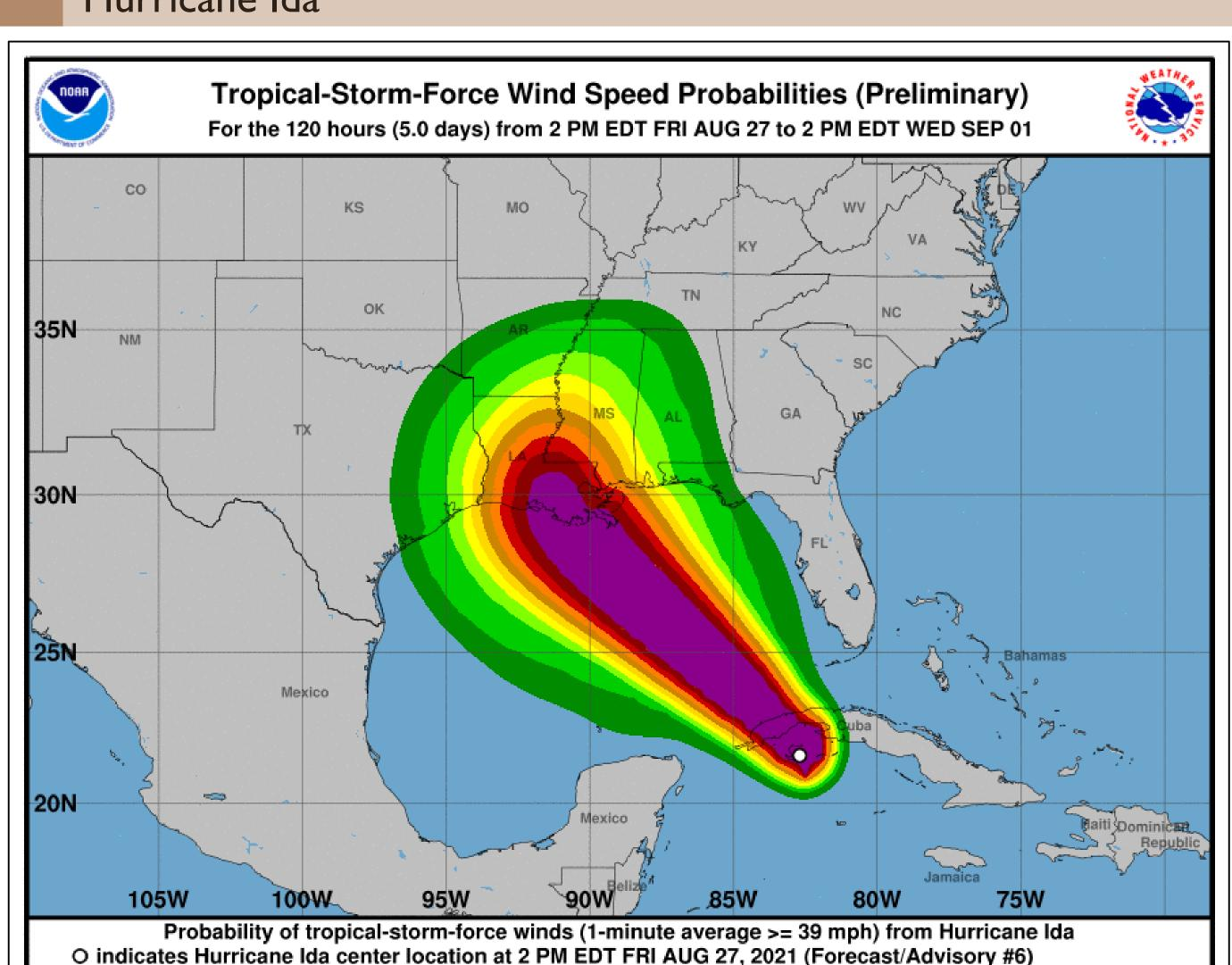
### T.S. Wind Speed Probabilities

#### Hurricane Ida

10

20

30



50

40

60



Tropical Analysis and Forecast Branch NWS National Hurricane Center

- Pensacola 25%
- Mobile 45%
- Gulfport 60%
- Stennis 75%
- Buras 85%
- New Orleans 90%
- Morgan City 95%
- Lafayette 85%
- New Iberia 85%
- Lake Charles 55%
- Cameron 60%
- Port Arthur 40%
- Galveston 25%
- High Island 30%
- Probabilities of sustained tropical storm force winds (34 kt to 63 kt) over the next 5 days, based off this cyclone's wind radii and track.
- Clear or dark green are the lowest chances of 0-30%.
- Yellow to orange is 31-70%
- Red through purple are the highest probabilities of 71%-100%
- See the color bar below the image for more details.

8/27/2021 5:34 PM www.nhc.noaa.gov

80

90

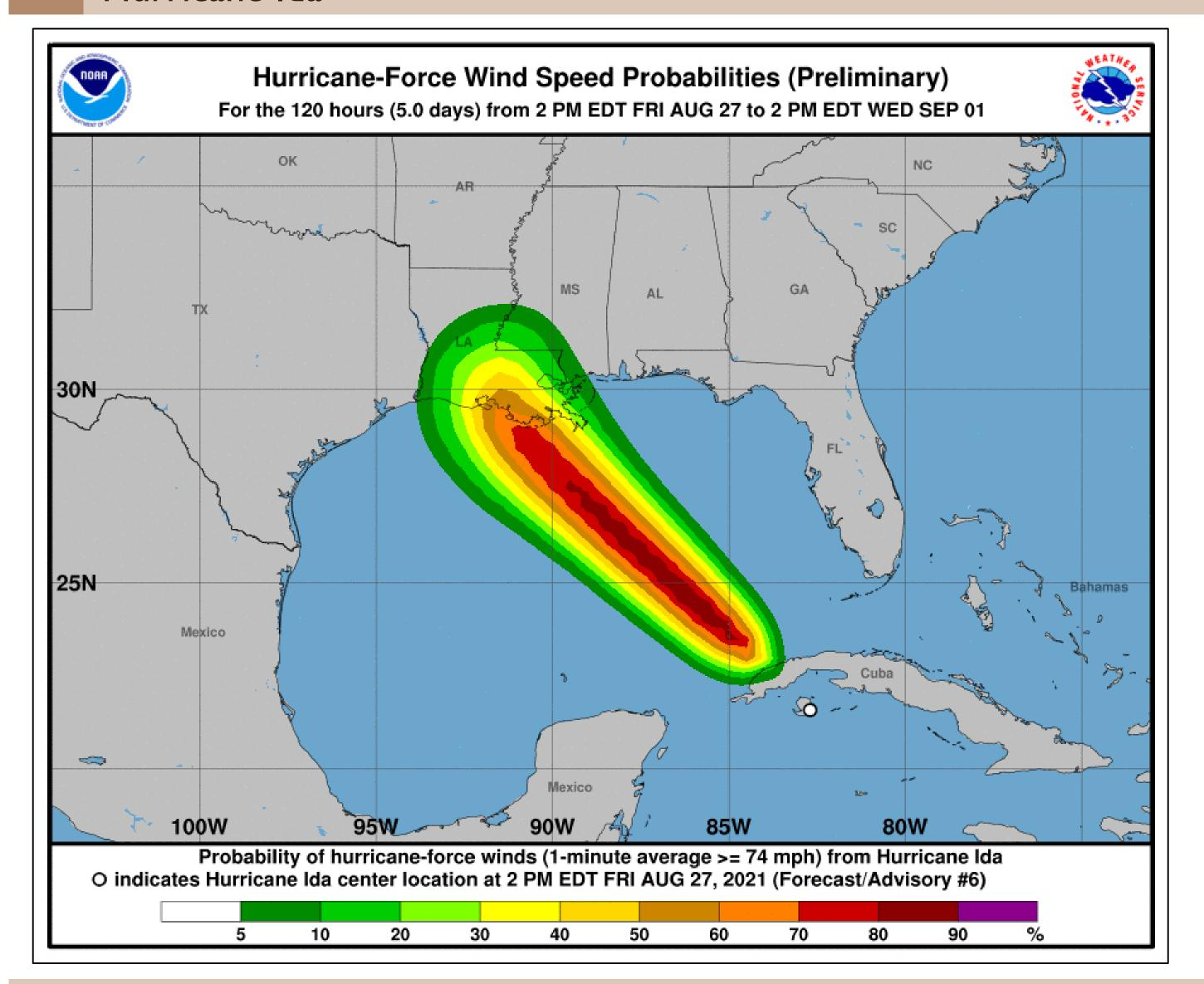
70

### Hurricane Wind Speed Probabilities

## SER IV

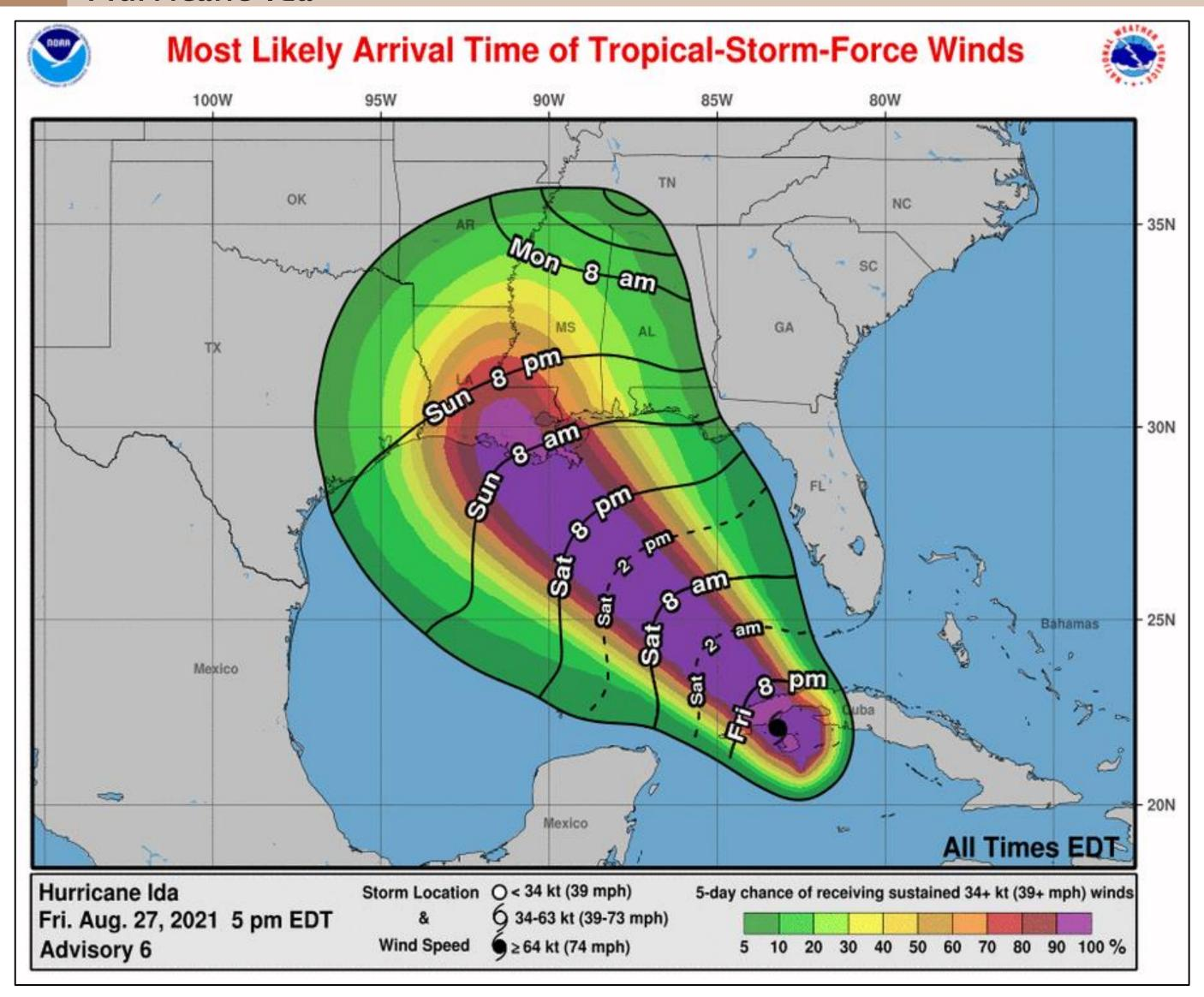
### Tropical Analysis and Forecast Branch NWS National Hurricane Center

#### Hurricane Ida



- Stennis 15%
- Gulfport 10%
- Buras 30%
- New Orleans 35%
- Morgan City 50%
- Lafayette 30%
- New Iberia 35%
- Lake Charles 15%
- Cameron 15%
- Probabilities of sustained hurricane force winds (64 kt +) over the next 5 days, based off this cyclone's wind radii and track.
- Clear or dark green are the lowest chances of 0-30%.
- Yellow to orange is 31-70%
- Red through purple are the highest probabilities of 71%-100%
- See the color bar below the image for more details.

#### Hurricane Ida

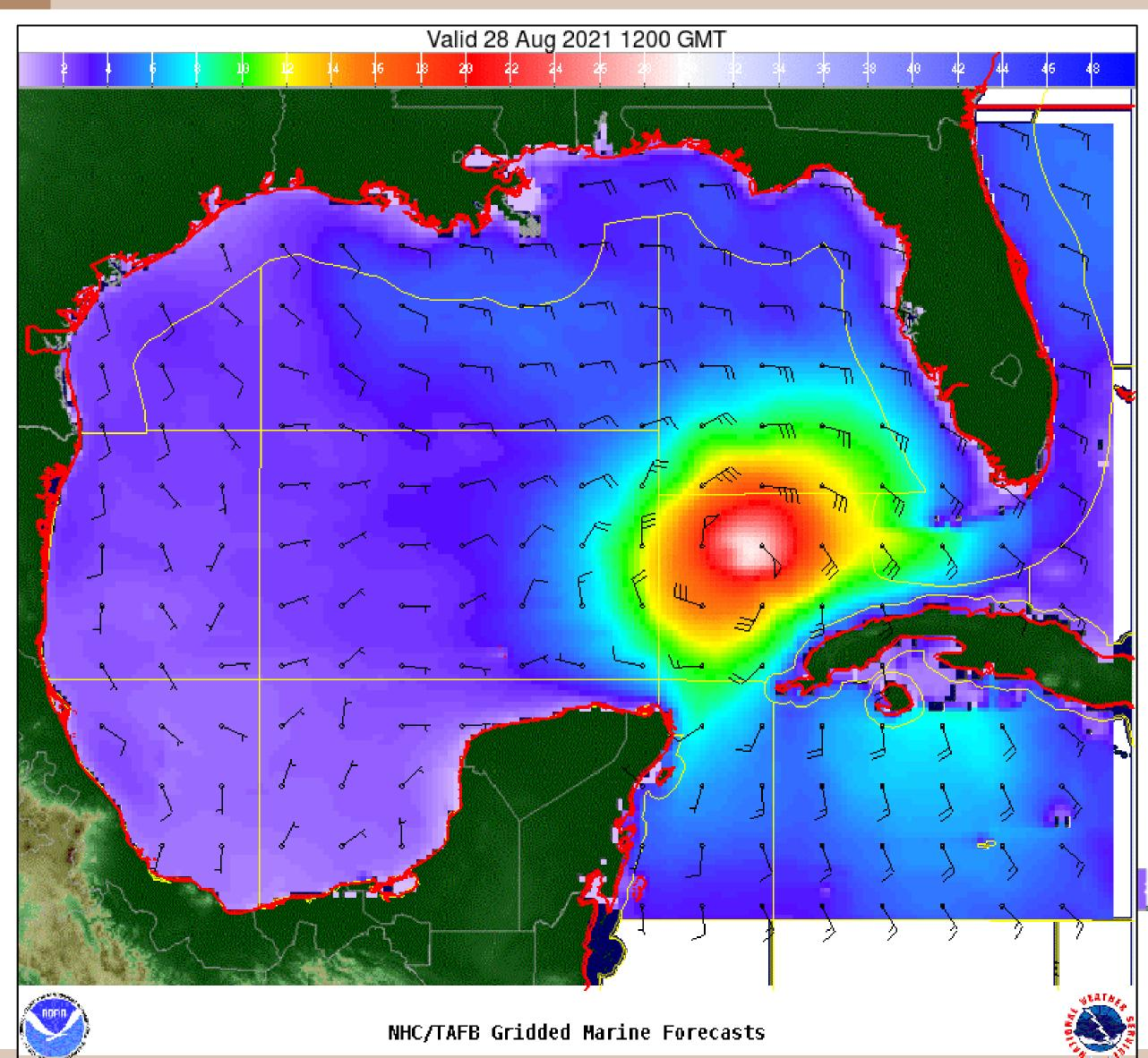


- NW Florida, Alabama Sunday morning
- Southeast and South-Central Louisiana Sunday morning
- SW Louisiana, Upper Texas Sunday evening
- The most likely time of arrival of Tropical Storm Force Winds (34kt to 63 kt) for this cyclone based off the current track and wind radii.
- Clear or dark green are the lowest chances of 0-30%.
- Yellow to orange is 31-70%
- Red through purple are the highest probabilities of 71%-100%
- See the color bar below the image for more details.

### Wind And Waves

### Hurricane Ida





24 Hour Forecast

7 AM CDT Saturday, August 28<sup>th</sup>

Peak Winds: 95 kt

Peak Seas: 30 ft

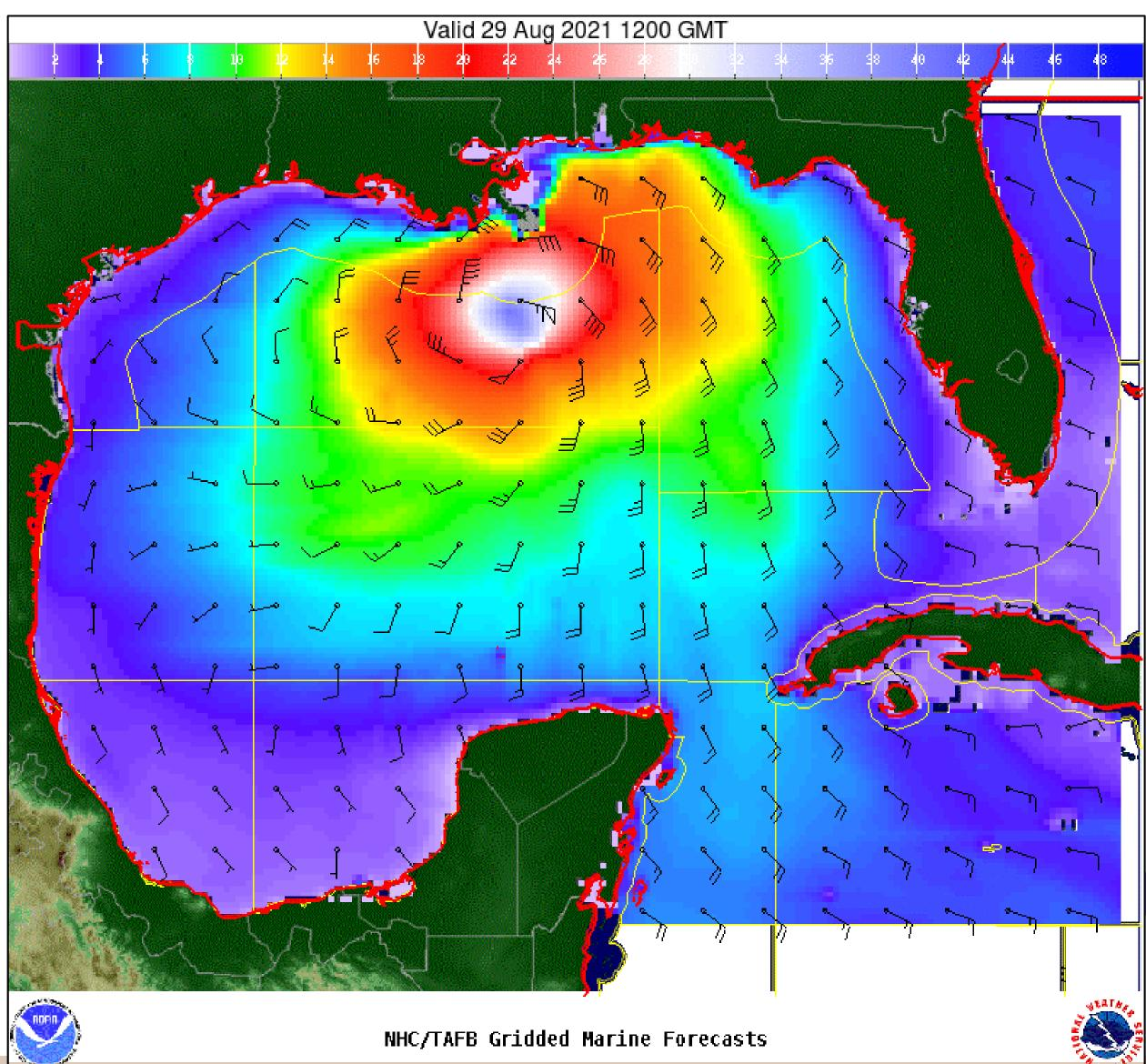




### Wind And Waves

#### Hurricane Ida





48 Hour Forecast

7 AM CDT, Sunday August 29th

Peak Winds: 120 kt

Peak Seas: 40 ft



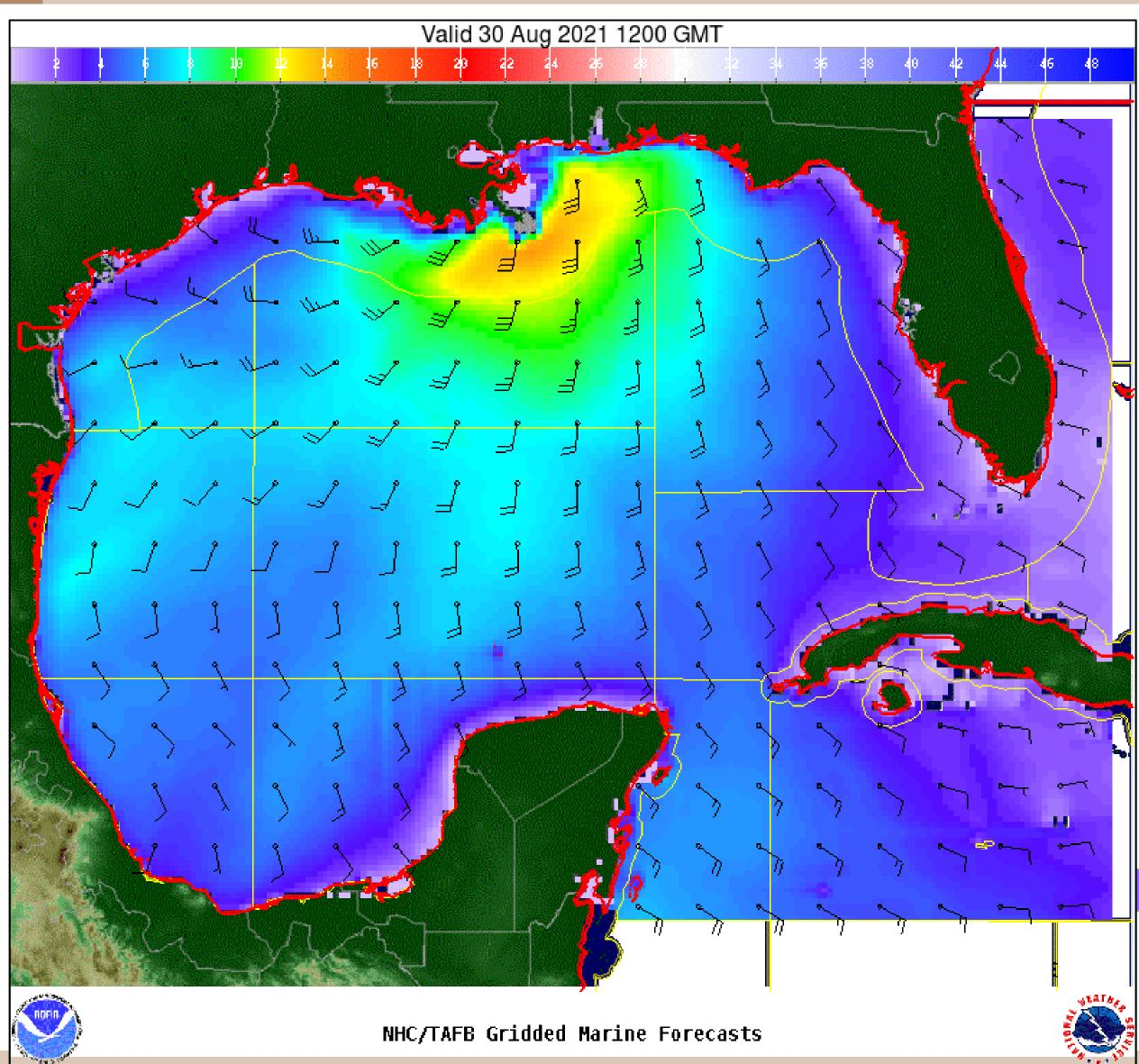


### Wind And Waves

## A MONTH OF THE SERVICE OF THE SERVIC

### Tropical Analysis and Forecast Branch NWS National Hurricane Center

#### Hurricane Ida



72 Hour Forecast

7 AM CDT, Monday, August 30<sup>th</sup>

Peak Winds: 30 kt

Peak Seas: 15 ft

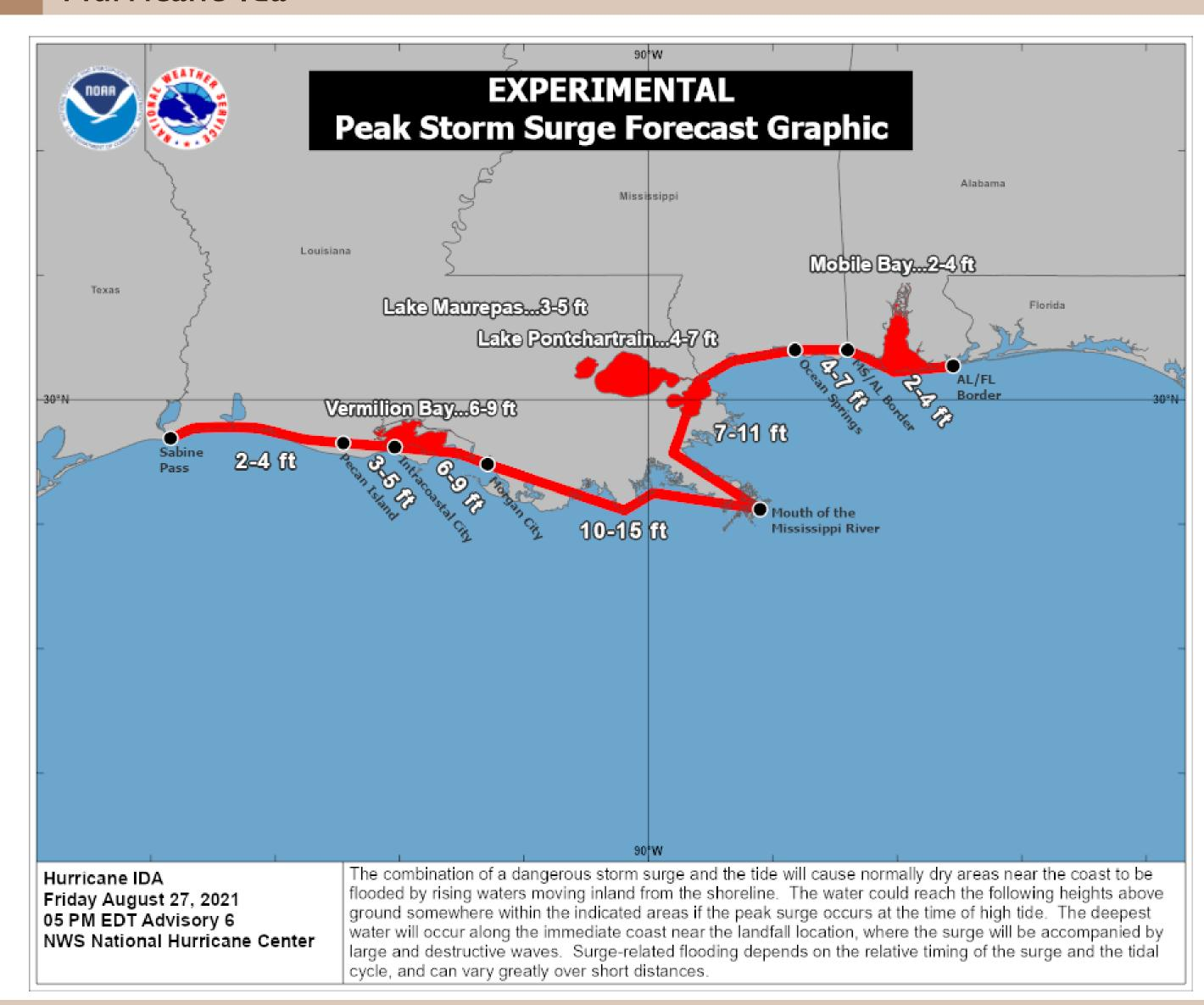
Wave heights are in feet



8/2<del>7</del>/2021 5:34 PM www.nhc.noaa.gov

# Tropical Analysis and Forecast Branch NWS National Hurricane Center

#### Hurricane Ida



 Potential storm surge is represented in feet above the ground at any given point.

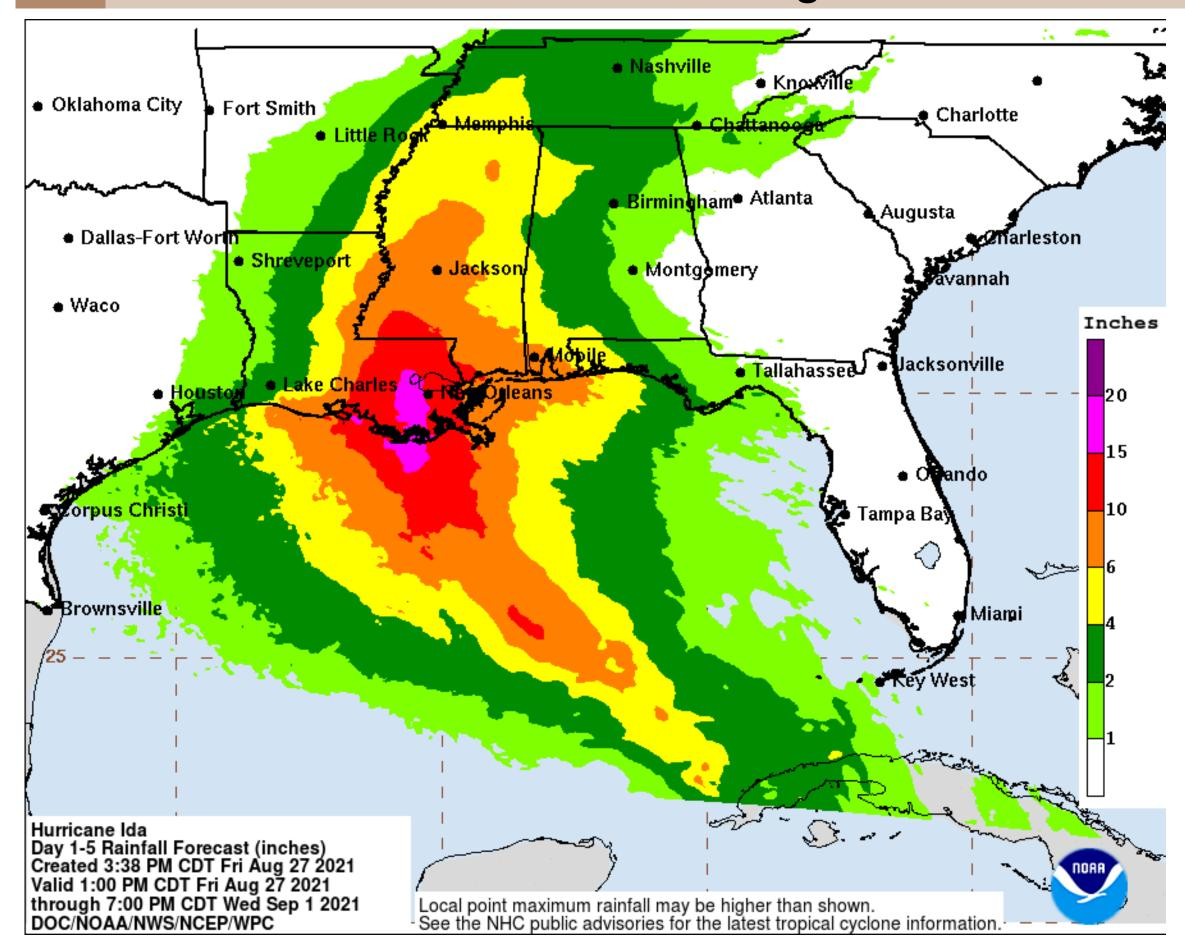
### Expected Storm Total Rainfall and Chance of Rainfall Flooding

WEATHER SERVICE

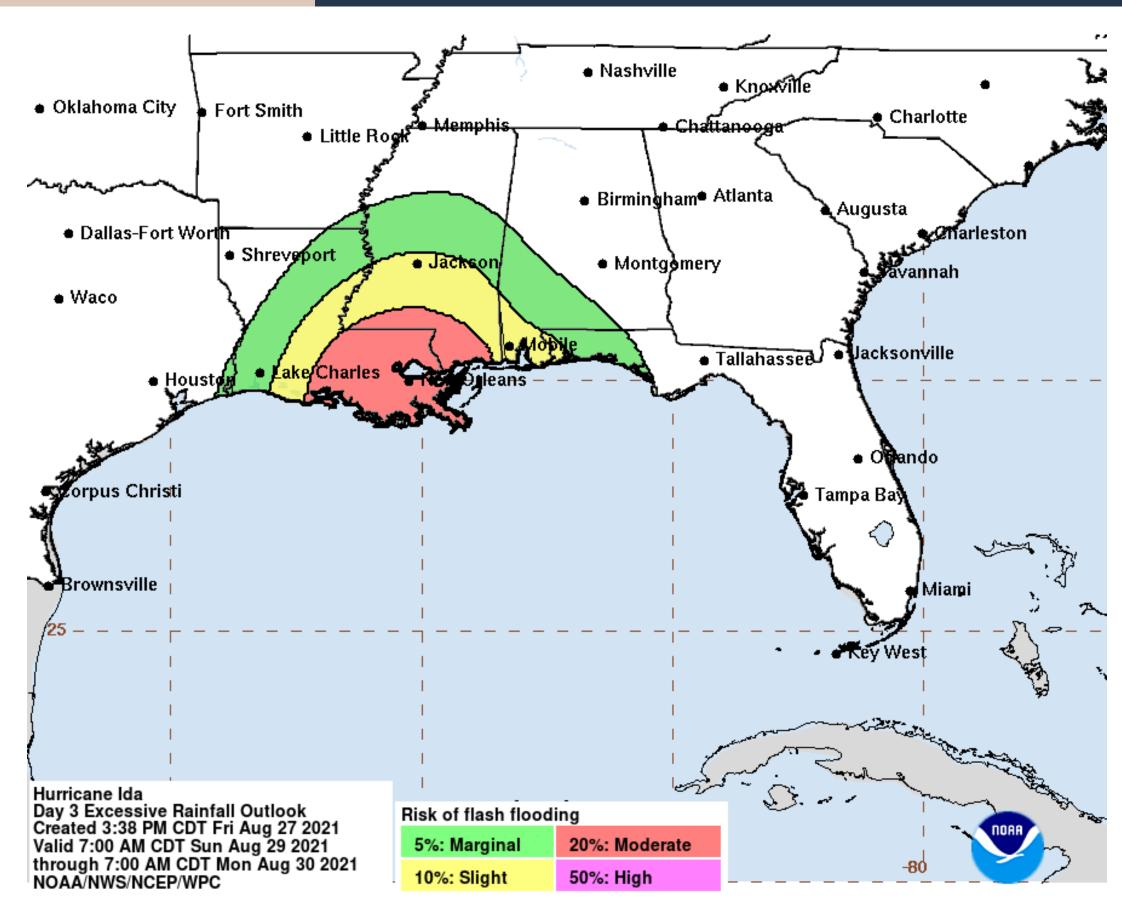
### Tropical Analysis and Forecast Branch NWS National Hurricane Center

Hurricane Ida

#### Images from NWS Weather Predication Center



Total rainfall in inches through Friday



Risk of rainfall exceeding flash flood guidance within 25 miles of a point

HIGH: > 50% SLGT: 10%-20%

MDT: 20%-50% MRGL: 5%-10%

Refer to map legend for Valid Time

#### Hurricane Ida



Tropical Analysis and Forecast Branch NWS National Hurricane Center



### **Key Messages for Hurricane Ida** Advisory 6: 5:00 PM EDT Fri Aug 27, 2021

- 1. Life-threatening storm surge and hurricane conditions are expected to continue through tonight in portions of western Cuba, including the Isle of Youth, where a Hurricane Warning is in effect. Life-threatening heavy rains, flash flooding and mudslides are expected across Jamaica, the Cayman Islands, and western Cuba, including the Isle of Youth.
- 2. There is a danger of life-threatening storm surge inundation Sunday along the coasts of Louisiana and Mississippi within the Storm Surge Warning area. Extremely life-threatening inundation of 10 to 15 feet above ground level is possible within the area from Morgan City, Louisiana, to the Mouth of the Mississippi River. Interests throughout the warning area should follow any advice given by local officials.
- 3. Ida is expected to be an extremely dangerous major hurricane when it reaches the coast of Louisiana. Hurricane-force winds are expected Sunday in portions of the Hurricane Warning area along the Louisiana coast, including metropolitan New Orleans, with potentially catastrophic wind damage possible where the core of Ida moves onshore. Actions to protect life and property should be rushed to completion in the warning area.
- 4. Ida is likely to produce heavy rainfall later Sunday into Monday across the central Gulf Coast from southeast Louisiana to coastal Mississippi and Alabama, resulting in considerable flash, urban, small stream, and riverine flooding impacts. As Ida moves inland, flooding impacts are possible across portions of the Lower Mississippi and Tennessee Valleys.





For more information go to hurricanes.gov

### Marine Key Messages:

- Seas will quickly build to over 20 ft later this evening as Hurricane Ida emerges off the northwest Cuban coast
- Seas will be over 35 ft on Saturday afternoon through Sunday, peaking near 40 ft Sunday morning

IMPACTS FOR D8 (through next 5 days)

Winds – Extreme

**Storm Surge – Extreme** 

Rainfall/Flash Flooding – Extreme

**Tornadoes – Low** 

Waves - Extreme



## HURRICANE IDA BRIEFING

You can contact the Tropical Analysis and Forecast Branch at 305-229-4424

The Next Briefing Will Be: Saturday, 8:30 AM CDT

You can always find get the latest graphics and information for this storm at www.hurricanes.gov