IMPACTS FOR D8 (through next 5 days)

Winds – High

Storm Surge - High

Rainfall/Flash Flooding - High

Tornadoes – Low

Waves - High

INVEST 99L BRIEFING



9:00 AM CDT

Thursday, August 26, 2021

Prepared by:

Chris Landsea

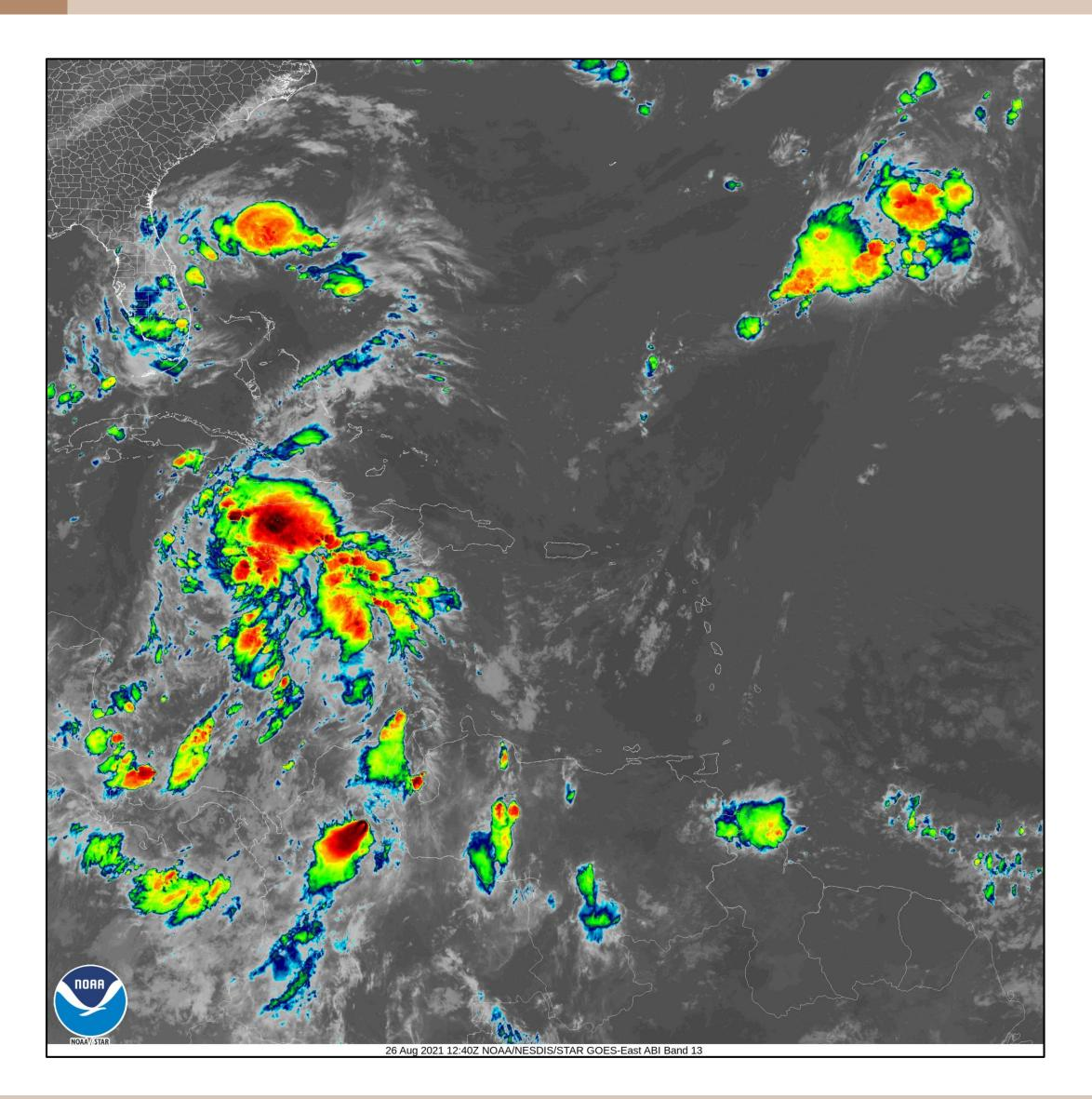
Tropical Analysis and Forecast Branch NWS National Hurricane Center



Current Satellite View

Invest 99L





...Disturbance expected to develop into a tropical depression or storm later today...

Summary of 700 CDT Information

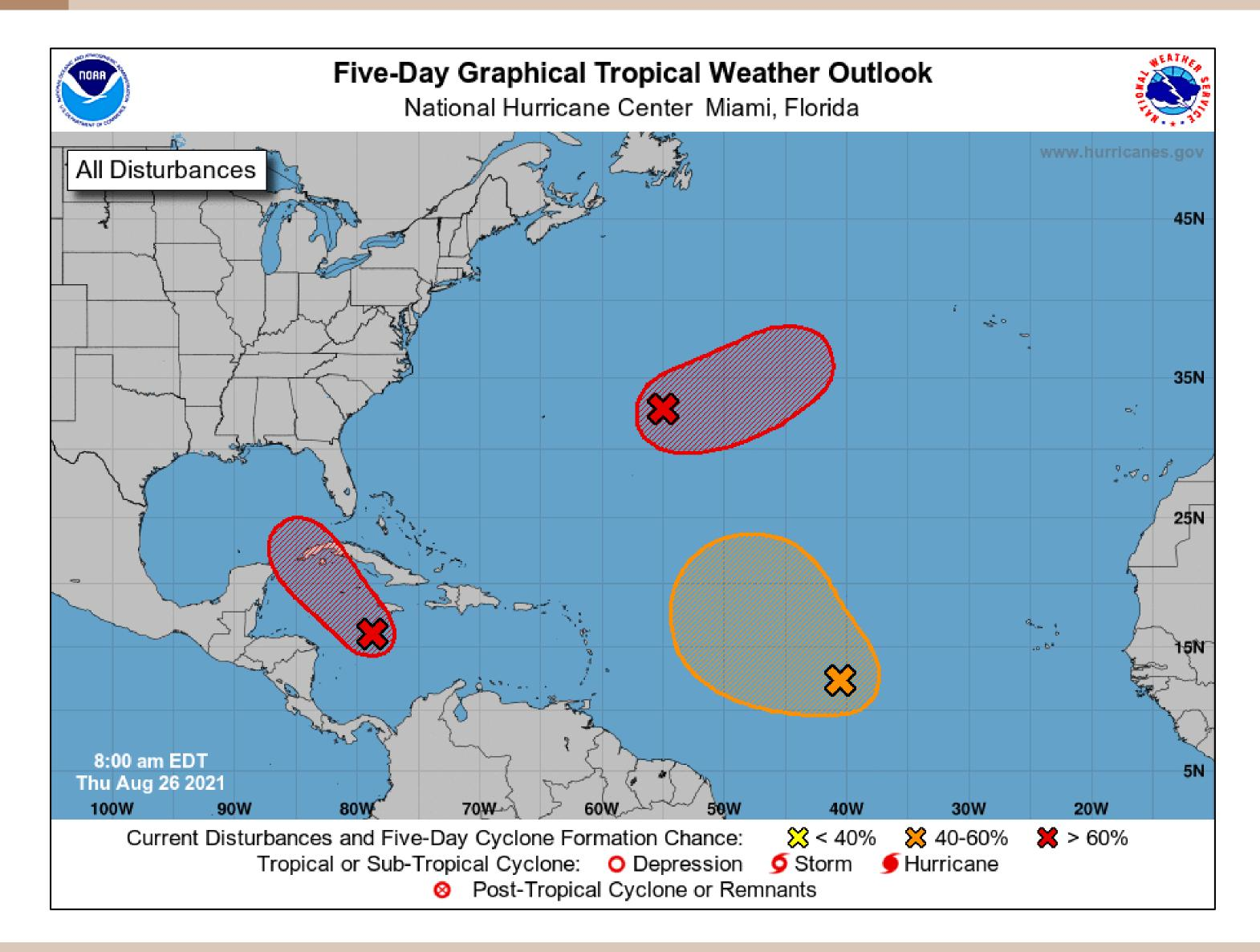
Location... 16.5N 79.0W 135 NM south-southwest of Jamaica Maximum Sustained Winds... 30 kt Present Movement...NW at 14 kt Peak Seas 10 ft

Tropical Weather Outlook

Invest 99L



Tropical Analysis and Forecast Branch NWS National Hurricane Center



- Showers and thunderstorms continue to show signs of organization in association with a broad area of low pressure located over the west-central Caribbean Sea about 150 miles south-southwest of Jamaica.
- Environmental conditions remain conducive for additional development, and a tropical depression or tropical storm is expected to form later today or tonight.
- The system is expected to enter into the Gulf of Mexico Friday night and continue moving northwestward toward the central or northwestern U.S. Gulf coast, potentially bringing dangerous impacts from storm surge, wind, and heavy rainfall to portions of the coasts of Texas, Louisiana, Mississippi, Alabama, and the Florida Panhandle by Sunday and Monday.
- However, uncertainty in the system's exact track and intensity remains large since the low is just beginning to form.
- * Formation chance through 48 hours...high...90 percent.

Wind Speed Probabilities and Time of Arrival

Tropical Analysis and Forecast Branch
NWS National Hurricane Center

Invest 99L

TROPICAL STORMWINDS HUR

- Pensacola 20%
- Mobile 30%
- Gulfport 40%
- Stennis 50%
- Buras 60%
- New Orleans 60%
- Morgan City 70%
- Lafayette 65%
- New Iberia 65%
- Lake Charles 55%
- Cameron 60%
- Port Arthur 45%
- Galveston 35%
- Houston 25%
- Freeport 20%
- High Island 35%

HURRICANE WINDS

- Buras 10%
- New Orleans 10%
- Morgan City 15%
- Lafayette 15%
- New Iberia 15%
- Lake Charles 15%
- Cameron 15%

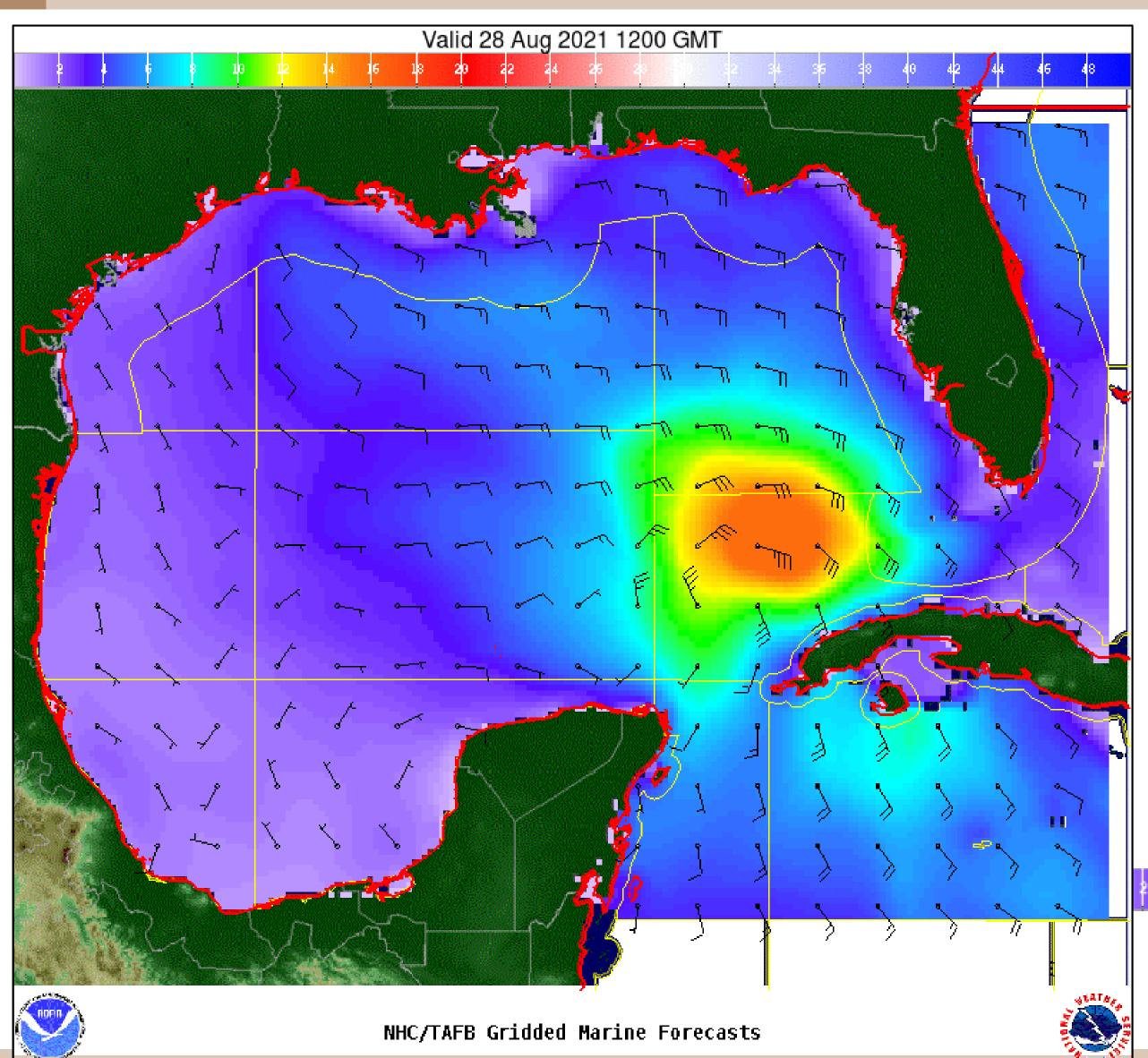
Time of Arrival

- NW Florida, Alabama, Mississippi, SE Louisiana – Sat Morning
- South Central Louisiana Sat Noon
- SW Louisiana, Upper Texas Sat Night

Wind And Waves

Invest 99L





48 Hour Forecast

Saturday, 7am CDT, August 28th

Peak Winds: 45 kt

Peak Seas: 16 ft

Values of Winds and Waves likely to go up substantially once advisories commence.

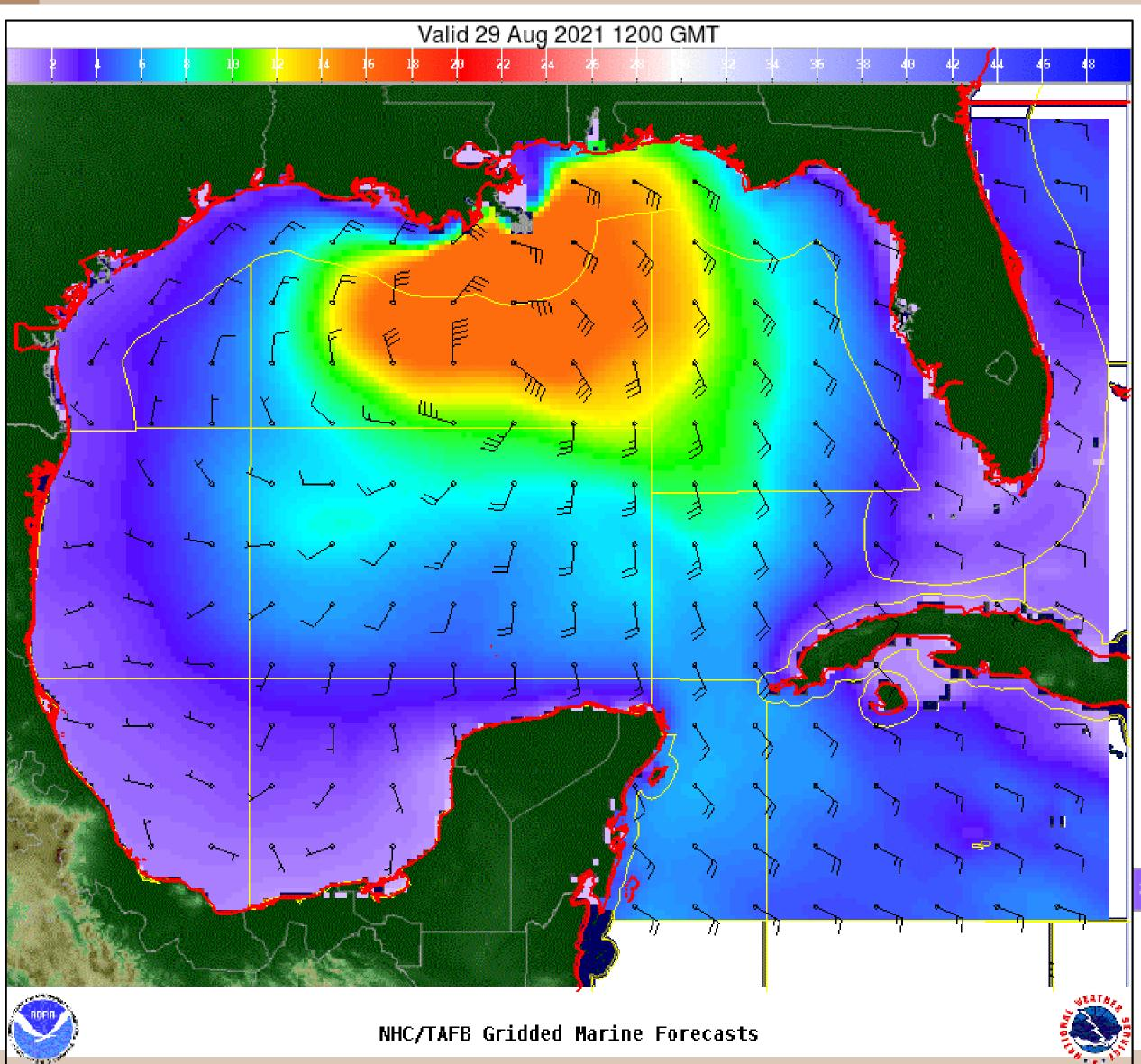
Wave heights are in feet



Wind And Waves

Invest 99L





72 Hour Forecast


Sunday, 7am CDT, August 29th

Peak Winds: 45 kt

Peak Seas: 16 ft

Values of Winds and Waves likely to go up substantially once advisories commence.

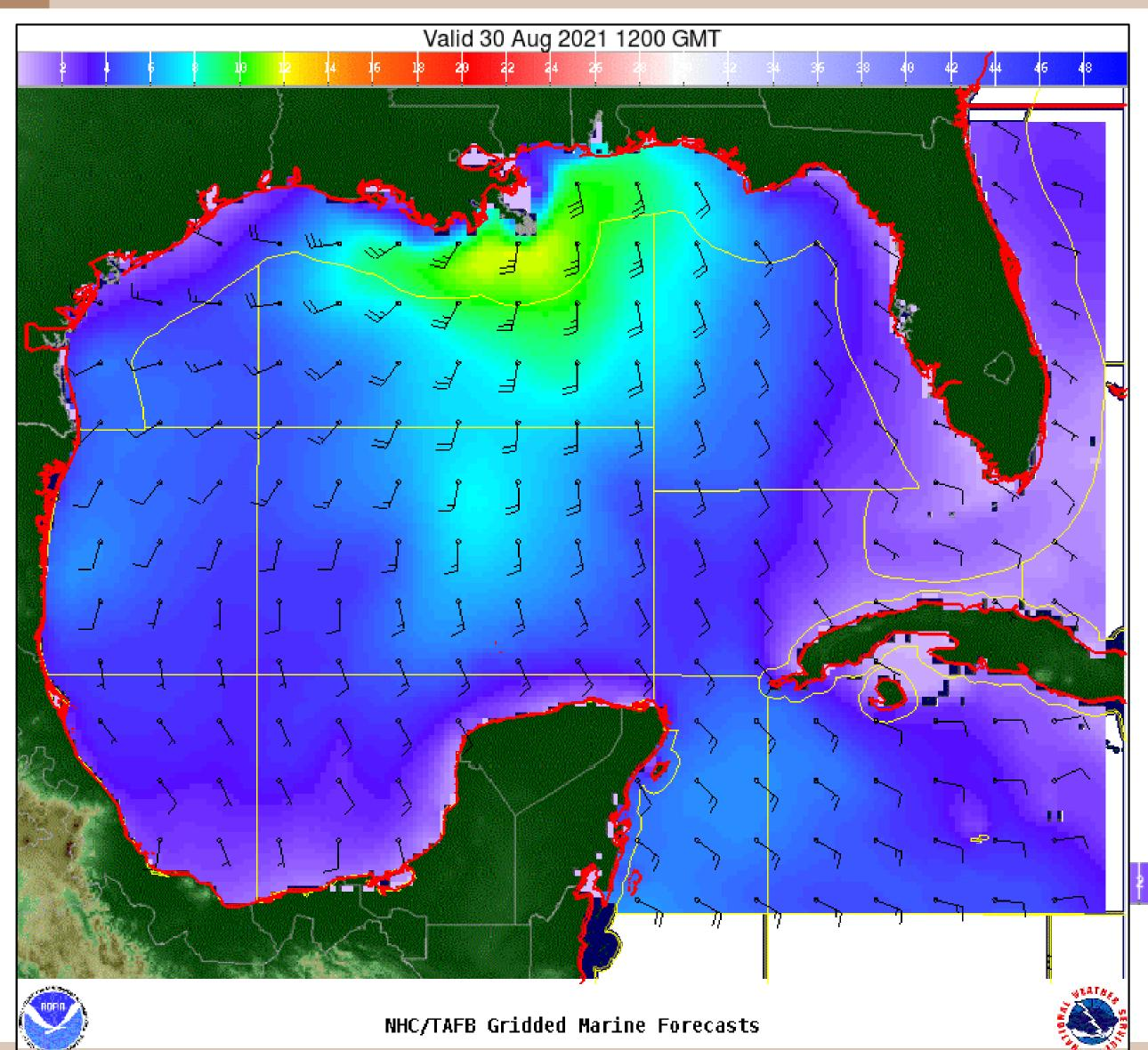




Wind And Waves

Invest 99L





96 Hour Forecast

7am CDT, Monday, August 30th

Peak Winds: 30 kt

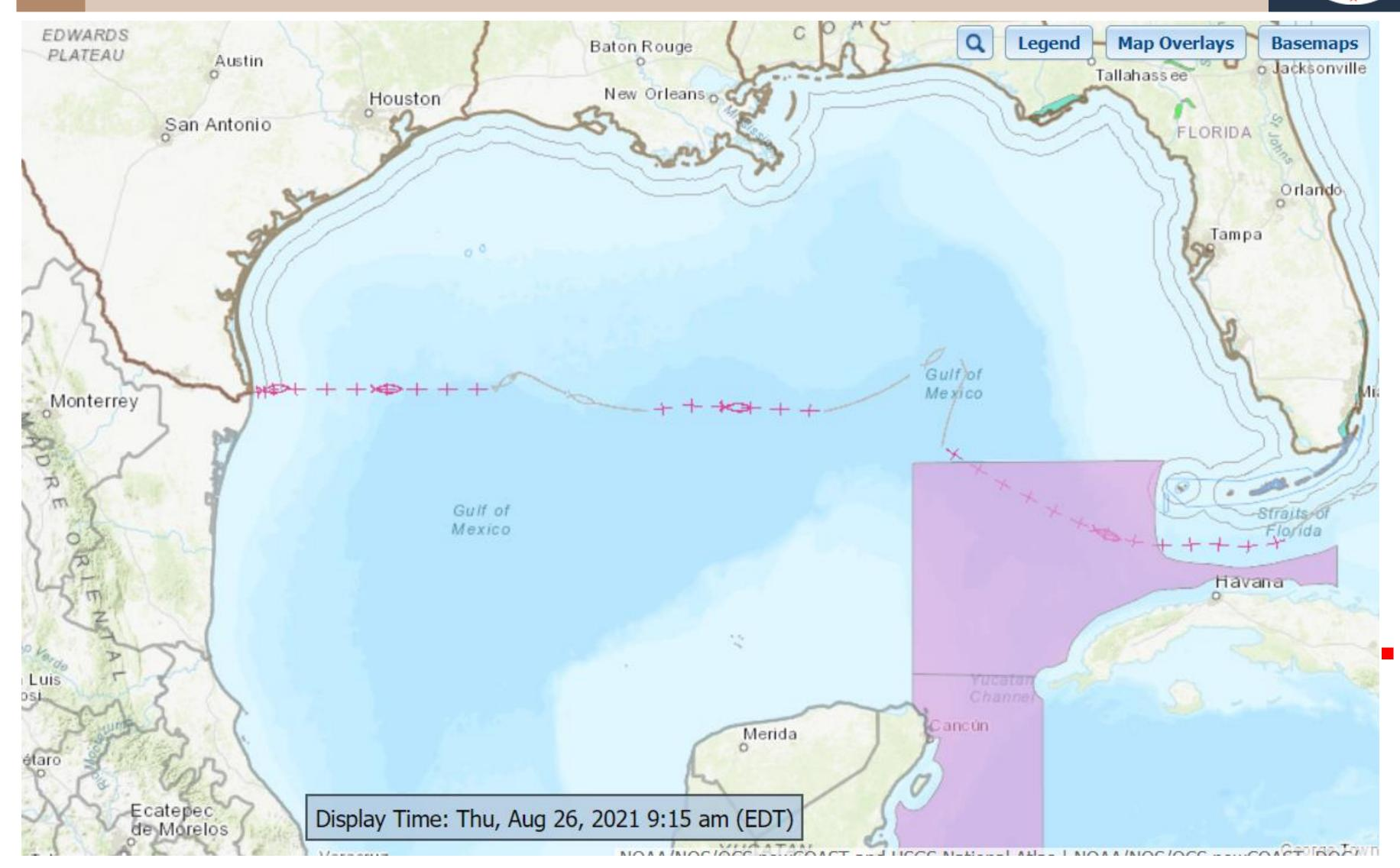
Peak Seas: 12 ft

Values of Winds and Waves likely to go up substantially once advisories commence.

Wave heights are in feet



Invest 99L





https://nowcoast.noaa.gov/



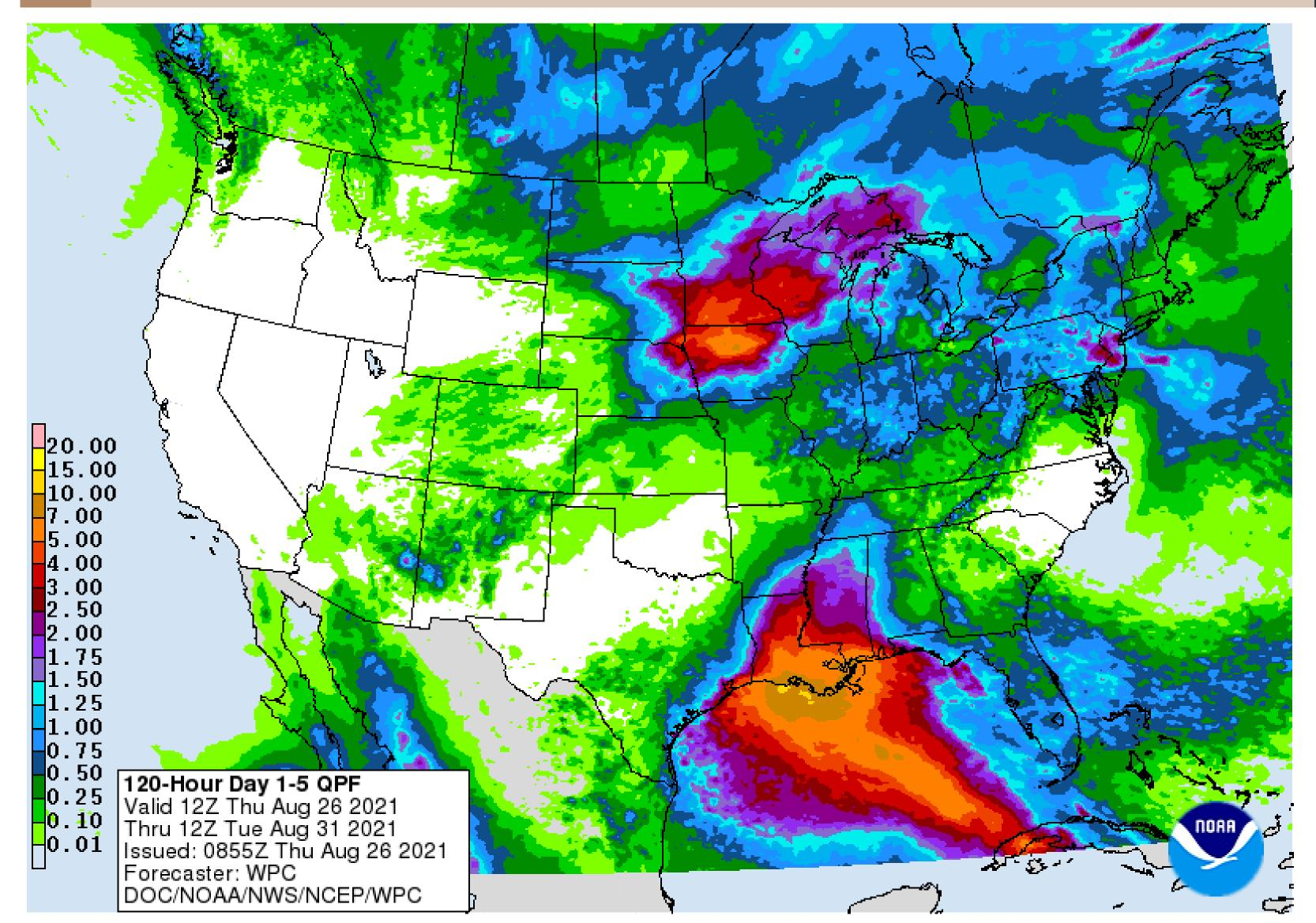
- Storm Surge expected to be High Impact with salt-water flooding from a Hurricane – possibly a Major (Category 3) Hurricane – somewhere along the upper Texas, Louisiana, Mississippi, and/or Alabama coasts.
- MEOWs (Maximum Envelope of Water) graphics/files to be provided this afternoon.

8/26/2021 9:43 AM

Tropical Analysis and Forecast Branch
NWS National Hurricane Center

Invest 99L

Images from NWS Weather Predication Center



 Total rainfall in inches valid through Tuesday morning.



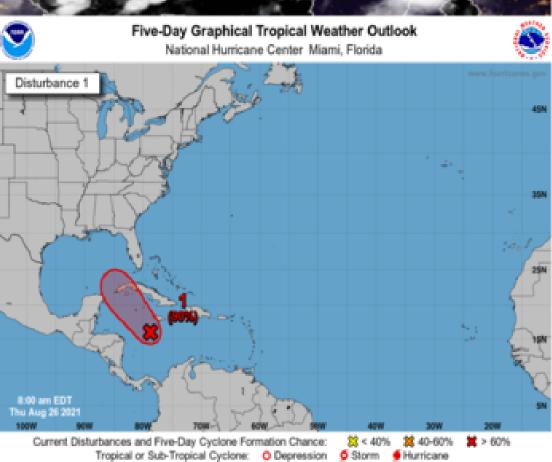


Key Messages for the disturbance in the west-central Caribbean Sea 08:00 AM EDT Thu Aug 26, 2021



- 1. A tropical depression or tropical storm is expected to form today or tonight over the northwestern Caribbean Sea and could bring tropical storm conditions to the Cayman Islands and western Cuba Friday and Friday night.
- Heavy rainfall and flooding are possible across portions of Jamaica, the Cayman Islands, Cuba, and the Yucatan Peninsula today through Friday.
- 3. This system will enter the southeastern Gulf of Mexico this weekend, where conditions are expected to be favorable for additional strengthening. Dangerous impacts from storm surge, wind, and heavy rainfall are possible Sunday and Monday along portions of the northern Gulf Coast from the Florida Panhandle to the upper Texas coast, with the greatest risk along the coast of Louisiana. While uncertainty in the details of these impacts remains large since the system has yet to form, interests in these areas should closely monitor the progress of this system and ensure they have their hurricane plan in place.





For more information go to hurricanes.gov and weather.gov

IMPACTS FOR D8 (through next 5 days)

Winds - High

Storm Surge - High

Rainfall/Flash Flooding - High

Tornadoes - Low

Waves - High

- Marine Key Messages:
- Seas in the north central Gulf of Mexico ramp up quickly on Saturday afternoon with peak values currently near 16 ft
- Values likely to go much higher once advisories commence



INVEST 99L BRIEFING

You can contact the Tropical Analysis and Forecast Branch at 305-229-4424

The Next Briefing Will Be: Friday9:00 AM CDT

You can always find get the latest graphics and information for this storm at www.hurricanes.gov