**IMPACTS FOR D8** (through next 5 days) Winds – Low-Moderate **Storm Surge – Low** Rainfall/Flash Flooding – Moderate **Tornadoes – Low** Waves - Low

II:00 AM CDT Thursday, June 17, 2021 Prepared by: Andrew Hagen **Tropical Analysis and Forecast Branch NWS National Hurricane Center** 

NATIONAL CENTER MIAMI FLORIDA

NHC\_TAFB

# INVEST 92L BRIEFING








### Current Satellite View

### Invest 92L



17 Jun 2021 14:41Z NOAA/NESDIS/STAR GOES-East ABI GEOCOLOR

6/17/2021 11:33 AM





# Conditions as of 11 am CDT Thu June 17 Maximum Sustained Winds... 20 kt Seas: Less than 8 ft

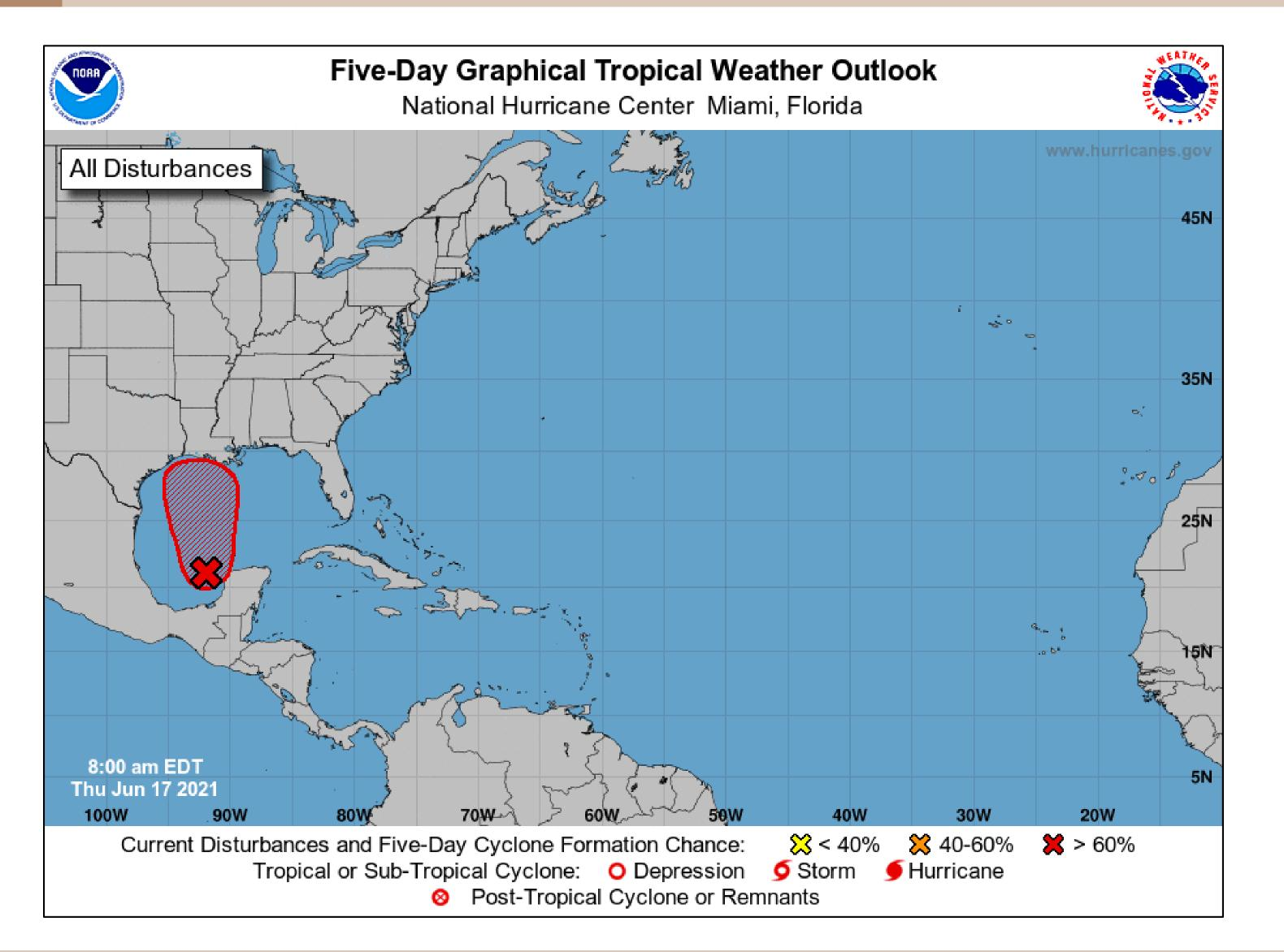






## Tropical Weather Outlook

### Invest 92L



6/17/2021 11:33 AM



- A broad area of low pressure over the southwestern Gulf of Mexico is producing widespread but disorganized cloudiness, showers, and thunderstorms.
- This system is expected to move northward, and a tropical or subtropical depression is likely to form over the west-central Gulf of
- Mexico tonight or early Friday.
  Heavy rains should also begin to affect portions of the northern Gulf Coast on Friday.
- \* Formation chance through 48
- hours...high...90 percent.
   \* Formation chance through 5 days...high...90 percent.
- **Reminder:** The hatched area represents a possible development area, not the system's path after development occurs.





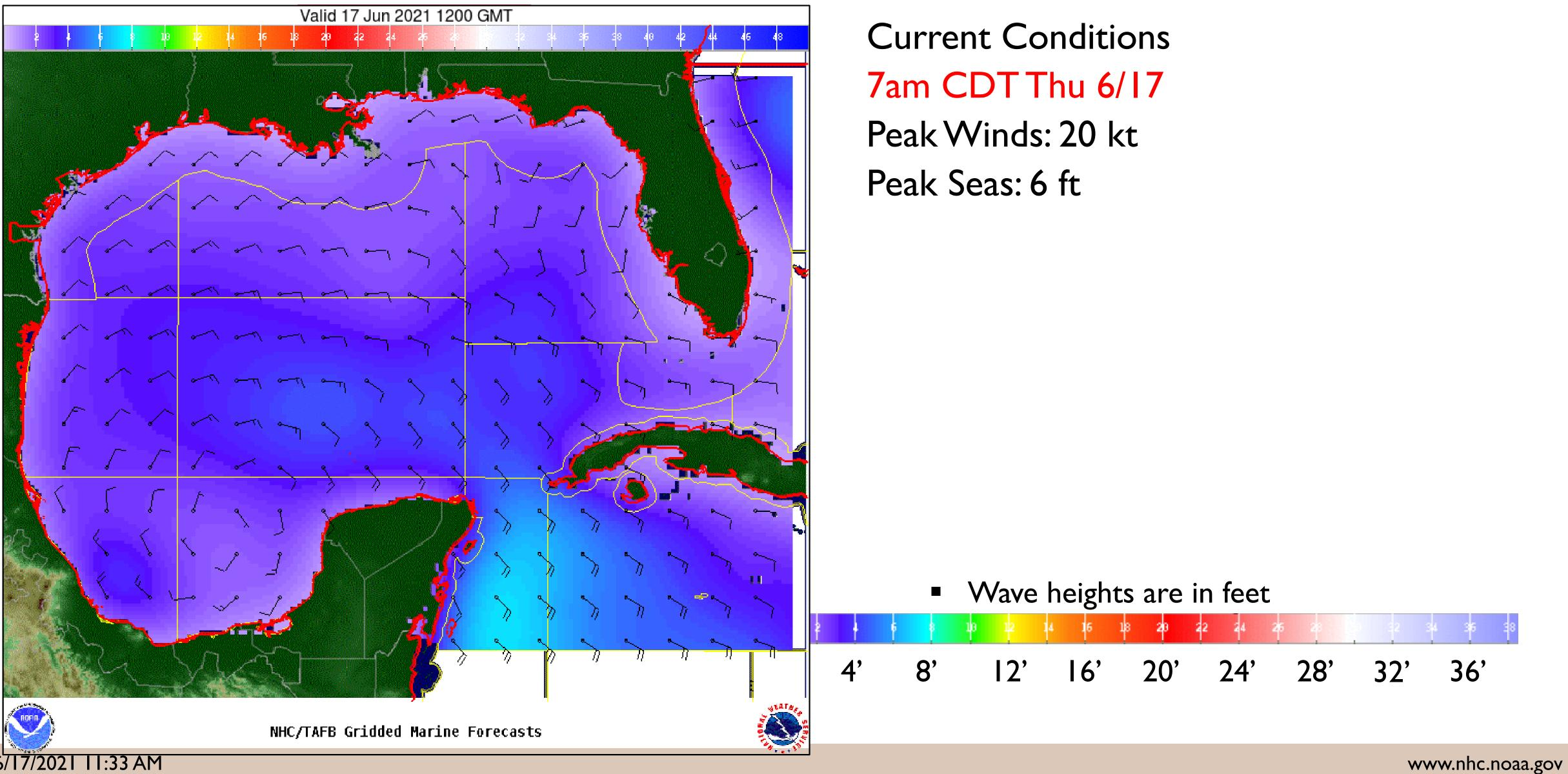








### Invest 92L



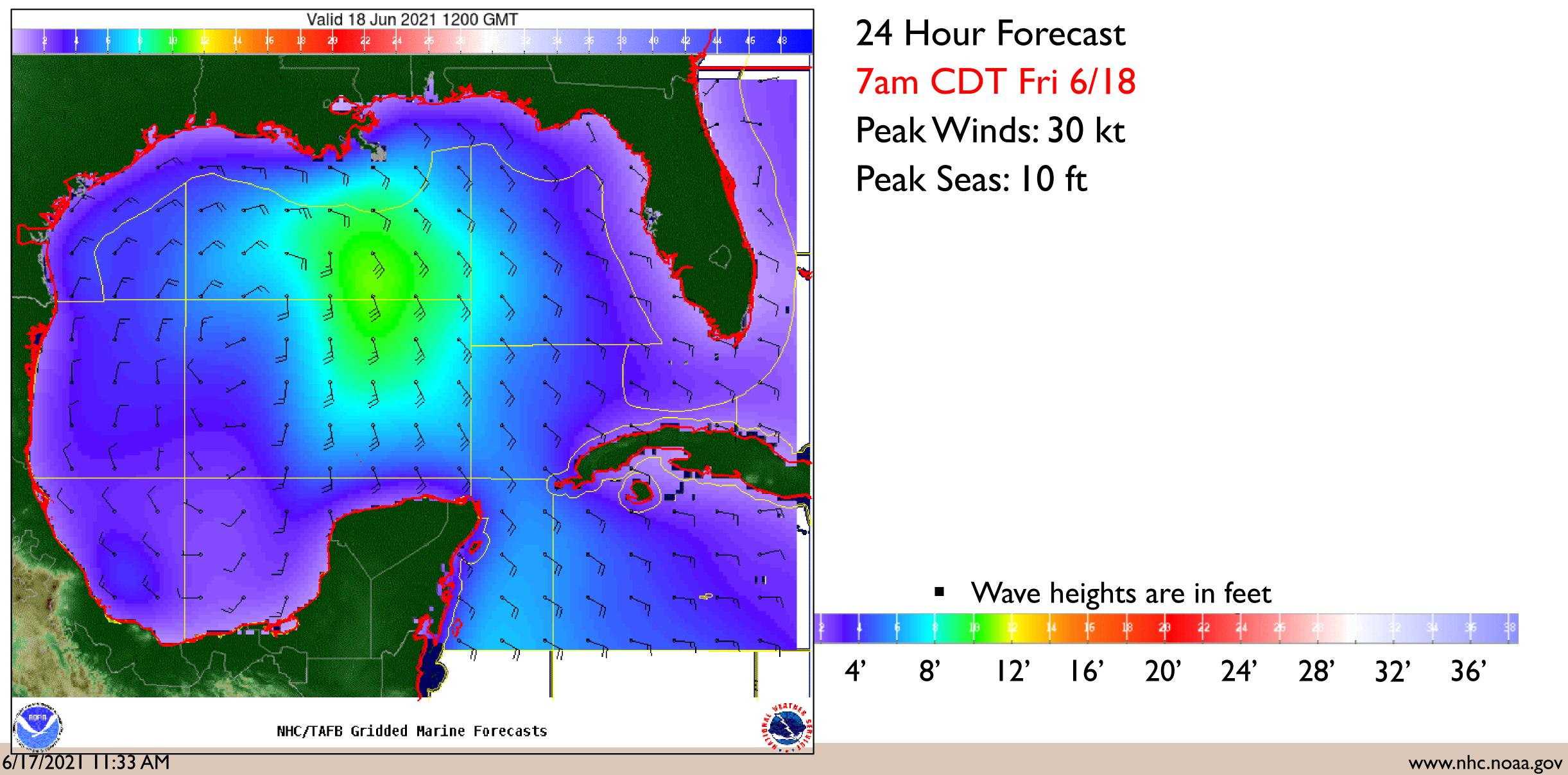
6/17/2021 11:33 AM







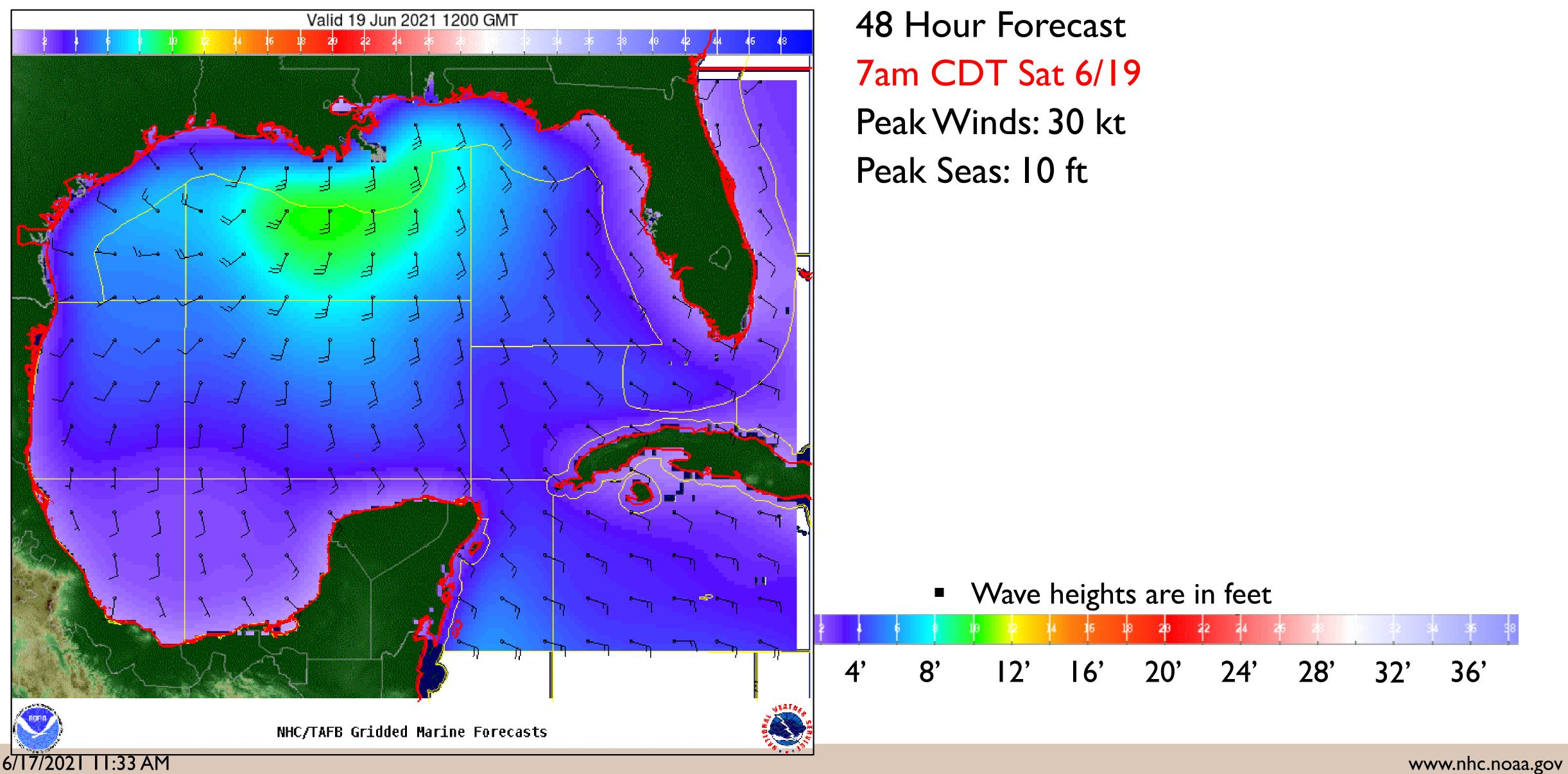
### Invest 92L







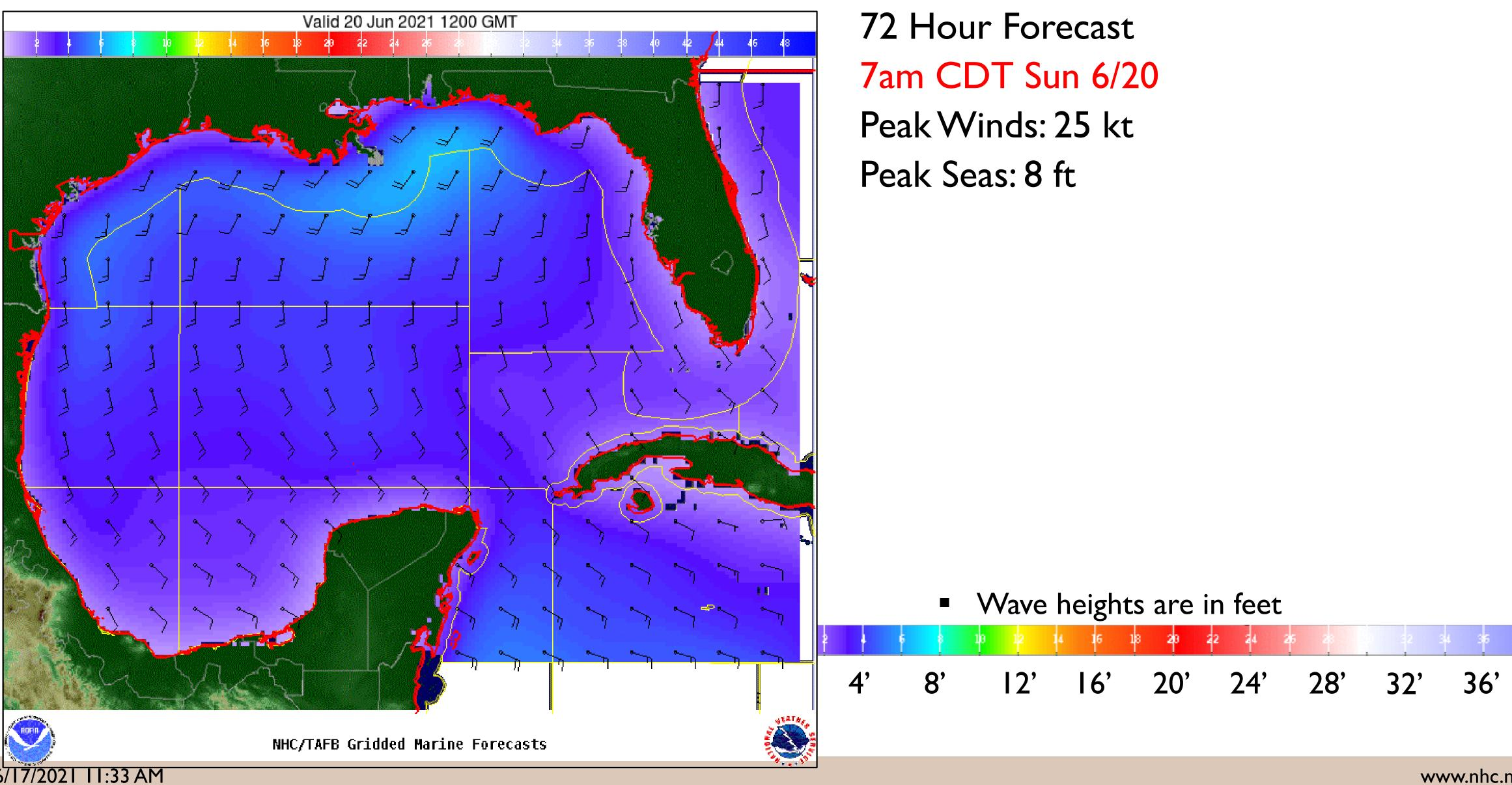
### Invest 92L







### Invest 92L



6/17/2021 11:33 AM

Tropical Analysis and Forecast Branch NWS National Hurricane Center

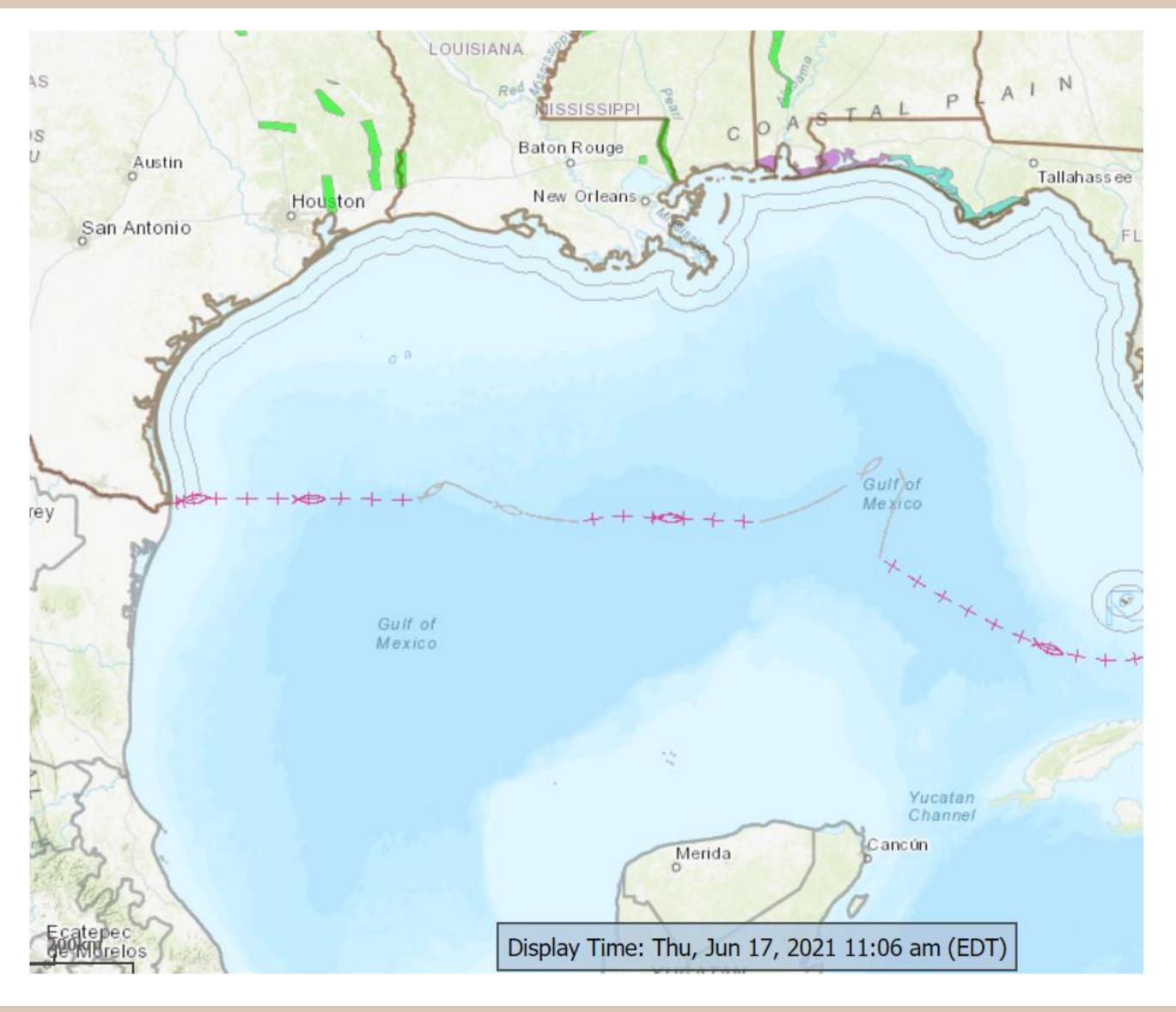
www.nhc.noaa.gov





### Hazards Map

#### Invest 92L



6/17/2021 11:33 AM



High Surf Advisory **Rip Current Statement** Beach Hazards Statement Flood Warning (Point)

- No gale or tropical storm warnings currently
- Could change later today •



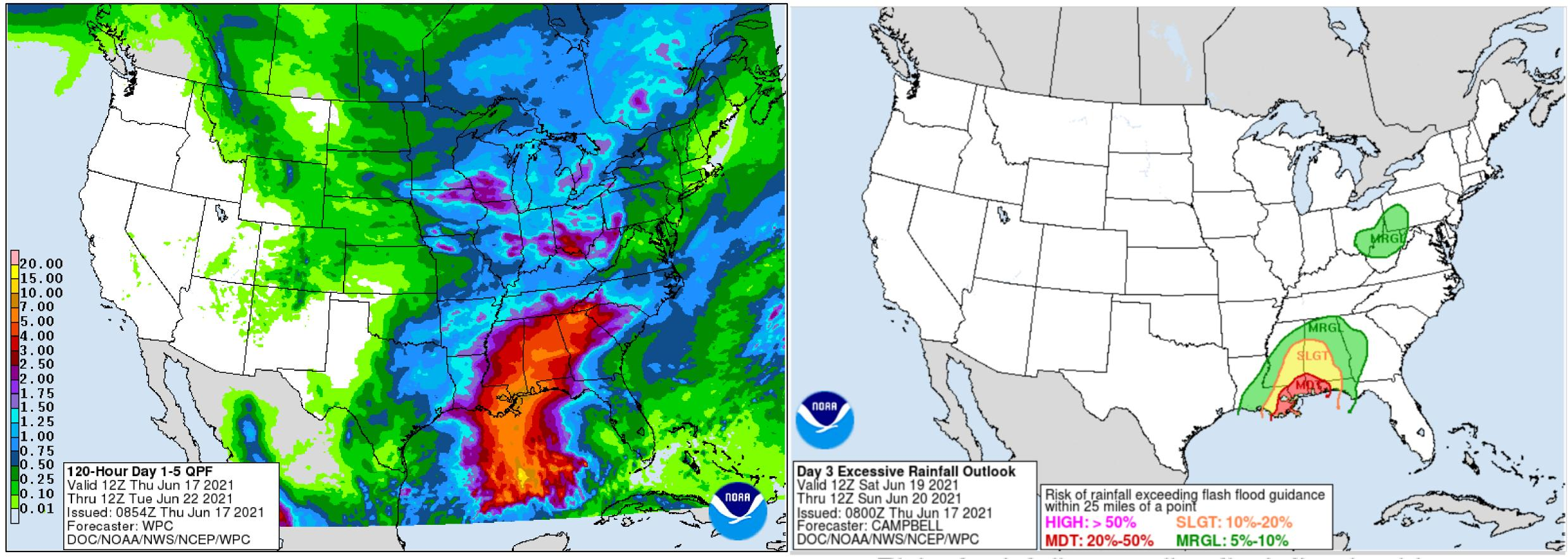




### Expected Storm Total Rainfall and Chance of Rainfall Flooding

#### Invest 92L

### Images from NWS Weather Predication Center



### Total rainfall in inches through Mon night

6/17/2021 11:33 AM



#### **Tropical Analysis and Forecast Branch** NWS National Hurricane Center

Risk of rainfall exceeding flash flood guidance within 25 miles of a point

HIGH: > 50% Valid 7am Sat – 7am Sun

SLGT: 10%-20% MDT: 20%-50% MRGL: 5%-10%

www.nhc.noaa.gov

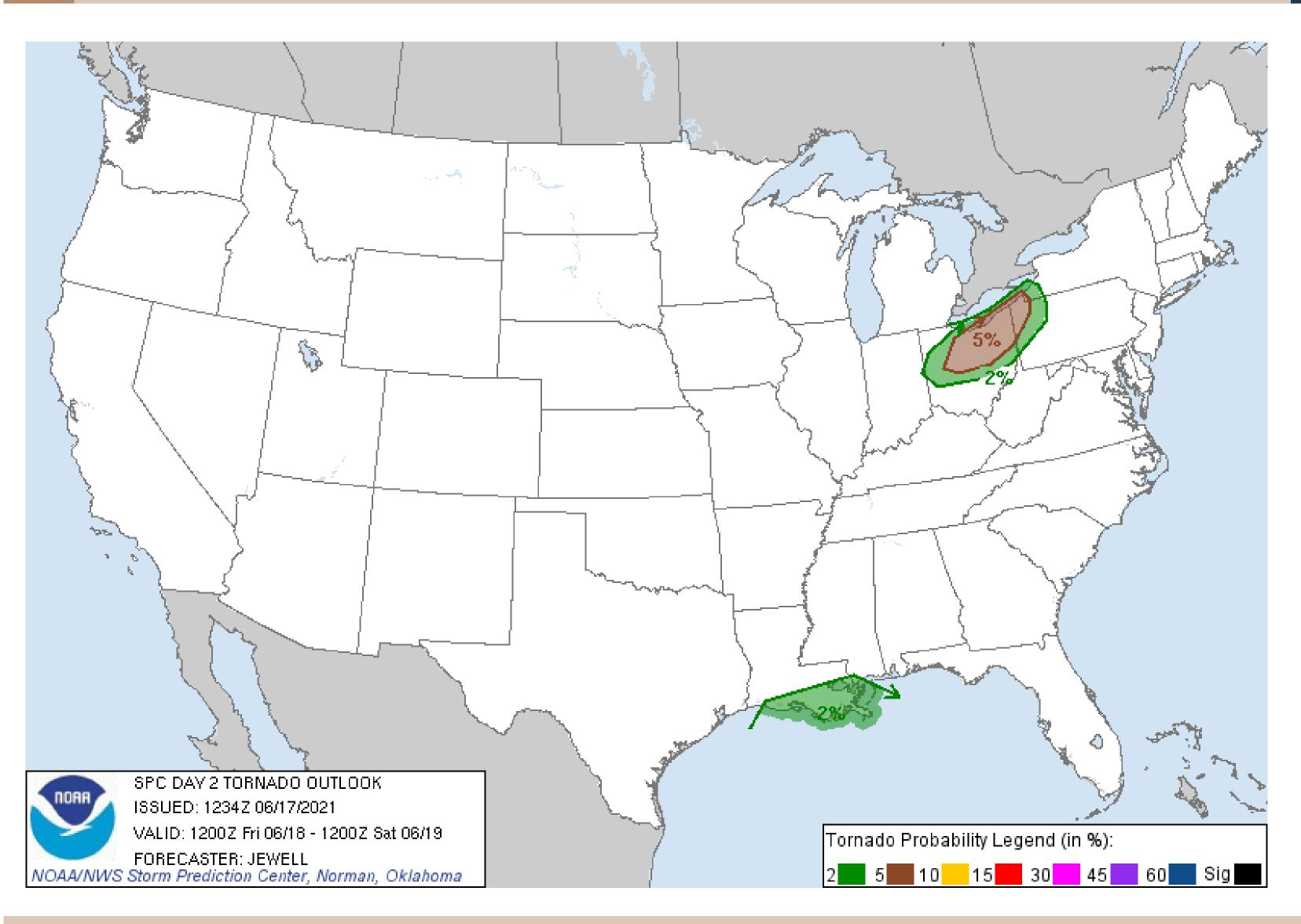




## Tornado Outlook – Day 2

Invest 92L

Image from NWS Storm Prediction Center



6/17/2021 11:33 AM



- Low chance of isolated tornadoes
- Valid 7am Fri 7 am Sat





- Invest likely to become tropical/subtropical depression or storm tonight or early Friday •
- System likely to make landfall sometime between late Fri night and early Sat evening  $\bullet$
- Winds are forecast to reach 30 kt, but this could increase  $\bullet$ 
  - Chance of tropical storm winds around 30% for individual coastal locations for Louisiana, Mississippi, Alabama the extreme western Florida Panhandle
- Seas are forecast to peak near 10-12 ft, but this too could increase lacksquare
- Rainfall 4-8 inches (isolated higher totals) in Louisiana, Mississippi, Alabama and NW Florida  $\bullet$





and
-----





# INVEST 92L BRIEFING

### You can contact the Tropical Analysis and Forecast Branch at 305-229-4424

You can always find get the latest graphics and information for this storm at www.hurricanes.gov

NHC\_TAFB

The Next Briefing Will Be: Friday I 1:00 AM CDT

www.nhc.noaa.gov





