IMPACTS FOR D7 (through next 5 days)

Winds - Medium

Storm Surge – None

Rainfall/Flash Flooding - Medium

Tornadoes – None

Waves - High

HURRICANE TAMMY BRIEFING



8:00 AM EDT

Saturday, October 21, 2023 Prepared by:

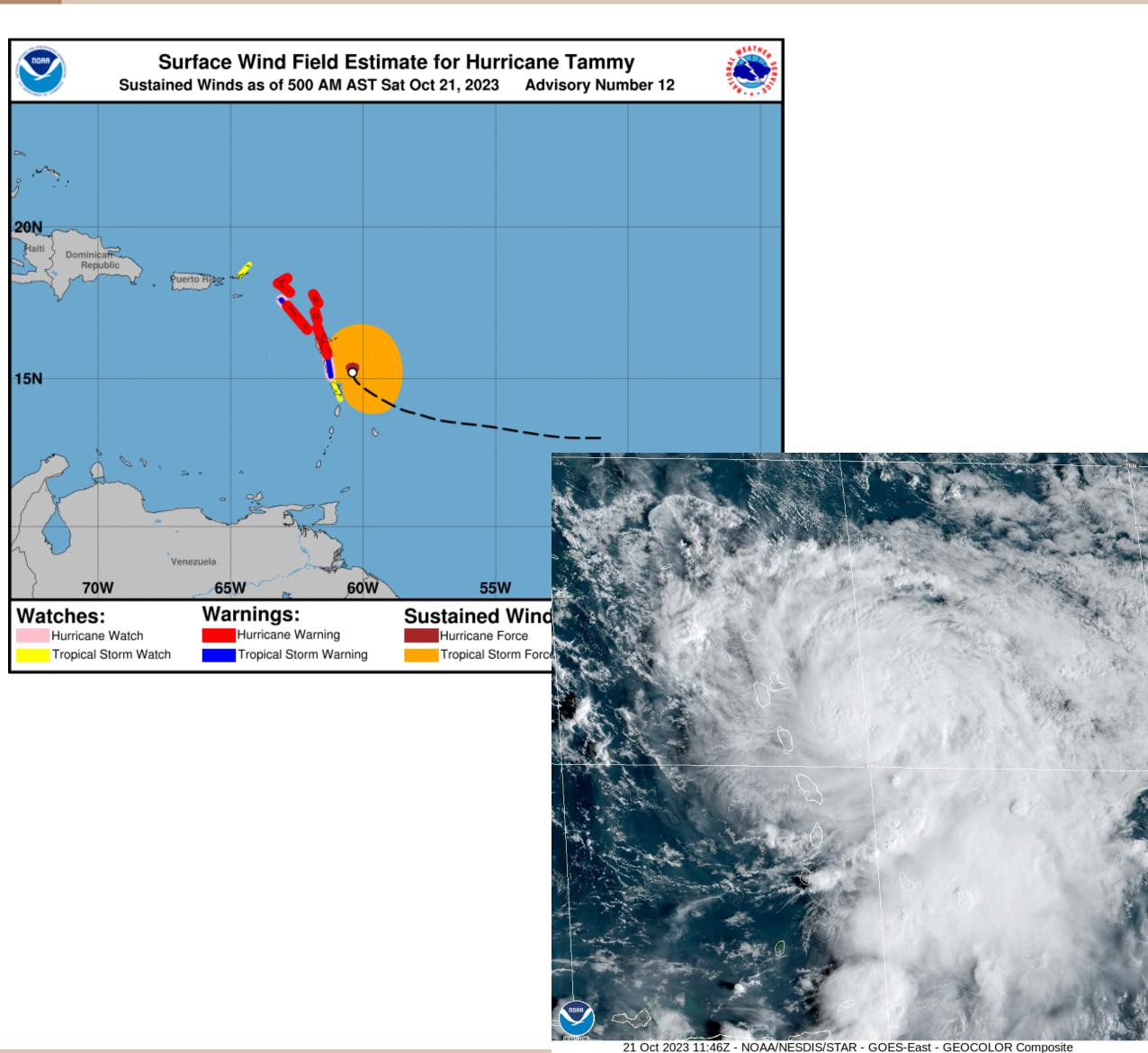
Eric Christensen, NHC Ernesto Rodriguez, NWS San Juan Tropical Analysis and Forecast Branch



Situation Overview Situation Overview

Hurricane Tammy





...TAMMY TURNS NORTHWESTWARD TO THE EAST OF DOMINICA...

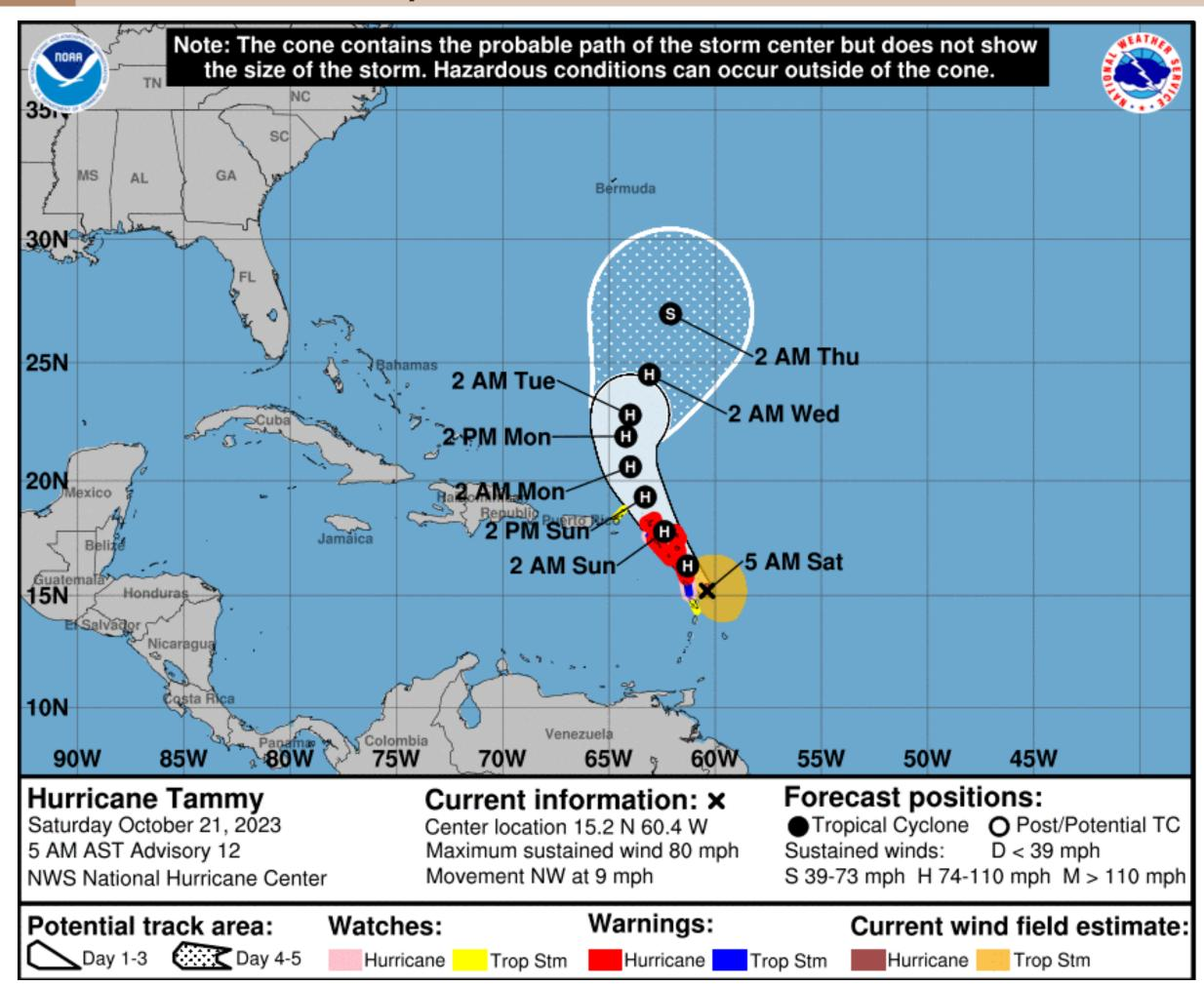
...HURRICANE CONDITIONS AND HEAVY RAINFALL EXPECTED OVER THE LEEWARD ISLANDS LATER TODAY AND TONIGHT...

Summary of 500 AM AST...0900 UTC...

Location... I5.2N 60.4W
About 50 NM ESE of Dominica
About 85 NM SE of Guadeloupe
Max sustained winds...70 knots
Present movement...NW at 8 knots
Minimum Central Pressure... 991 mb

Tropical Analysis and Forecast Branch NWS National Hurricane Center

Hurricane Tammy



** Swaths are calculated using average track errors and actual track may be well inside, or possibly outside the potential track areas

NOTE: Do not focus on the exact track. Impacts can occur well outside the area enclosed by the cone.

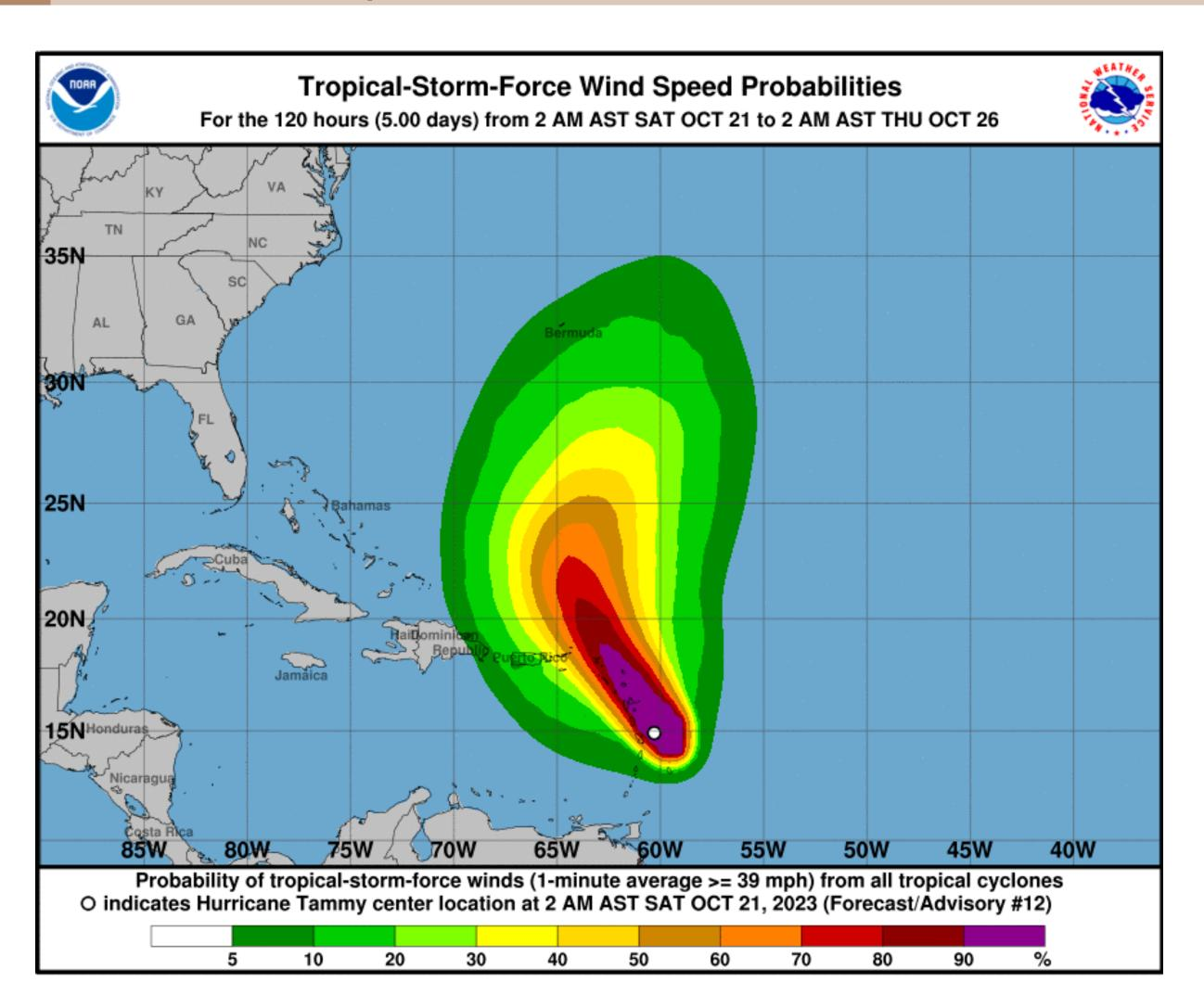
10/21/2023 8:09 AM www.nhc.noaa.gov

indicated.

Tammy will maintain hurricane strength as move through the northern Leeward Islands through Sunday

T.S. Wind Speed Probabilities

Hurricane Tammy





Probabilities of sustained tropical storm force winds (34 kt to 63 kt) over the next 5 days, based off this cyclone's wind radii and track.

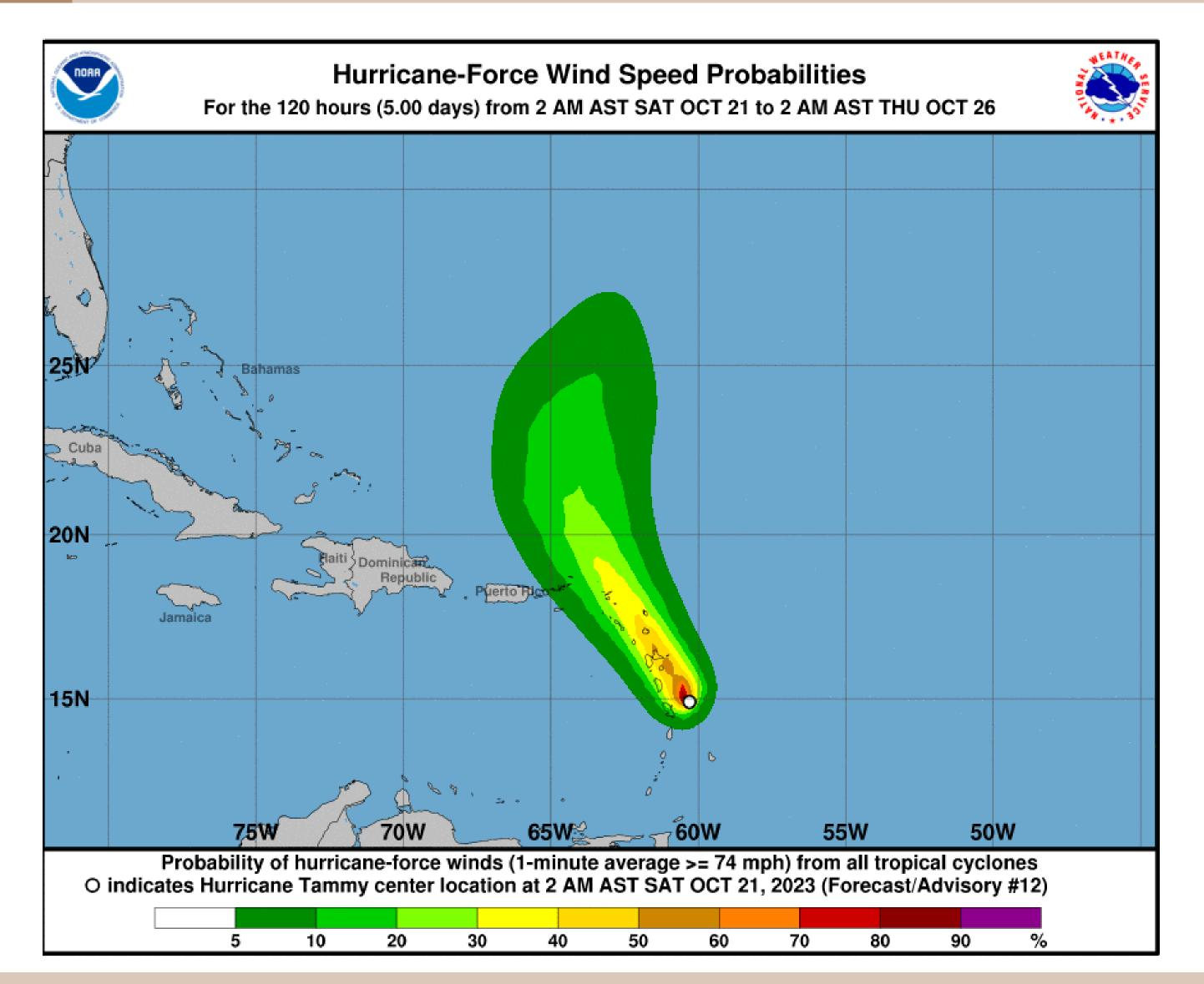
- St Thomas 35%
- St John 40%
- Vieques 25%
- St Croix 25%
- Probabilities of sustained tropical storm force winds (34 kt to 63 kt) over the next 5 days, based off this cyclone's wind radii and track.
- Clear or dark green are the lowest chances of 0-30%.
- Yellow to orange is 31-70%
- Red through purple are the highest probabilities of 71%-100%
- See the color bar below the image for more details.

Hurricane Wind Speed Probabilities

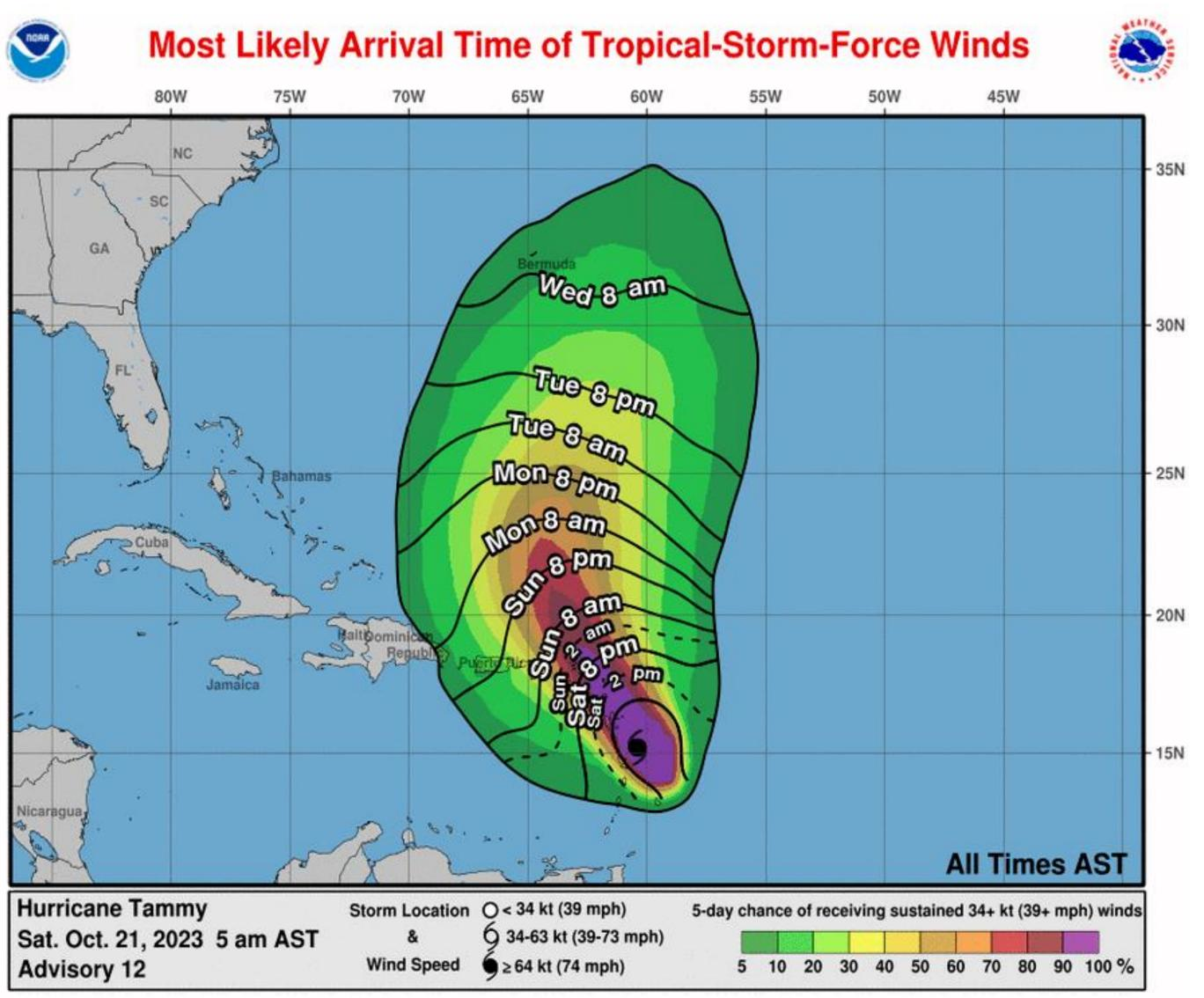
Hurricane Tammy







- Probabilities of sustained tropical storm force winds (64kt) over the next 5 days, based off this cyclone's wind radii and track.
- St Thomas 2%
- St John 3%
- Vieques 4%
- St Croix 4%
- Probabilities of sustained hurricane force winds (64 kt +) over the next 5 days, based off this cyclone's wind radii and track.
- Clear or dark green are the lowest chances of 0-30%.
- Yellow to orange is 31-70%
- Red through purple are the highest probabilities of 71%-100%
- See the color bar below the image for more details.

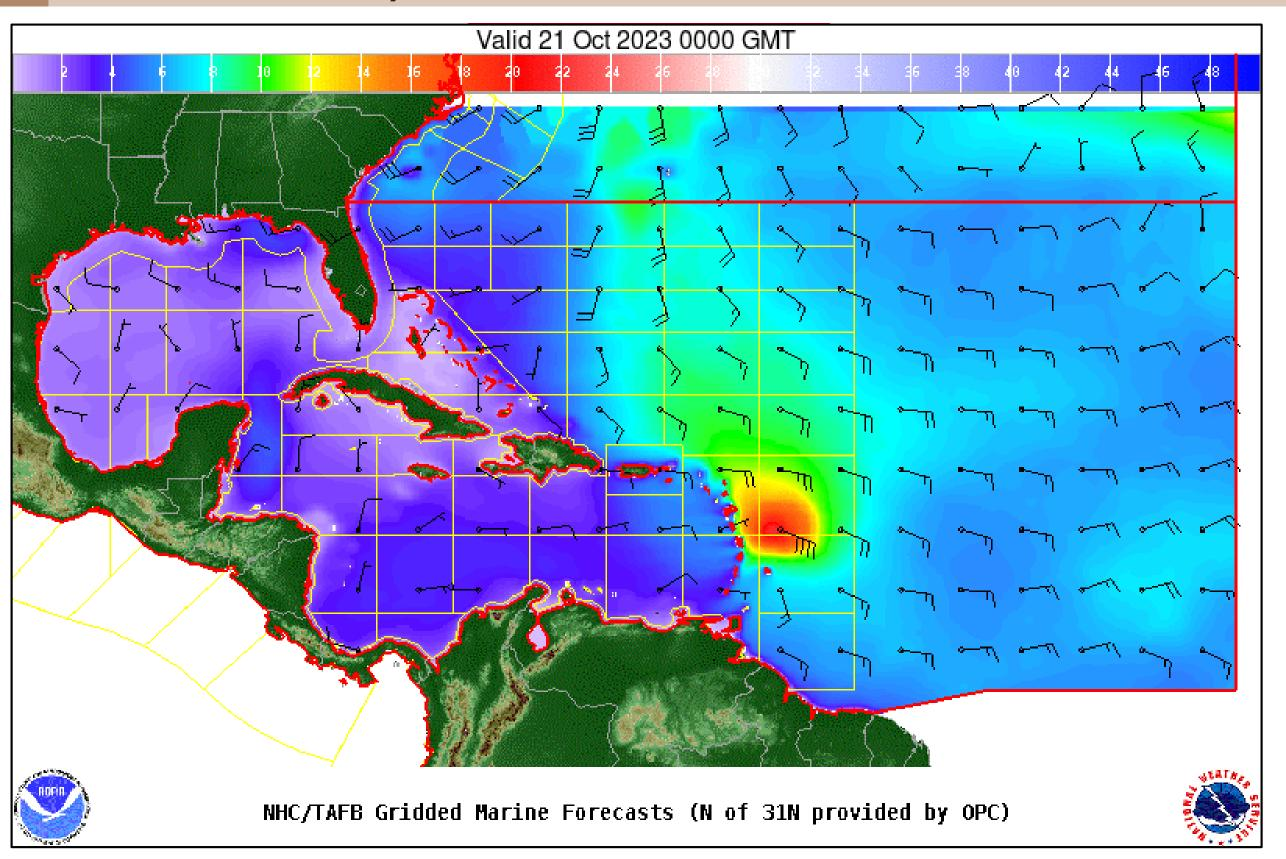


Expect tropical storm force winds extending across the northern Leeward Islands by early Saturday

- The most likely time of arrival of Tropical Storm Force Winds (34kt to 63 kt) for this cyclone based off the current track and wind radii.
- Clear or dark green are the lowest chances of 0-30%.
- Yellow to orange is 31-70%
- Red through purple are the highest probabilities of 71%-100%
- See the color bar below the image for more details.

Tropical Analysis and Forecast Branch NWS National Hurricane Center

Hurricane Tammy



Current Conditions

8 am EDT Oct 21, 2023

Peak Winds: 70 kt

Peak Seas: 23 ft

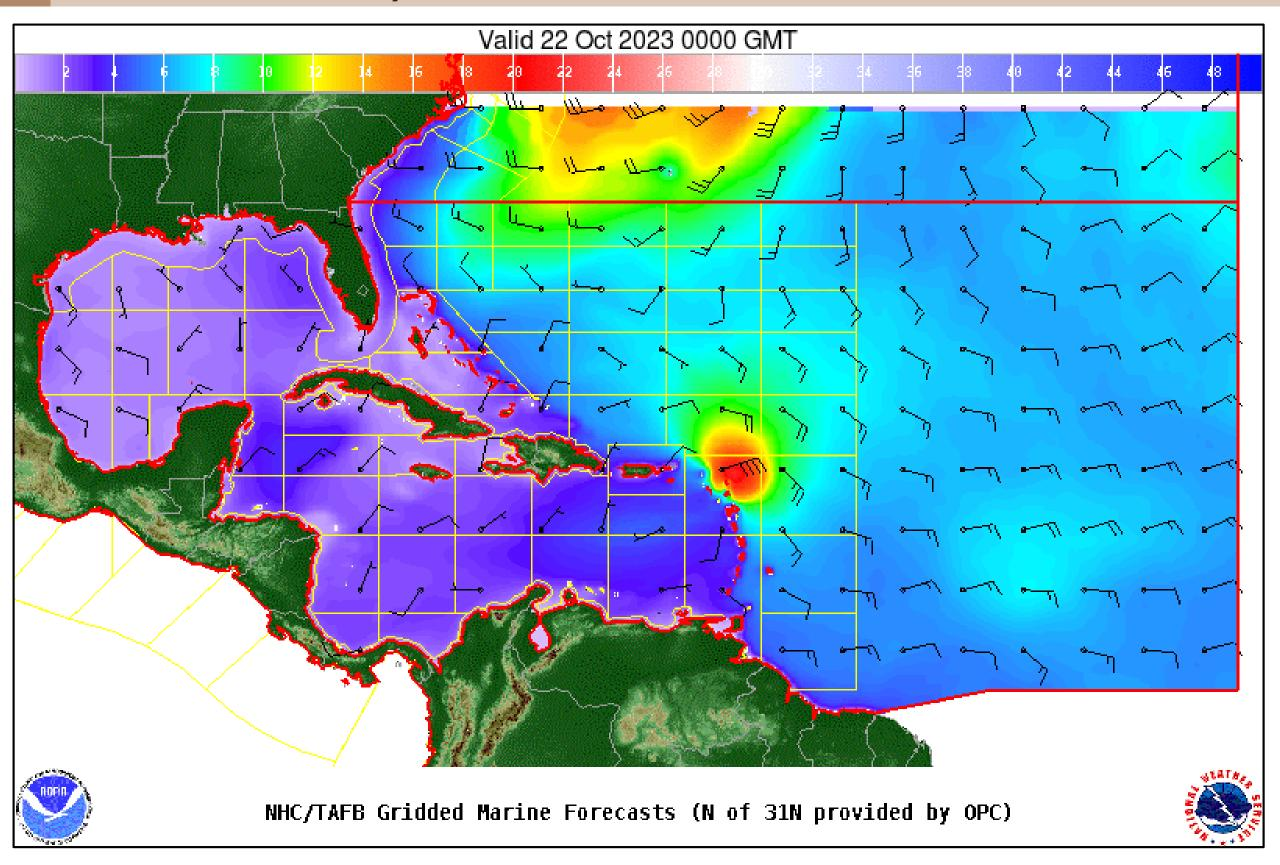
Wave heights are in feet



Significant Wave Height (ft)

Tropical Analysis and Forecast Branch NWS National Hurricane Center

Hurricane Tammy



24 Hour Forecast

8 am EDT Oct 22, 2023

Peak Winds: 75 kt

Peak Seas: 25 ft

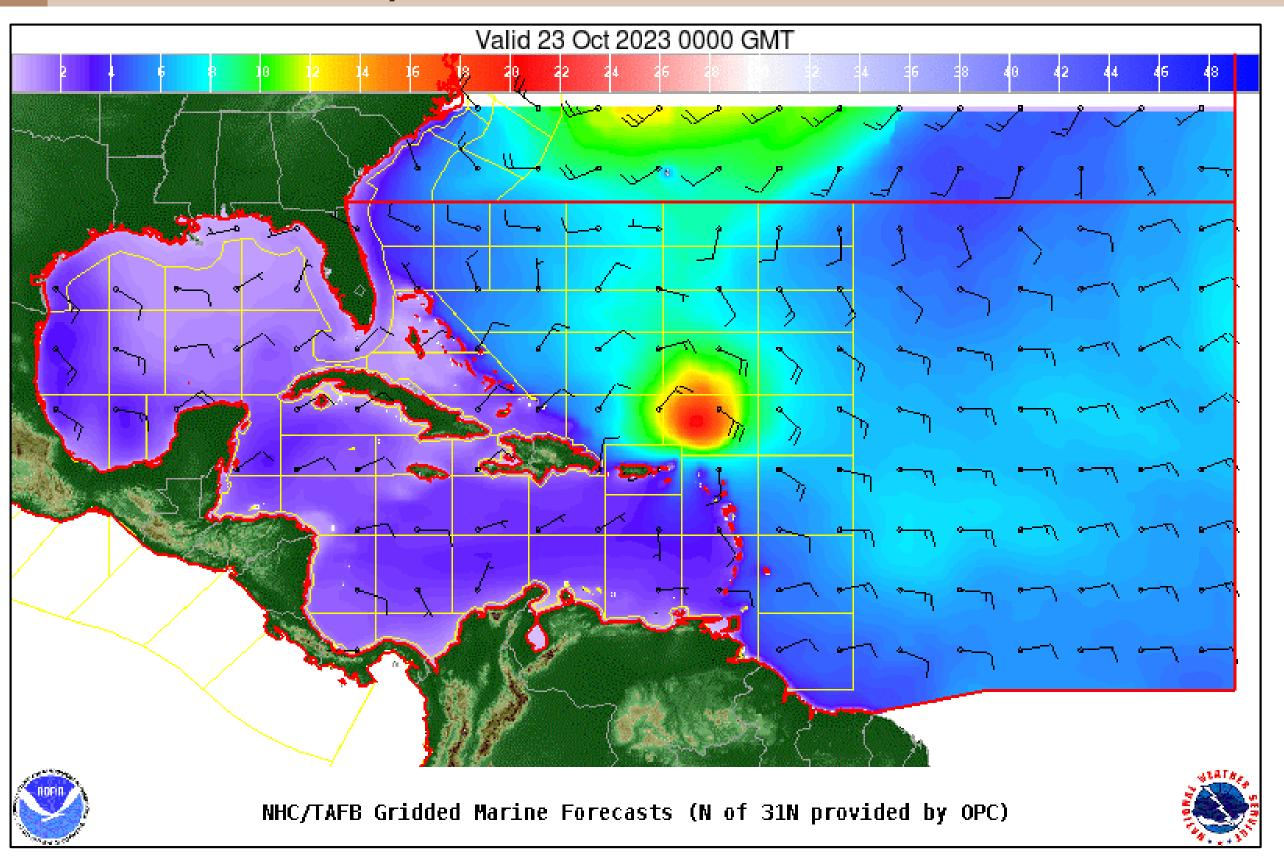
Wave heights are in feet



Significant Wave Height (ft)

Tropical Analysis and Forecast Branch NWS National Hurricane Center

Hurricane Tammy



48 Hour Forecast

8 am EDT, Oct 23, 2023

Peak Winds: 75 kt

Peak Seas: 25 ft

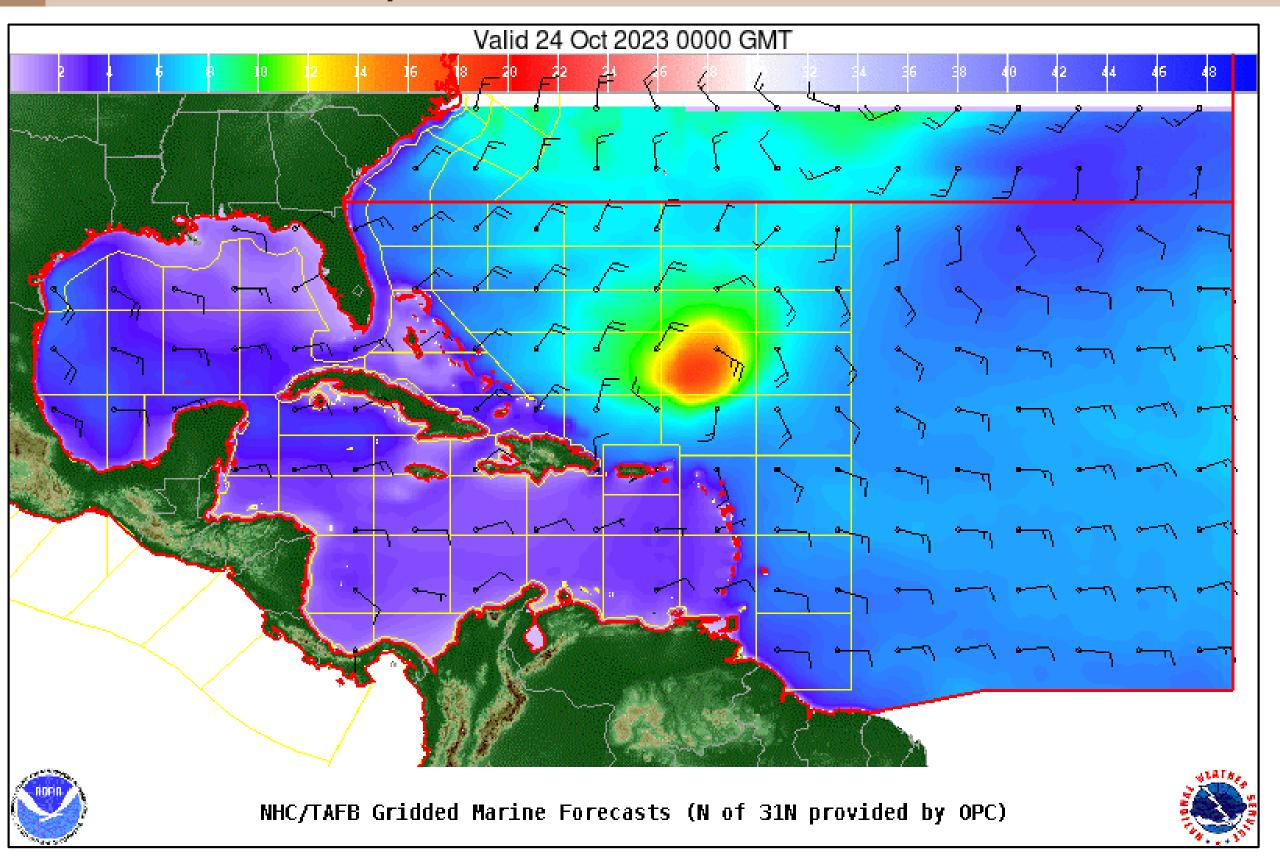
Wave heights are in feet



Significant Wave Height (ft)

Tropical Analysis and Forecast Branch NWS National Hurricane Center

Hurricane Tammy



72 Hour Forecast

8 am EDT, Oct 24, 2023

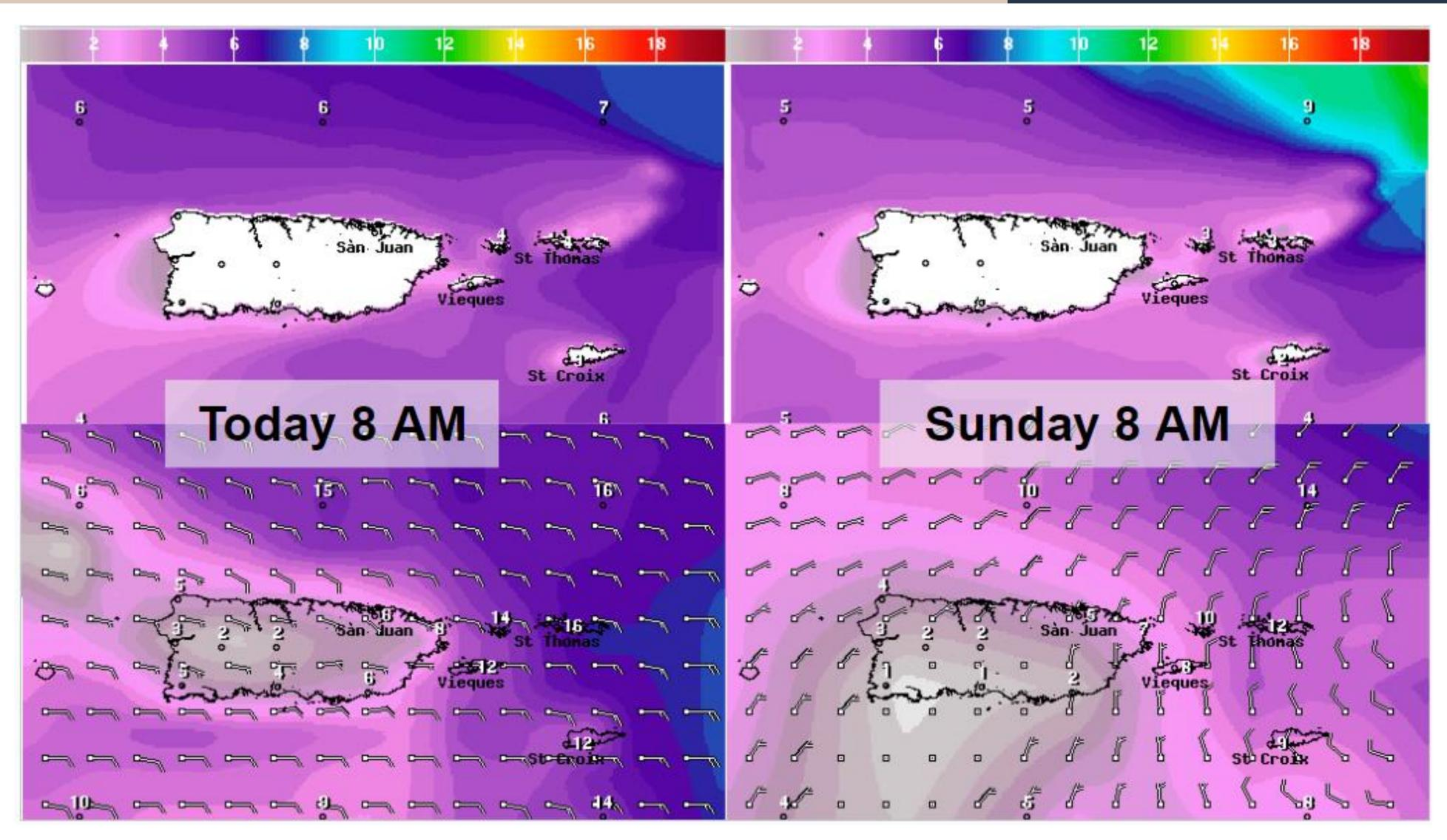
Peak Winds: 75 kt

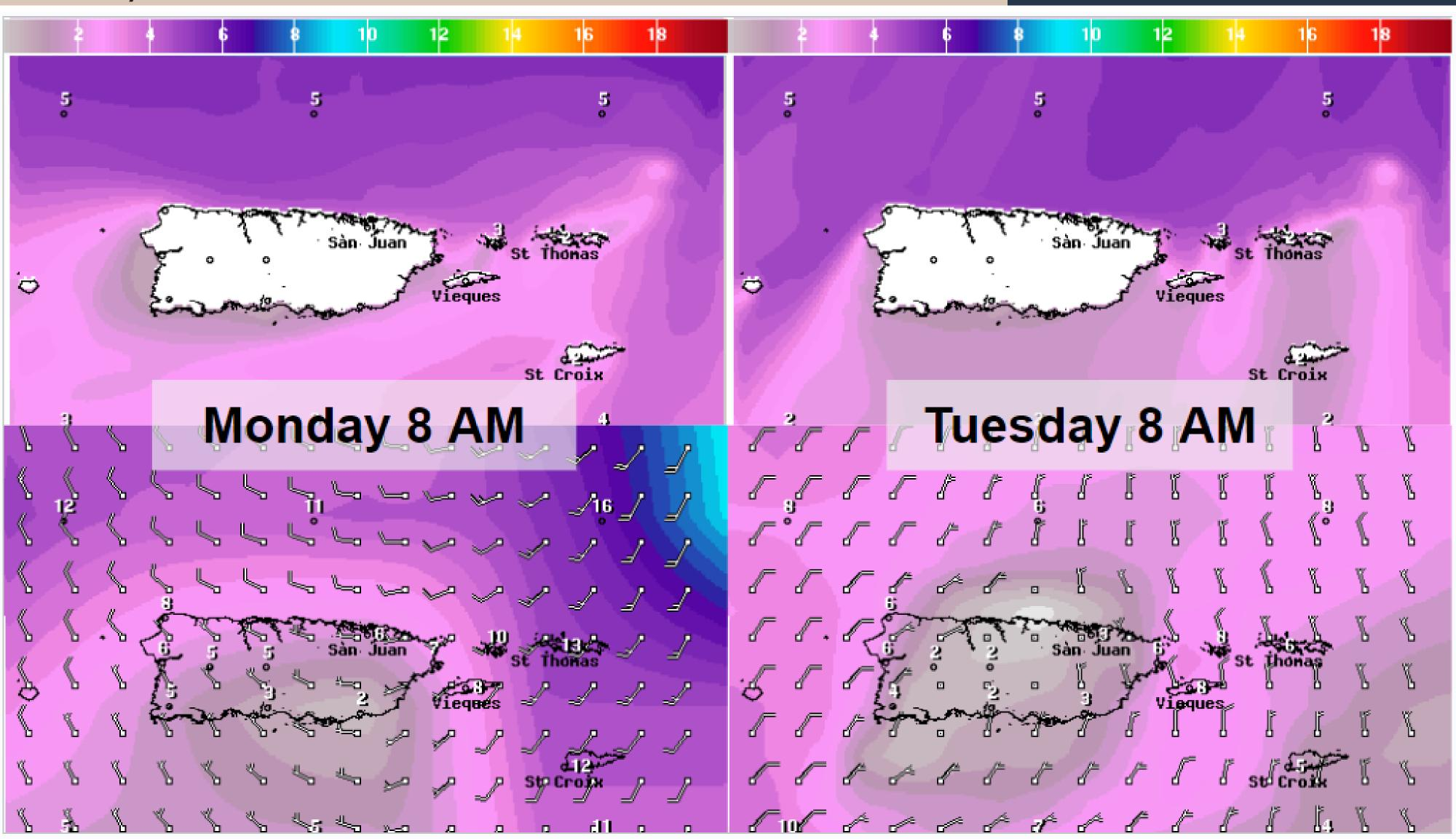
Peak Seas: 25 ft

Wave heights are in feet

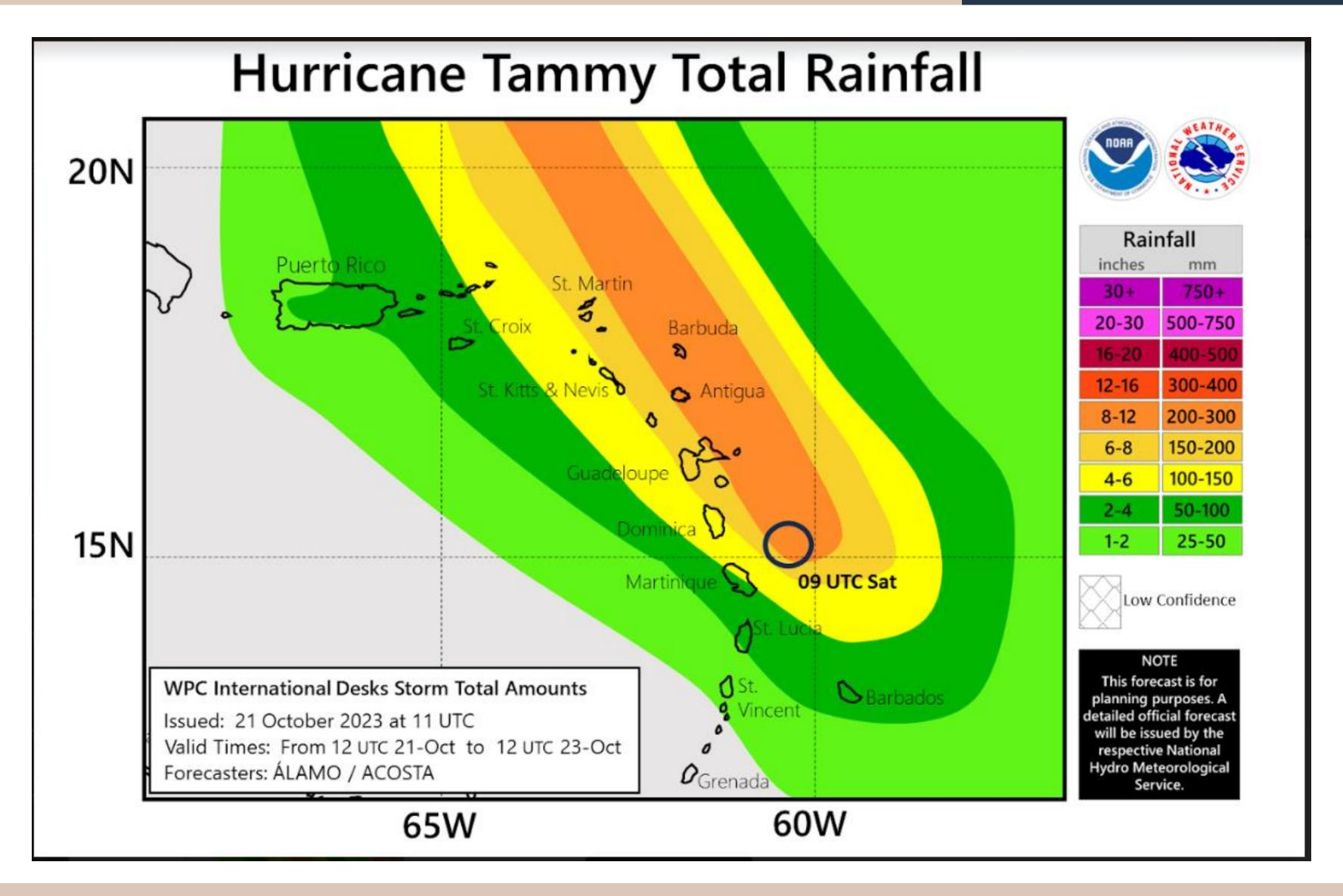


Significant Wave Height (ft)





Images from NWS Weather Prediction Center



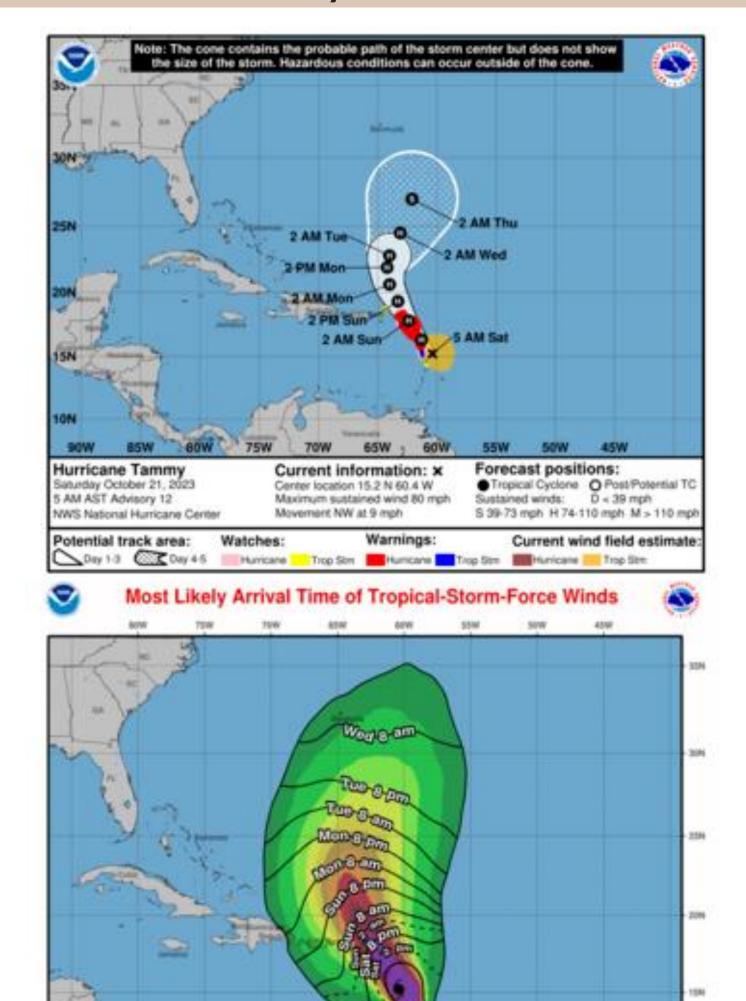
Tropical Analysis and Forecast Branch NWS National Hurricane Center

Hurricane Tammy

Hurricane Tammy

Advisory 12

Sat. Oct. 21, 2023 5 am AST



Storm Location: () < 34 kt (26 mph)

Word Speed \$264 kt (74 mph)

Q 34-63 ki (39-73 mgh)

All Times AST

S-day chance of receiving soutsined 54+ kt (35+ mgh) winds

6 10 20 30 40 50 80 70 80 90 TOO %

- Hazardous marine conditions will persist through Sun night into Mon morning across the northern Leeward Islands, Anegada Passage, and possibly BVI and USVI
- Winds and seas will improve starting Mon as Tammy continues to move north of the area



HURRICANE TAMMY BRIEFING

You can contact the Tropical Analysis and Forecast Branch at 305-229-4424

You can always find get the latest graphics and information for this storm at www.hurricanes.gov