IMPACTS FOR D7 (through next 5 days)

Winds – Low

Storm Surge – Low

Rainfall/Flash Flooding - Moderate

Tornadoes – None

Waves - Moderate

TROPICAL STORM ELSA BRIEFING



4:00 PM EDT

Thursday, July 1, 2021

Prepared by:

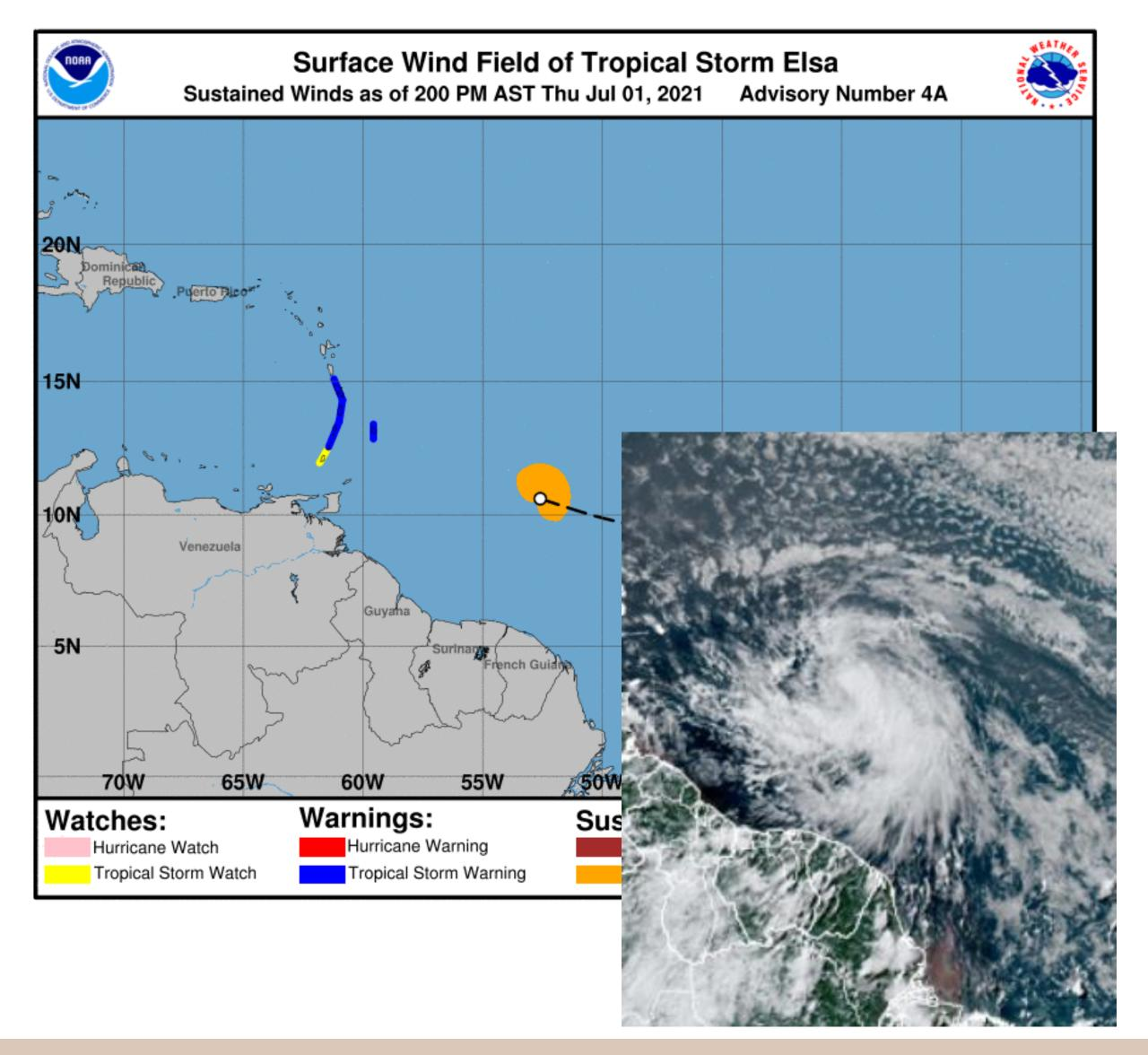
Amanda Reinhart

Tropical Analysis and Forecast Branch NWS National Hurricane Center



Tropical Analysis and Forecast Branch NWS National Hurricane Center

Tropical Storm Elsa



...ELSA NOW MOVING RAPIDLY WEST-NORTHWESTWARD...

SUMMARY OF 200 PM EDT INFORMATION

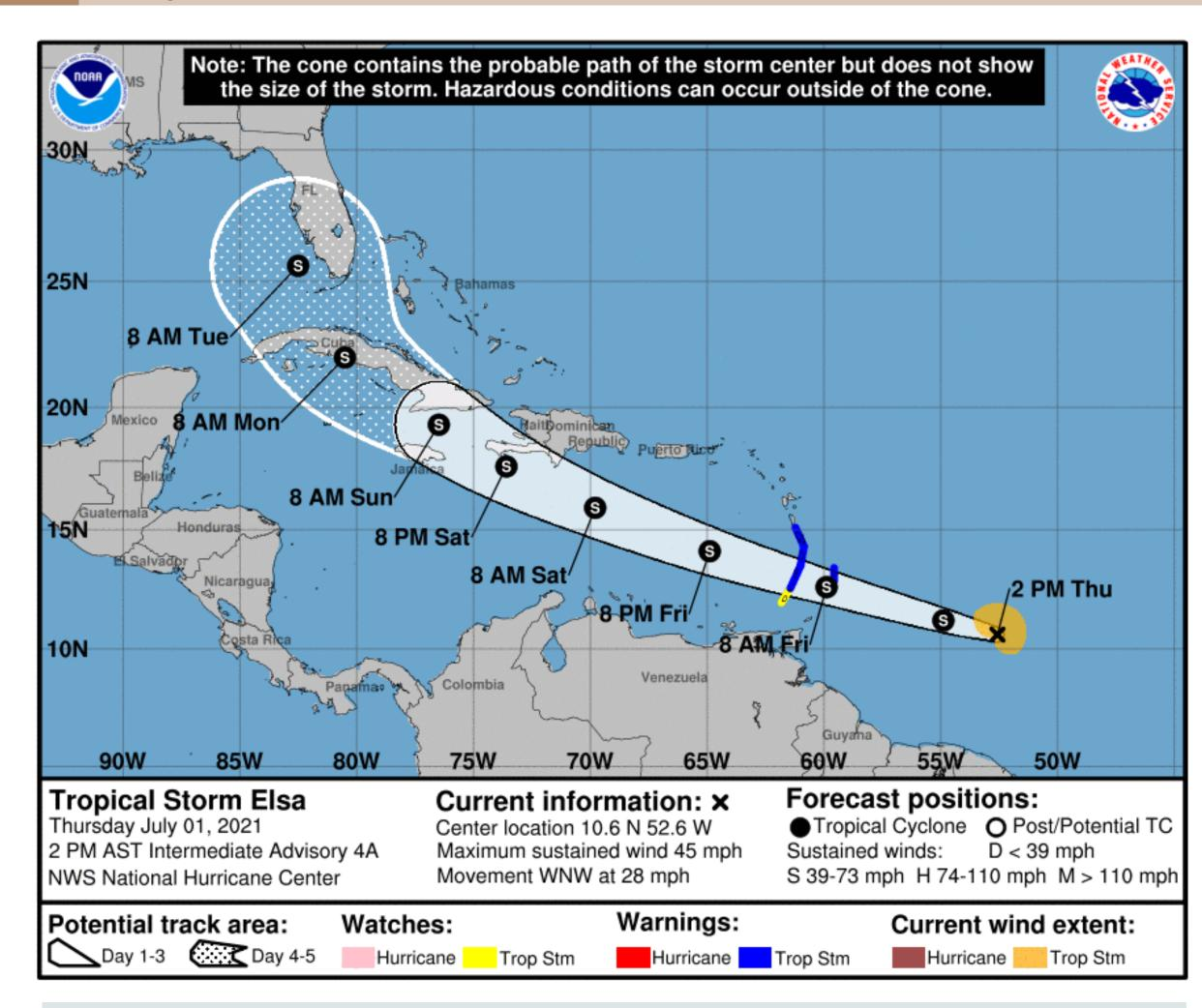
LOCATION... 10.6N 52.6W
ABOUT 520 NM ESE OF WINDWARD IS.
MAXIMUM SUSTAINED WINDS...40 KT
PRESENT MOVEMENT...WNW AT 25 KT

SIZE
34 KT..... 80NE 70SE 0SW 80NW.
12 FT SEAS.. 180NE 30SE 0SW 60NW.
PEAK SEAS 16 FT

Forecast Information

Tropical Analysis and Forecast Branch NWS National Hurricane Center

Tropical Storm Elsa

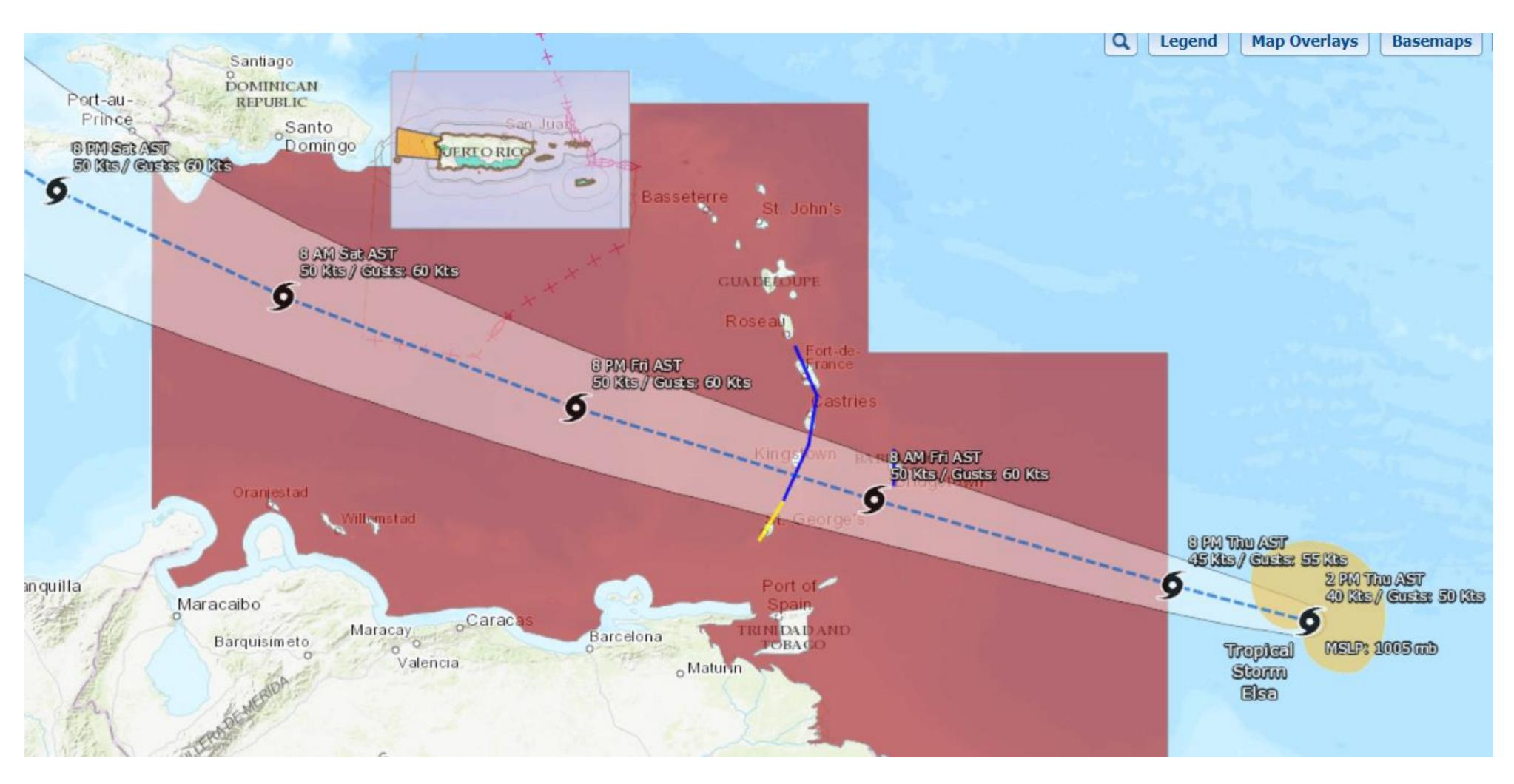


NOTE: Do not focus on the exact track. Impacts can occur well outside the area enclosed by the cone.

- Elsa speeding up and expected to turn toward WNW at slightly slower rate of speed during next several days
- System expected to intensify some, but still unlikely to become a hurricane
- Uncertainty continues in both track and max winds very large beyond day 3
- Current center forecast positions through the next 5 days (if applicable) illustrated by dots
- White swath of potential track is average track error added to each side of the forecast track through day 3
- Hatched swatch of potential track is average track error added to each side of the forecast track days 4-5

Tropical Analysis and Forecast Branch NWS National Hurricane Center

Tropical Storm Elsa

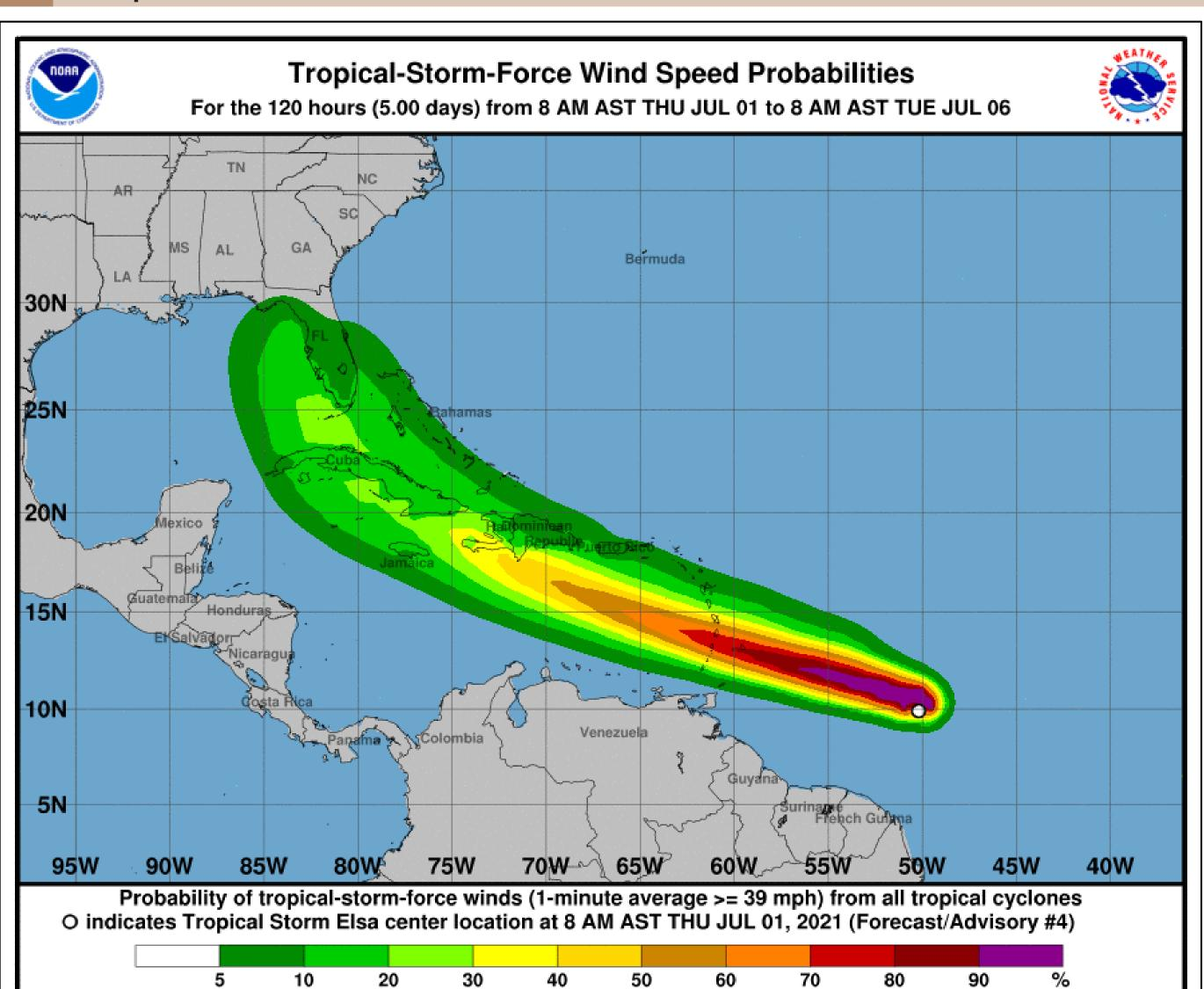




https://nowcoast.noaa.gov/

T.S. Wind Speed Probabilities

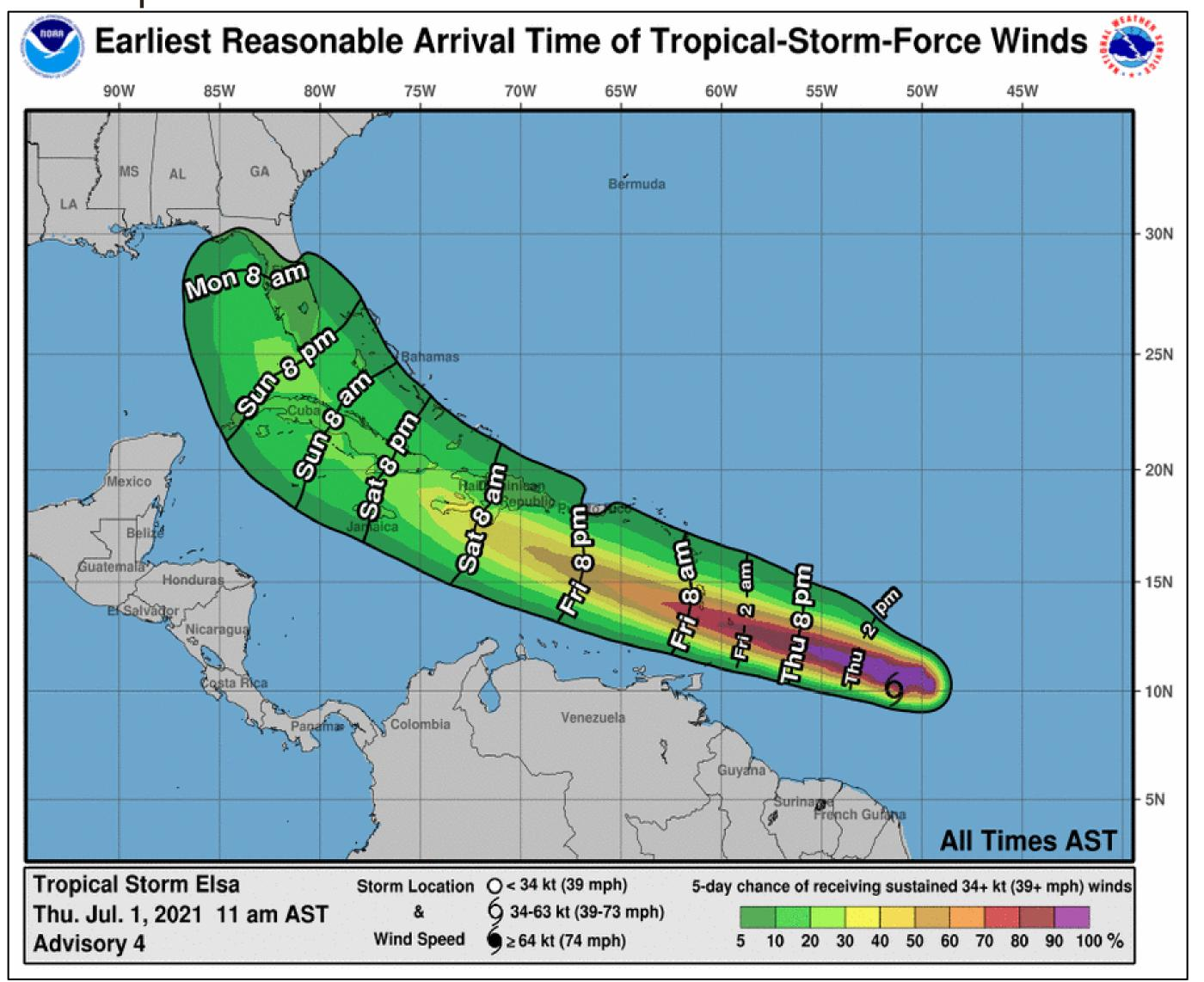
Tropical Storm Elsa





- AGUADILLA PR 10%
- SAINT CROIX 10%
- W PALM BEACH 10%
- FT LAUDERDALE 10%
- MIAMI FL 10%
- HOMESTEAD ARB 10%
- MARATHON FL 25%
- KEY WEST FL 25%
- NAPLES FL 20%
- FT MYERS FL 10%
- VENICE FL 15%
- TAMPA FL 10%
- Probabilities of sustained tropical storm force winds (34 kt to 63 kt) over the next 5 days, based off this cyclone's wind radii and track.
- Clear or dark green are the lowest chances of 0-30%.
- Yellow to orange is 31-70%
- Red through purple are the highest probabilities of 71%-100%
- See the color bar below the image for more details.

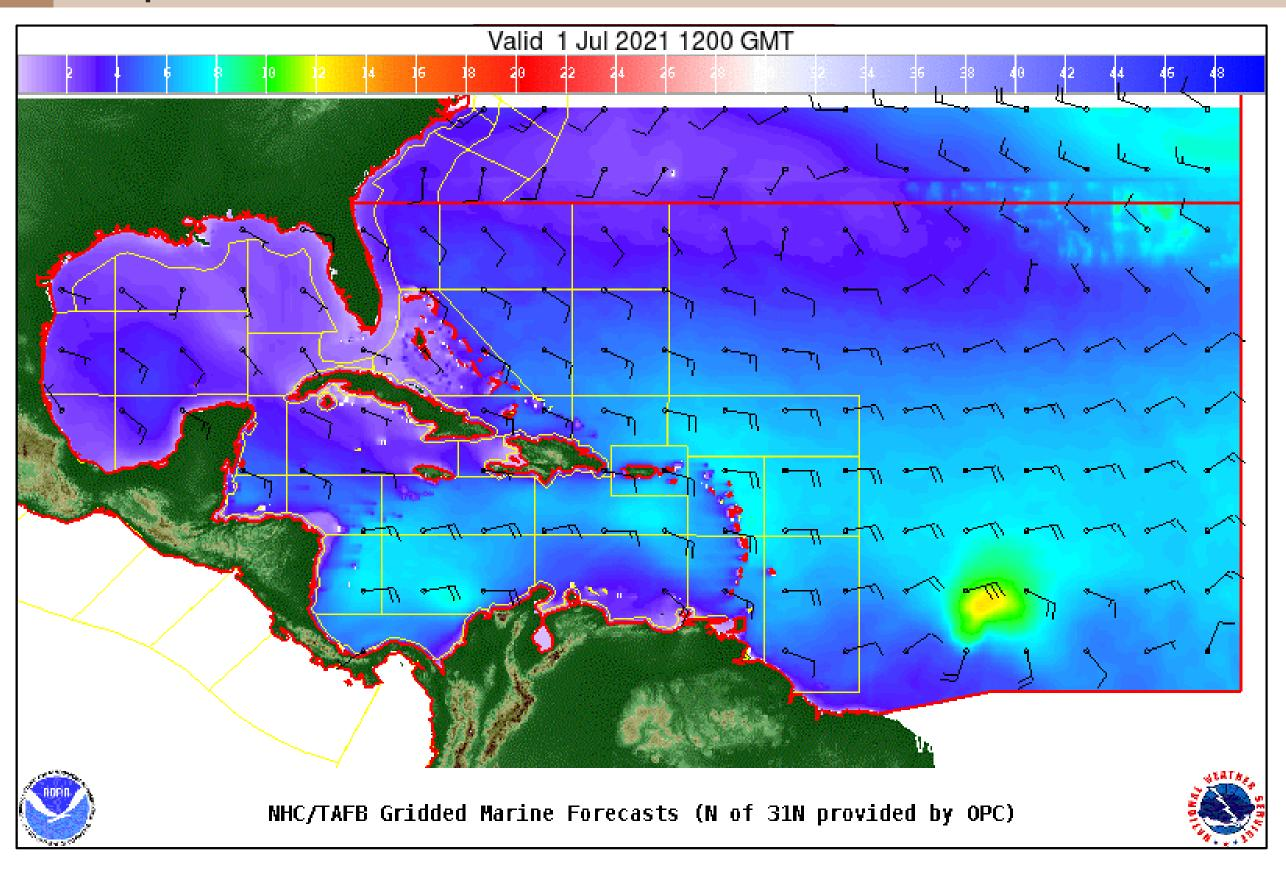
Tropical Storm Elsa



- Puerto Rico/USVI: Fri evening
- South Florida: Sun evening
- The earliest reasonable time of arrival of Tropical Storm Force Winds (34kt to 63 kt) for this cyclone based off the current track and wind radii.
- Clear or dark green are the lowest chances of 0-30%.
- Yellow to orange is 31-70%
- Red through purple are the highest probabilities of 71%-100%
- See the color bar below the image for more details.

Tropical Analysis and Forecast Branch NWS National Hurricane Center

Tropical Storm Elsa



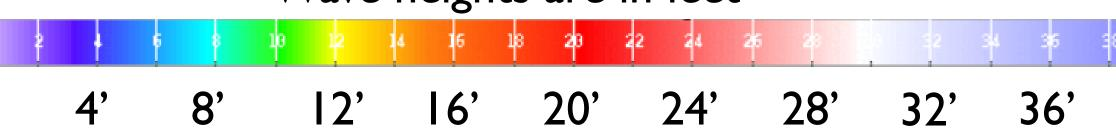
Current Conditions

2pm EDT, Thursday, July 1

Peak Winds: 40 kt

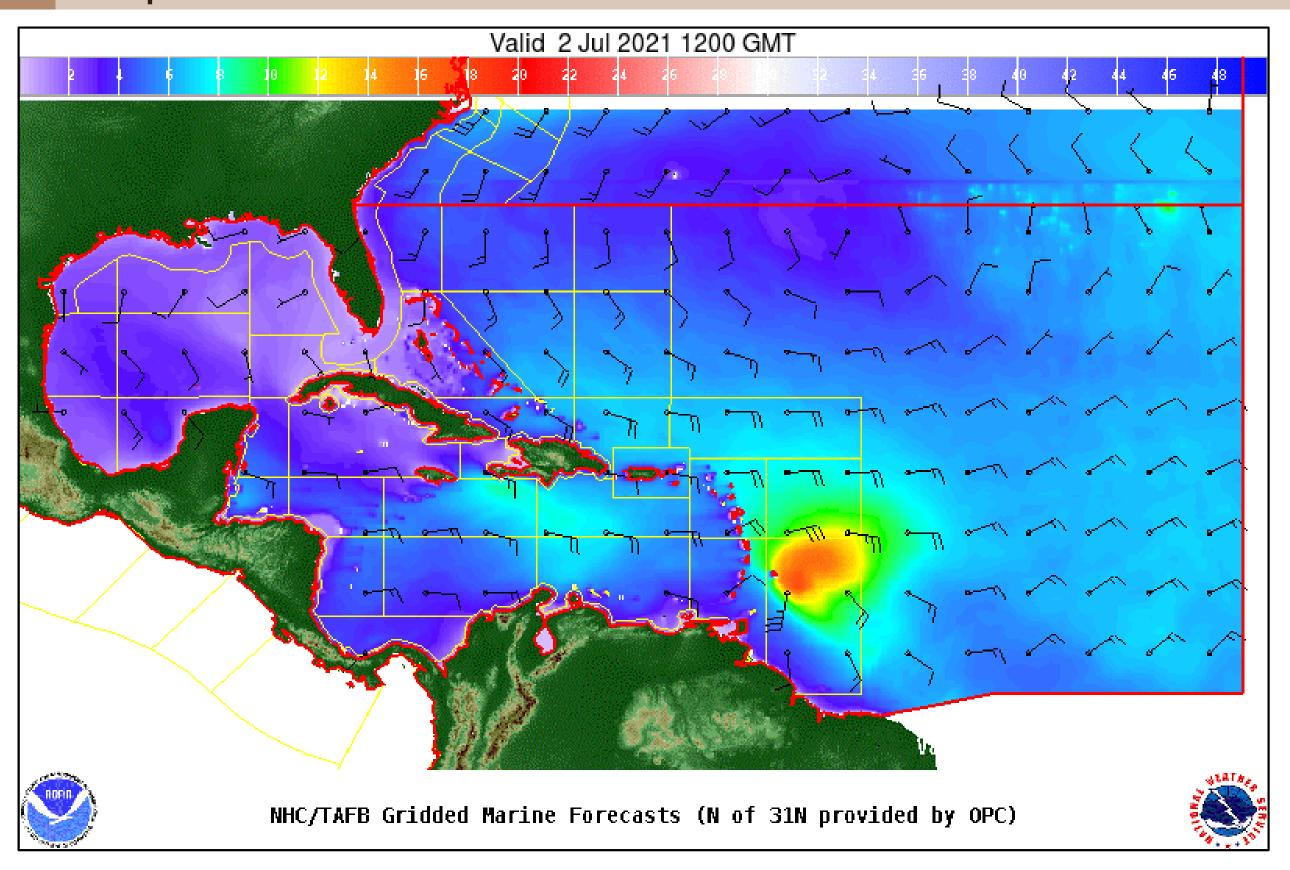
Peak Seas: 16 ft

Wave heights are in feet



Tropical Analysis and Forecast Branch NWS National Hurricane Center

Tropical Storm Elsa



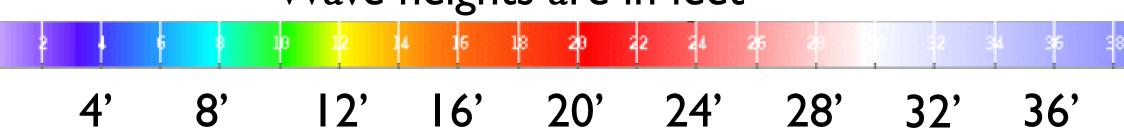
24 Hour Forecast

2pm EDT, Friday, July 2

Peak Winds: 45 kt

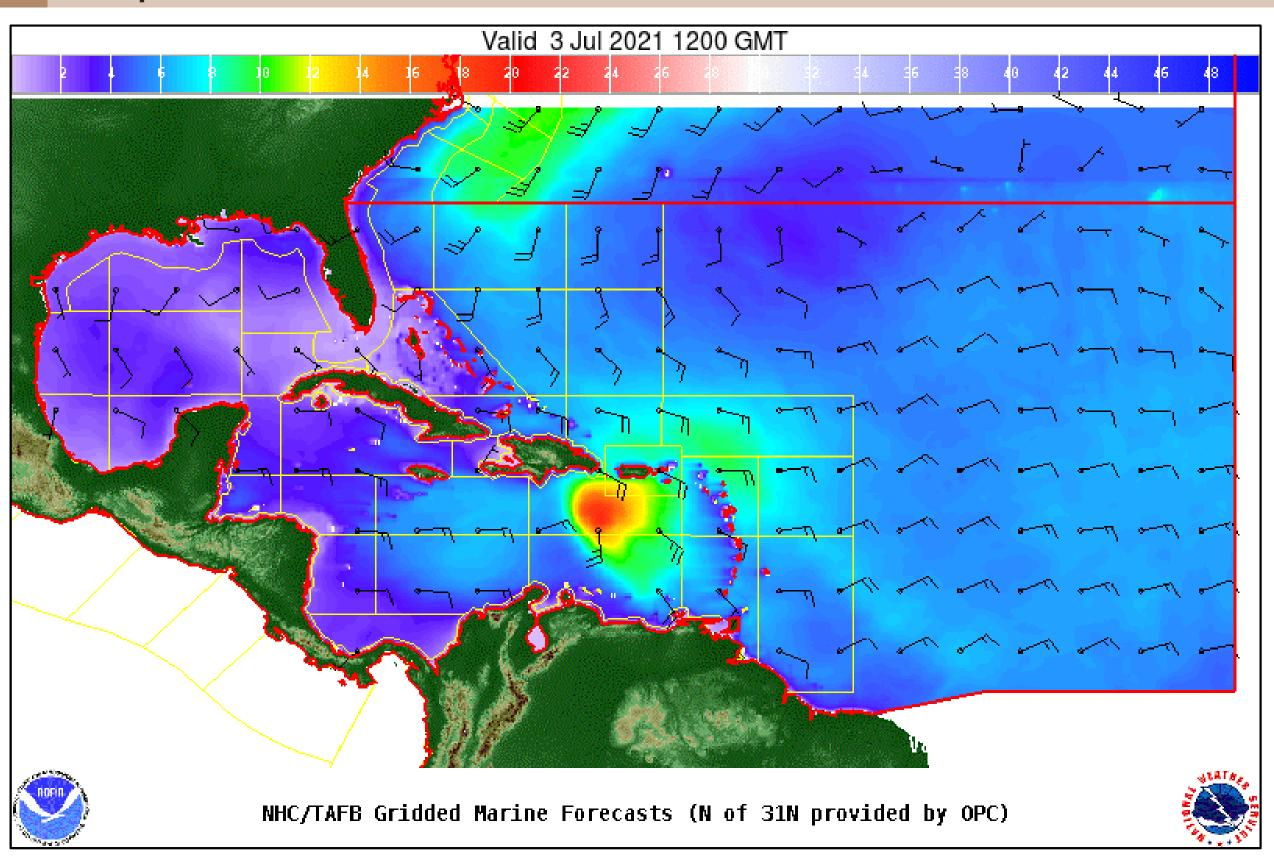
Peak Seas: 20 ft

Wave heights are in feet



Tropical Analysis and Forecast Branch NWS National Hurricane Center

Tropical Storm Elsa




48 Hour Forecast

2pm EDT, Saturday, July 3

Peak Winds: 50 kt

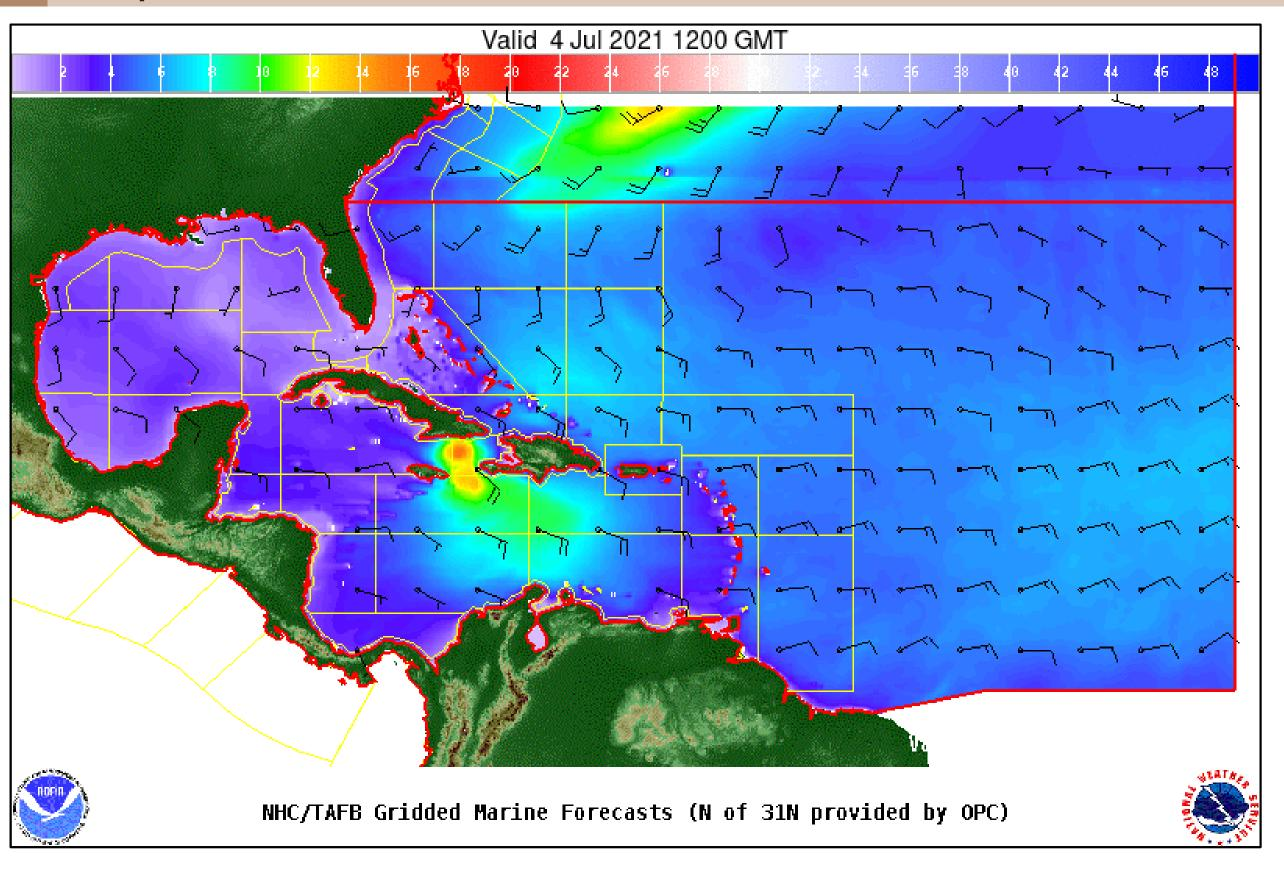
Peak Seas: 22 ft

Wave heights are in feet



Tropical Analysis and Forecast Branch NWS National Hurricane Center

Tropical Storm Elsa



72 Hour Forecast

2pm EDT, Sunday, July 4

Peak Winds: 45 kt

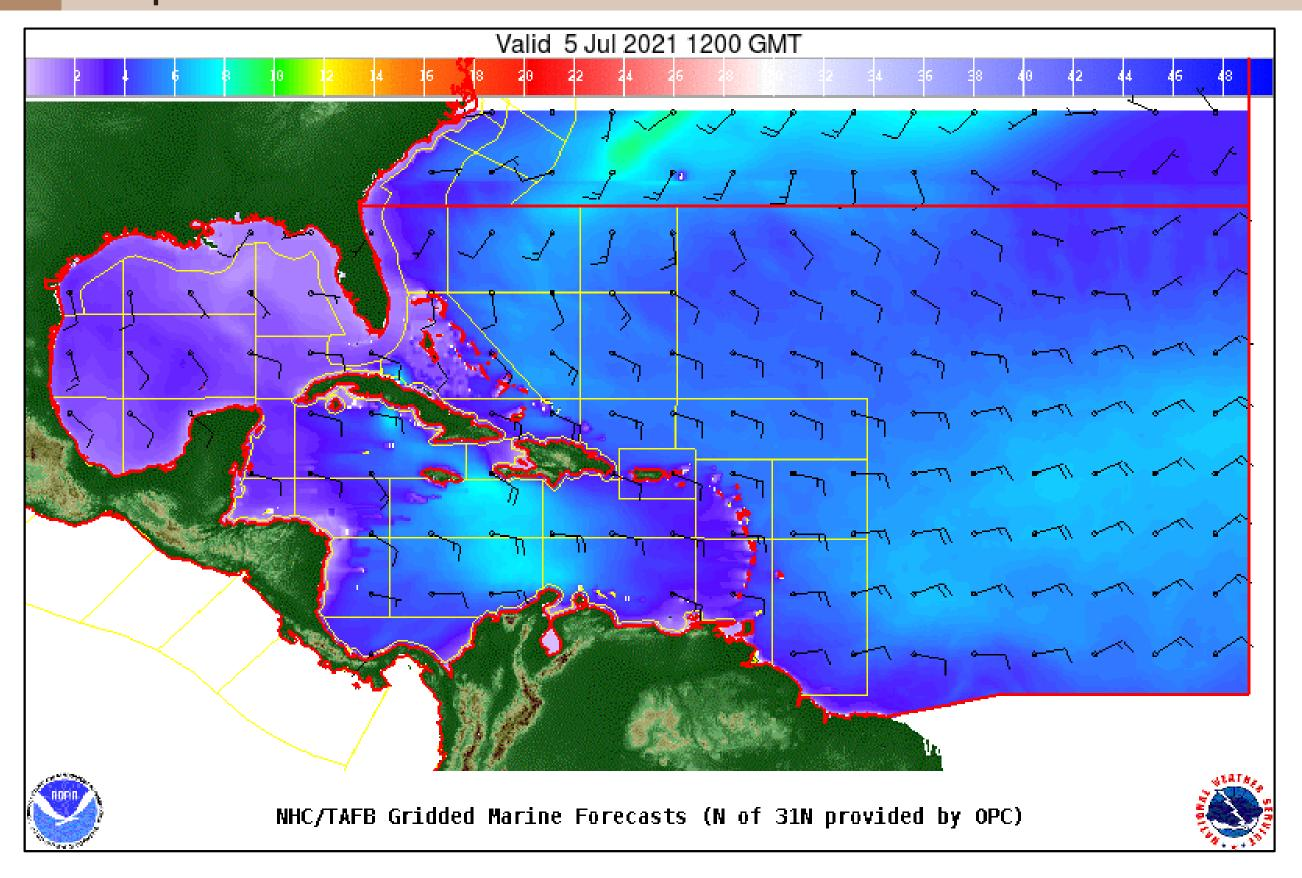
Peak Seas: 15 ft

Wave heights are in feet



Tropical Analysis and Forecast Branch NWS National Hurricane Center

Tropical Storm Elsa



96 Hour Forecast

2pm EDT, Monday, July 5

Peak Winds: 50 ft

Peak Seas: 10 ft

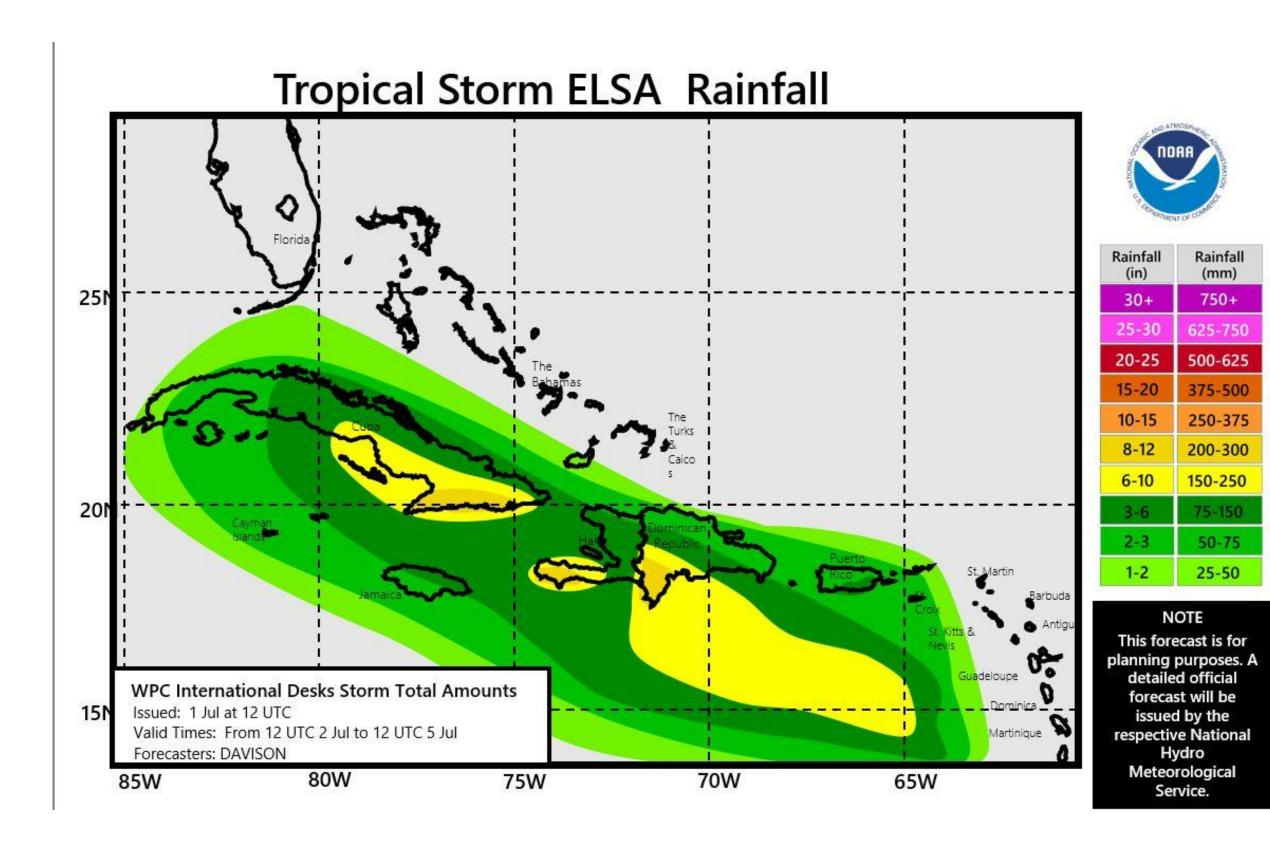
Wave heights are in feet

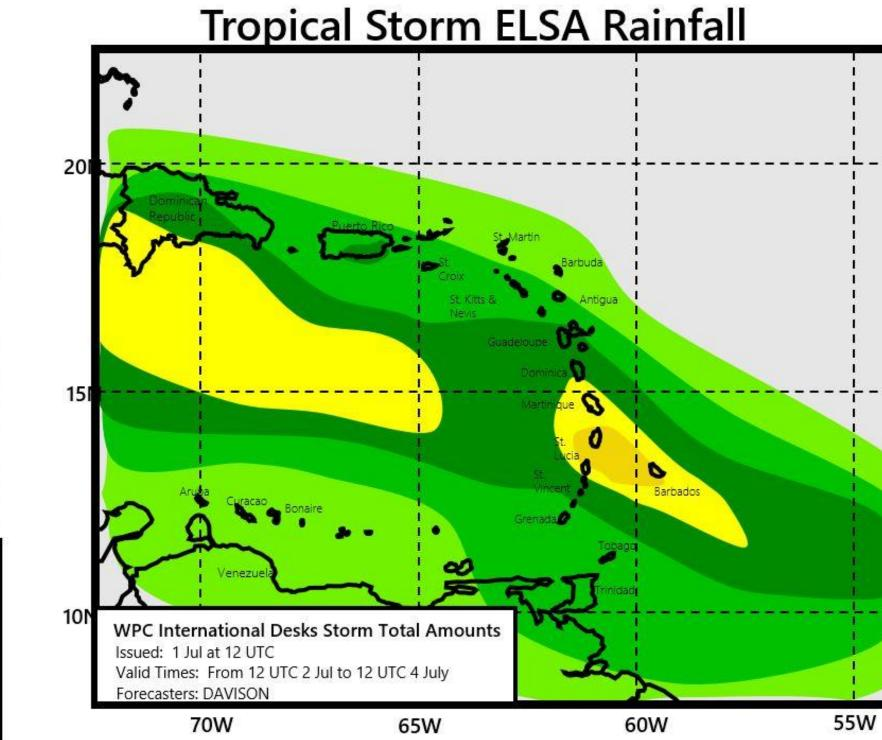


Expected Storm Total Rainfall and Chance of Rainfall Flooding

Tropical Analysis and Forecast Branch NWS National Hurricane Center

Tropicages or om Elst WS Weather Predication Center







respective Nationa

Hydro

7/1/2021 4:16 PM

Tropical Storm Elsa

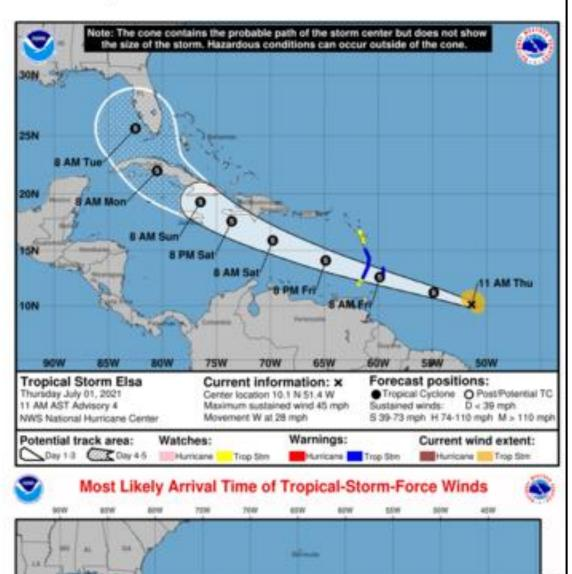


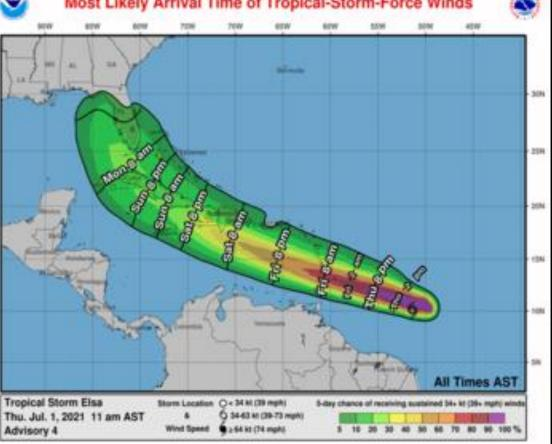
Tropical Analysis and Forecast Branch NWS National Hurricane Center



Key Messages for Tropical Storm Elsa Advisory 4: 11:00 AM AST Thu Jul 01, 2021

- Tropical storm conditions are expected beginning early Friday in portions of the Windward and southern Leeward Islands.
- Heavy rainfall from Elsa will move quickly across the Windward and southern Leeward Islands, including Barbados, on Friday, with outer rain bands impacting Puerto Rico Friday into Saturday. Isolated flash flooding and mudslides are possible.
- 3. There is a risk of wind and rainfall impacts in portions of Hispaniola, Cuba, the Turks and Caicos and the Bahamas through early next week. Interests in these areas should monitor Elsa's progress and updates to the forecast.
- 4. There is a risk of storm surge, wind, and rainfall impacts in the Florida Keys and portions of the southern Florida Peninsula early next week. However, the forecast uncertainty remains larger than usual due to Elsa's potential interaction with the Greater Antilles this weekend. Interests in Florida should monitor Elsa's progress and updates to the forecast.





For more information go to hurricanes.gov

Marine Key Messages:

- Seas will build to 20 ft by Fri as Elsa reaches the Windward Islands
- Seas reset in the Caribbean, reaching 22 ft by Saturday near the Mona Passage

IMPACTS FOR D7 (through next 5 days)

Winds – Low

Storm Surge – Low

Rainfall/Flash Flooding - Moderate

Tornadoes – None

Waves - Moderate



TROPICAL STORM ELSA BRIEFING

You can contact the Tropical Analysis and Forecast Branch at 305-229-4424

The Next Briefing Will Be: Friday, 8:00 AM EDT

You can always find get the latest graphics and information for this storm at www.hurricanes.gov