IMPACTS FOR D7 (through next 5 days)

Winds - Medium

Storm Surge – Low

Rainfall/Flash Flooding - High

Tornadoes – Low

Waves - Medium

POTENTIAL TROPICAL CYCLONE ONE BRIEFING



9:00 AM EDT

Saturday, June 4, 2022


Prepared by:

Stephen Konarik

Tropical Analysis and Forecast Branch

NWS National Hurricane Center





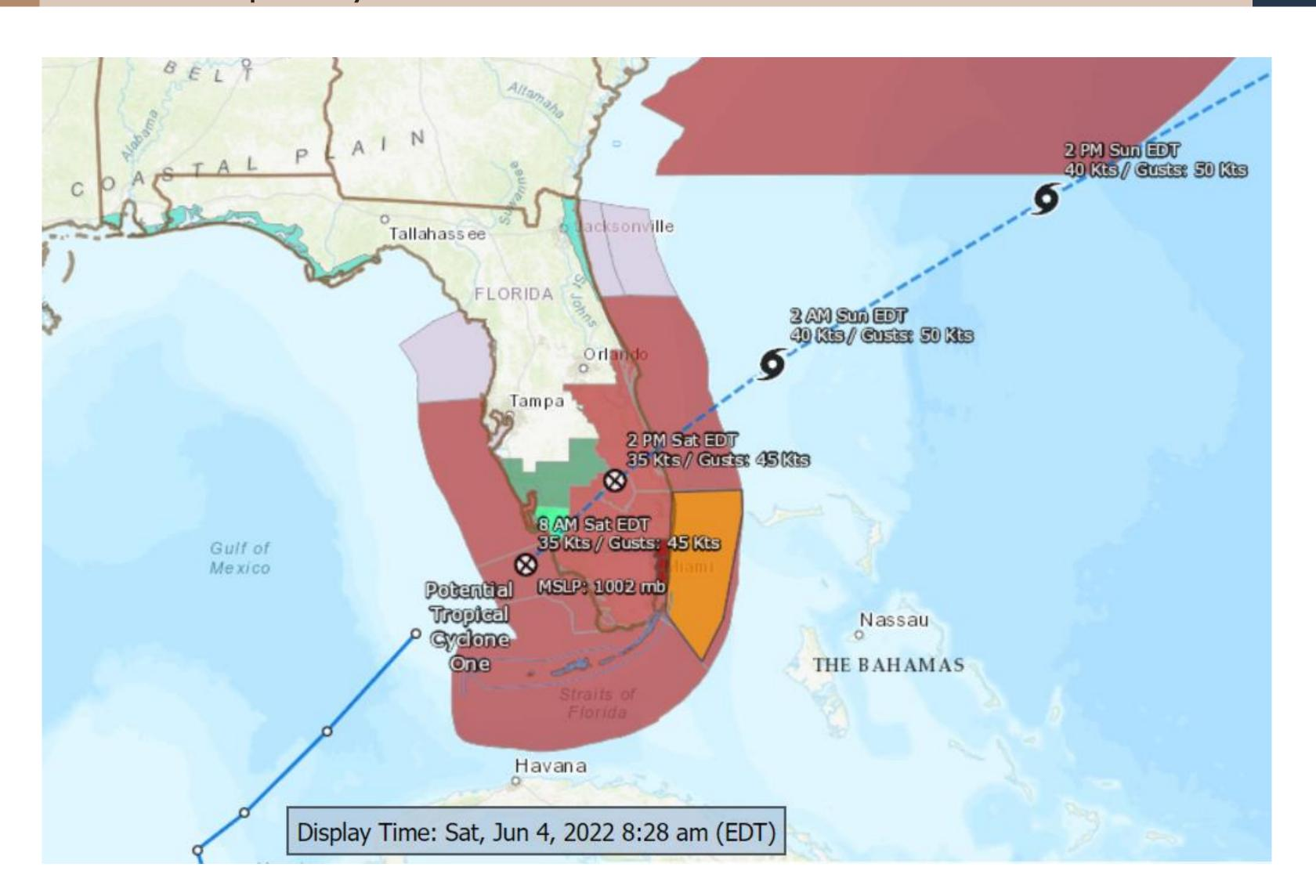
HEAVY RAIN AND FLOODING OVER SOUTH FLORIDA

SUMMARY AS OF 8 AM EDT

- LOCATION...26.0N 82.2W
- ABOUT 70 KM SSW OF FT. MYERS FLORIDA
- MAXIMUM SUSTAINED WINDS 35 KT
- PRESENT MOVEMENT...NE at 16 KT
- PEAK SEAS: 12 FT

Tropical Analysis and Forecast Branch NWS National Hurricane Center

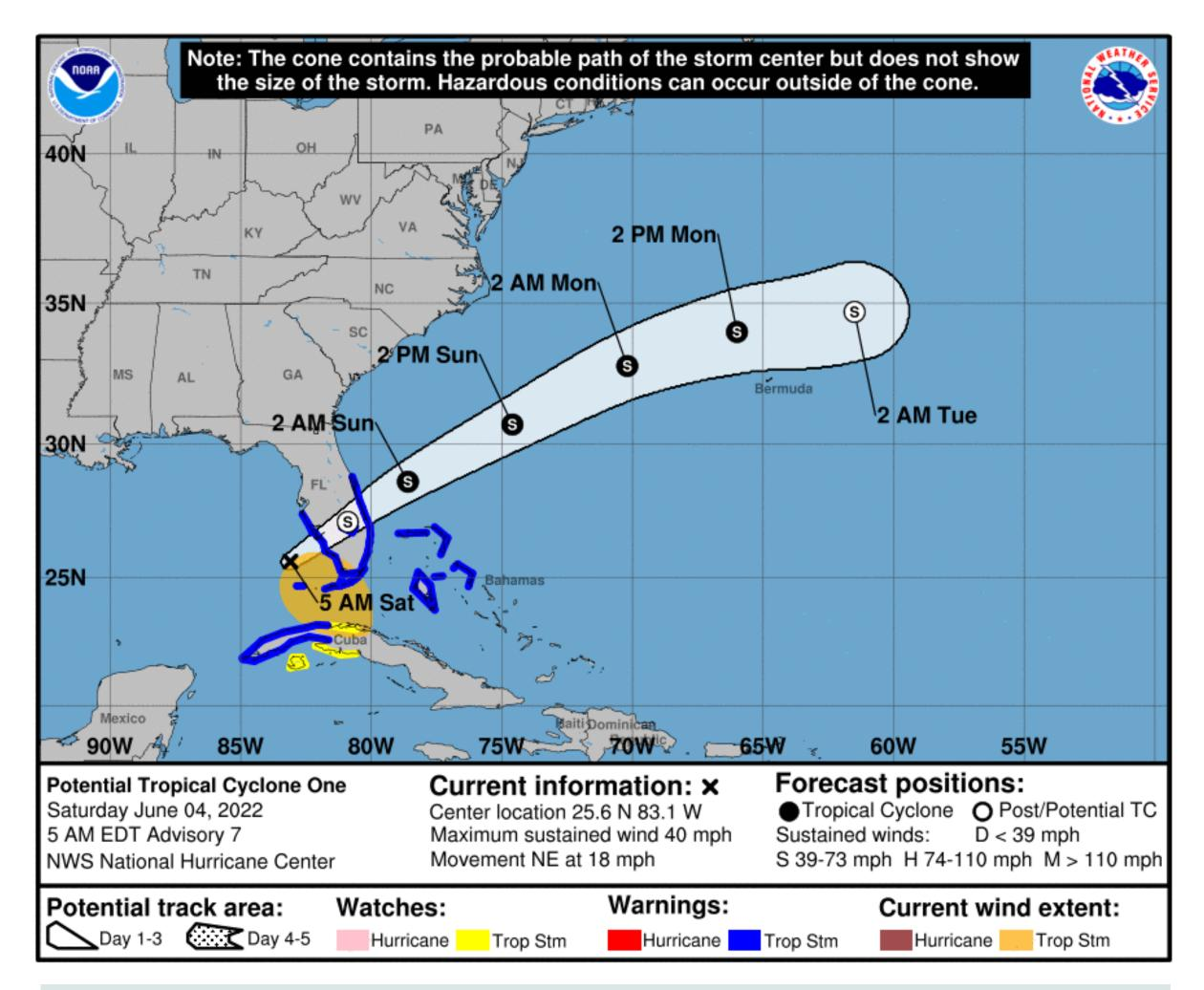
Potential Tropical Cyclone One





Tropical Analysis and Forecast Branch NWS National Hurricane Center

Potential Tropical Cyclone One

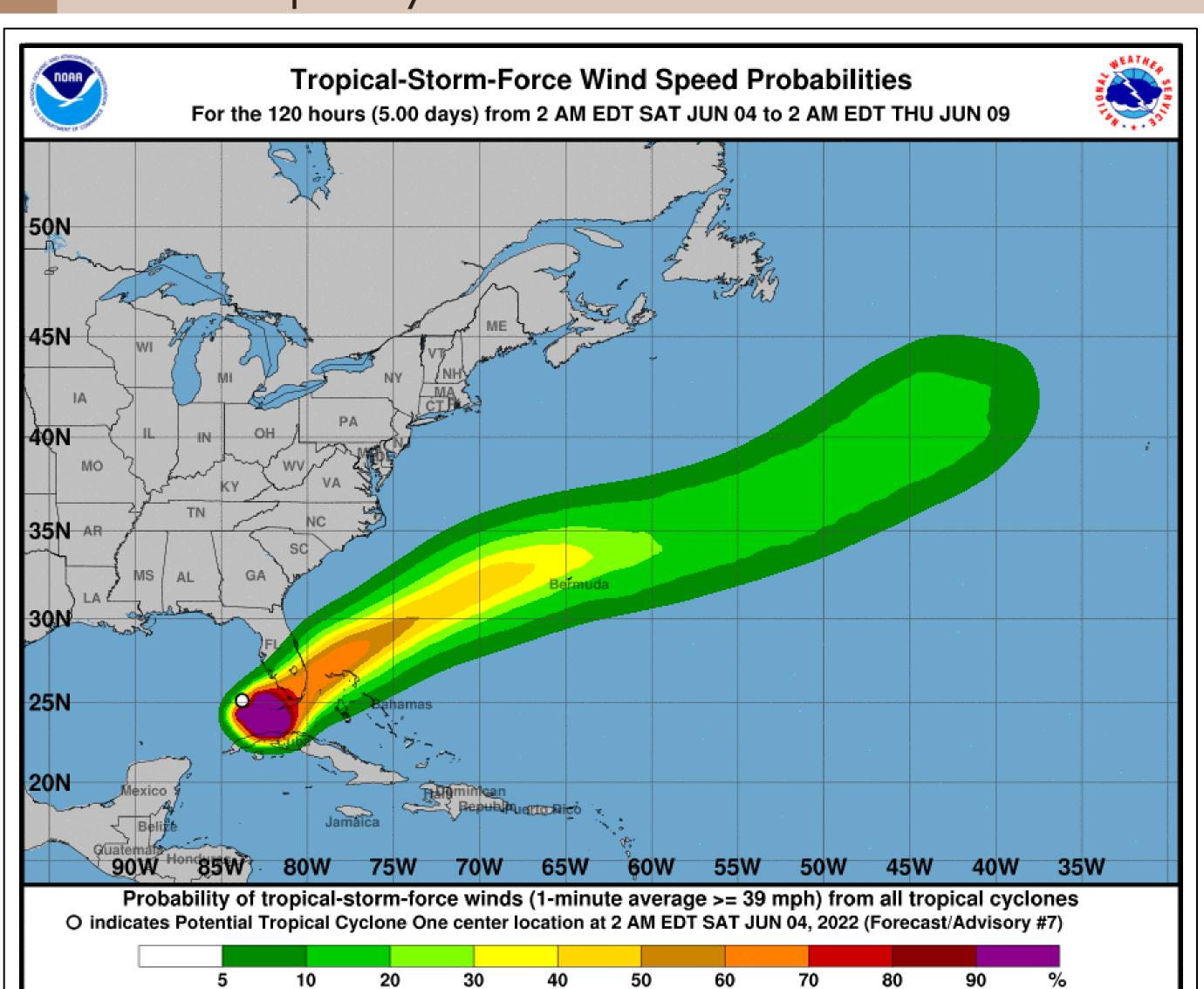


NOTE: Do not focus on the exact track. Impacts can occur well outside the area enclosed by the cone.

- EXPECTED TO BECOME TROPICAL STORM LATER TODAY OVER ATLANTIC WATERS
- VERY HEAVY RAIN AND FLOODING THREAT THROUGH THIS AFTERNOON SOUTH FLORIDA
- GALE FORCE WINDS INCREASING
 OVER ATLANTIC WATERS

T.S. Wind Speed Probabilities

Potential Tropical Cyclone One

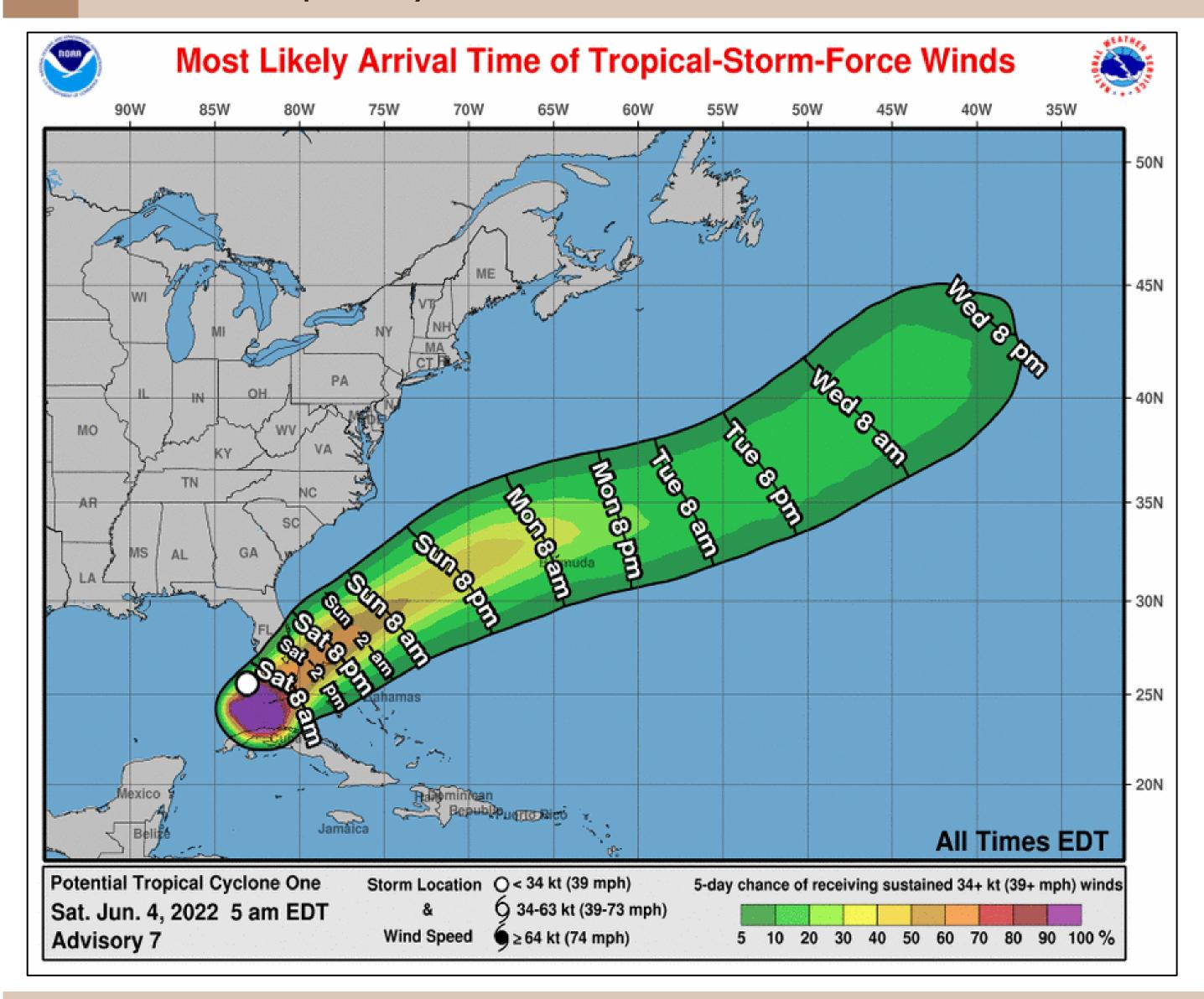




- Fort Myers 20%
- Naples 60%
- Key West 90%
- Marathon 90%
- Miami 70%
- Fort Lauderdale 70%
- West Palm Beach 70%
- Fort Pierce 40%

Tropical Analysis and Forecast Branch NWS National Hurricane Center

Potential Tropical Cyclone One



TIME OF ARRIVAL

Southwest Florida: ONGOING

Florida Keys: ONGOING

Florida Atlantic coast: Before noon

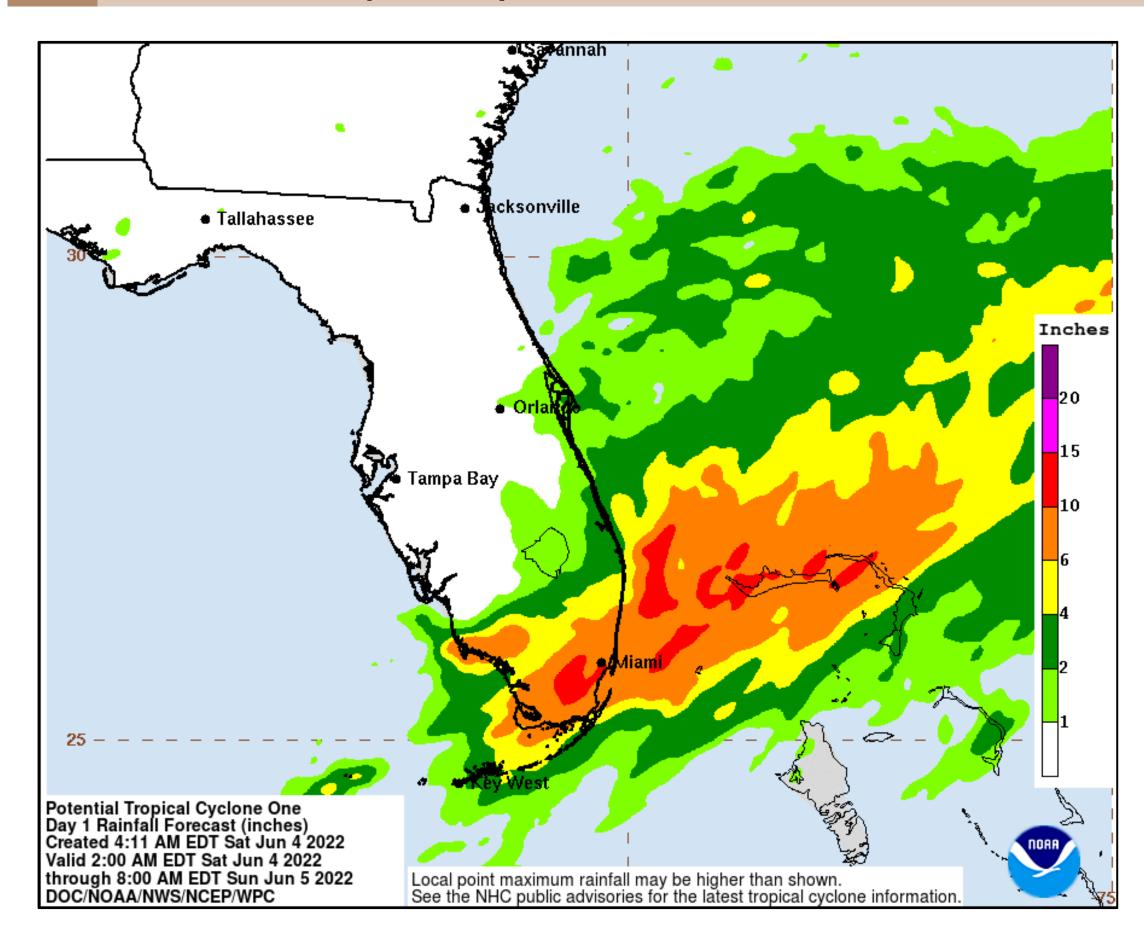
TIME OF DEPARTURE

- Southwest Florida: by 3 pm
- Florida Keys: by 5 pm
- Florida Atlantic coast: by 8 pm

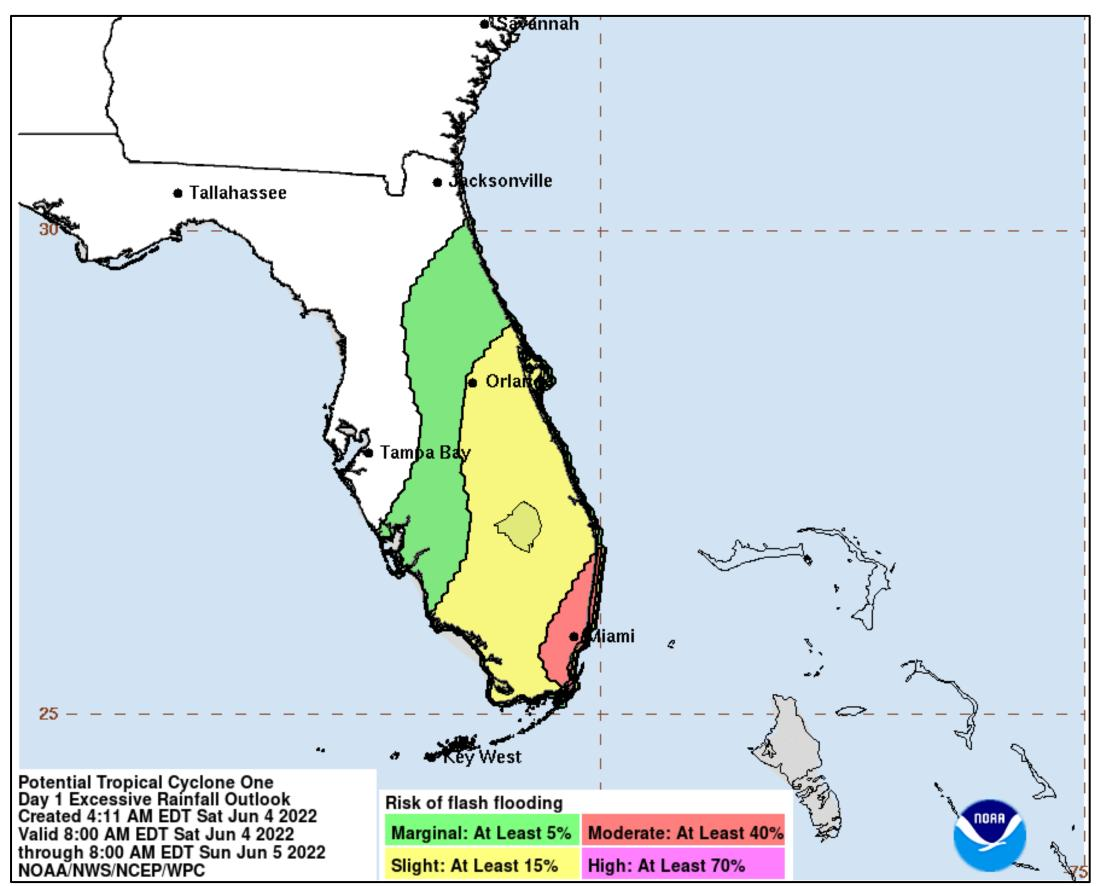
Expected Storm Total Rainfall and Chance of Rainfall Flooding

Tropical Analysis and Forecast Branch NWS National Hurricane Center

Potential Tropical Cyclone One



Total rainfall in inches during the time span stated on the map.

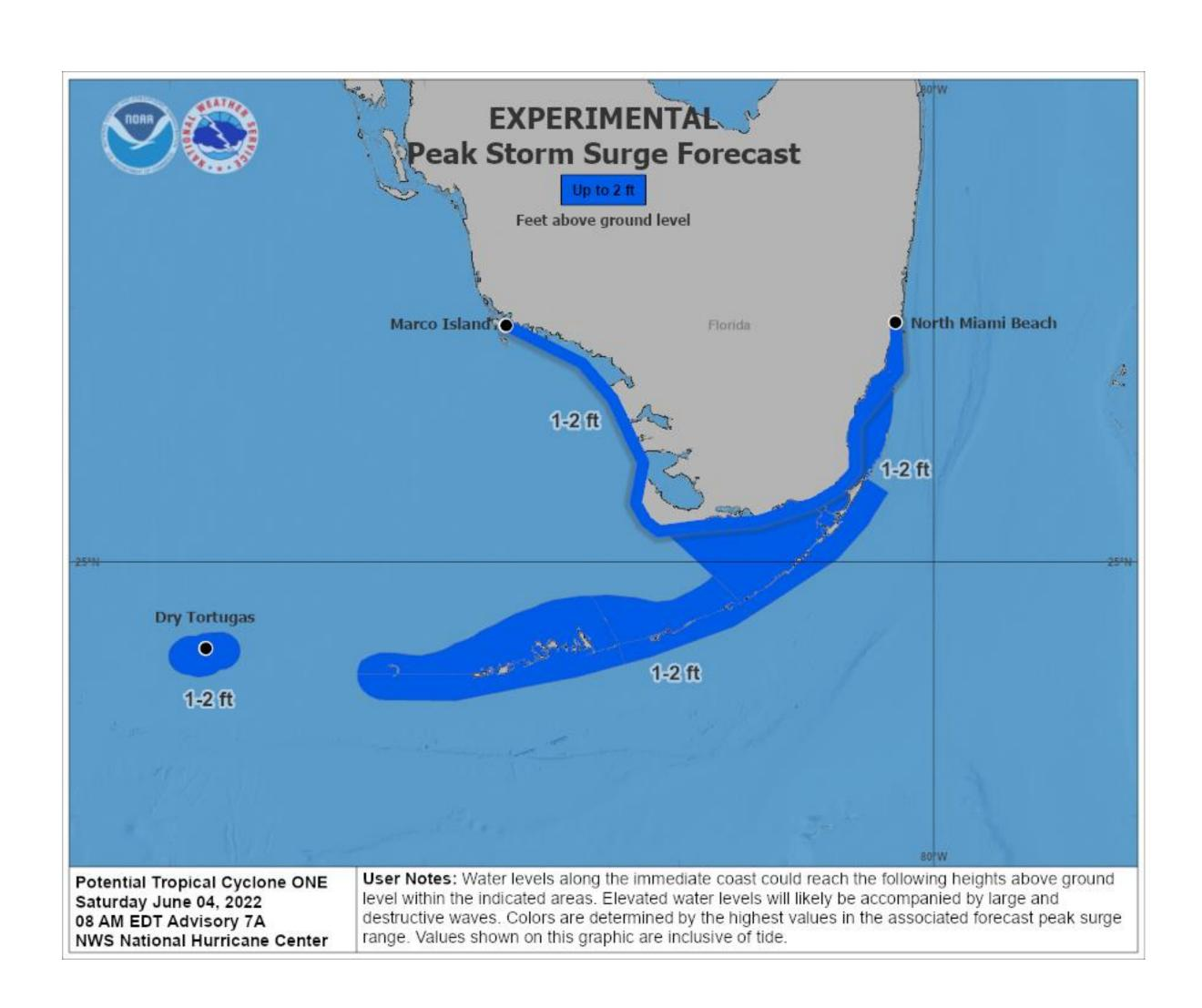


Risk of rainfall exceeding flash flood guidance within 25 miles of a point

HIGH: > 50% SLGT: 10%-20%

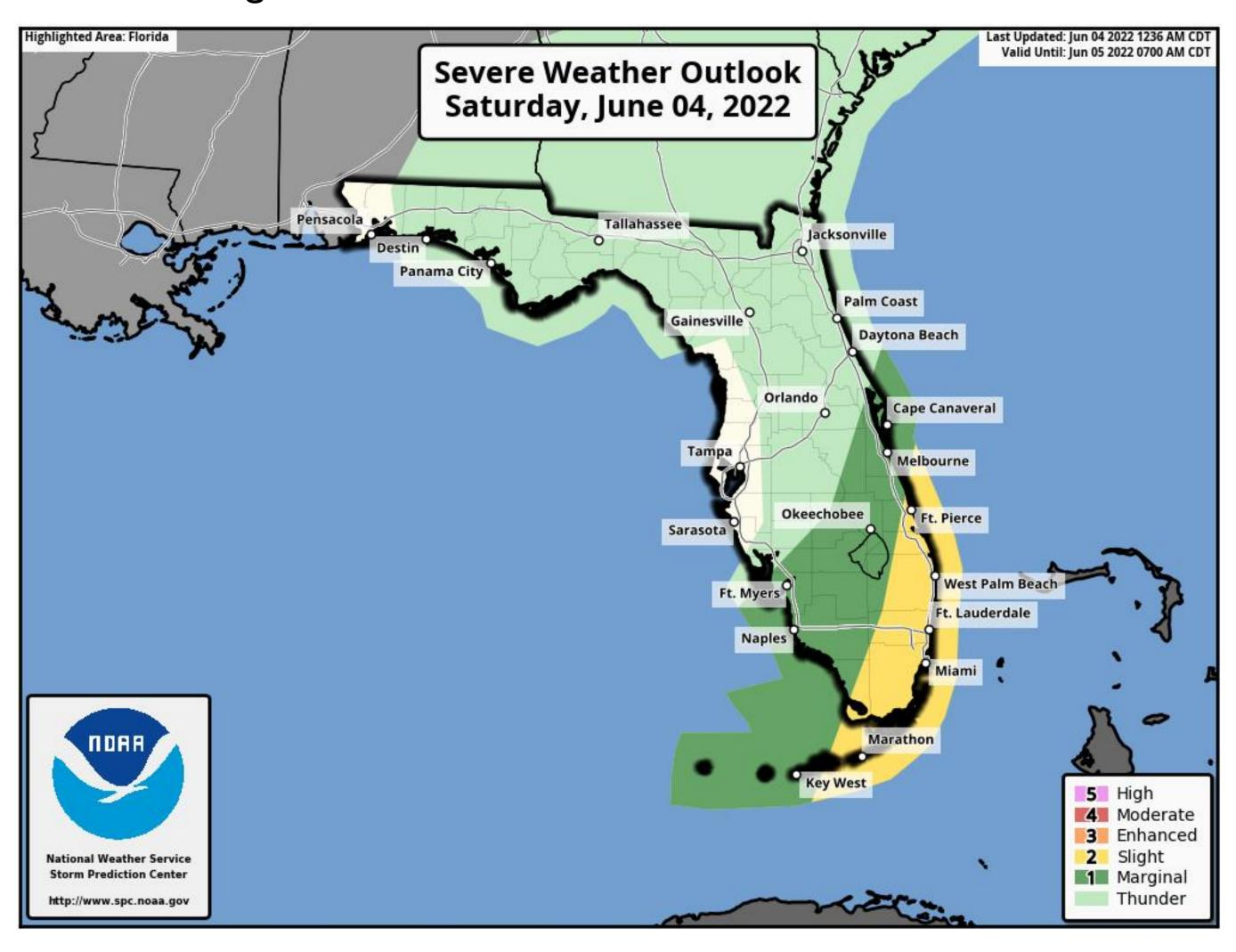
MDT: 20%-50% MRGL: 5%-10%

Refer to map legend for Valid Time



- No Storm Surge Warning
- I to 2 ft Surge Possible

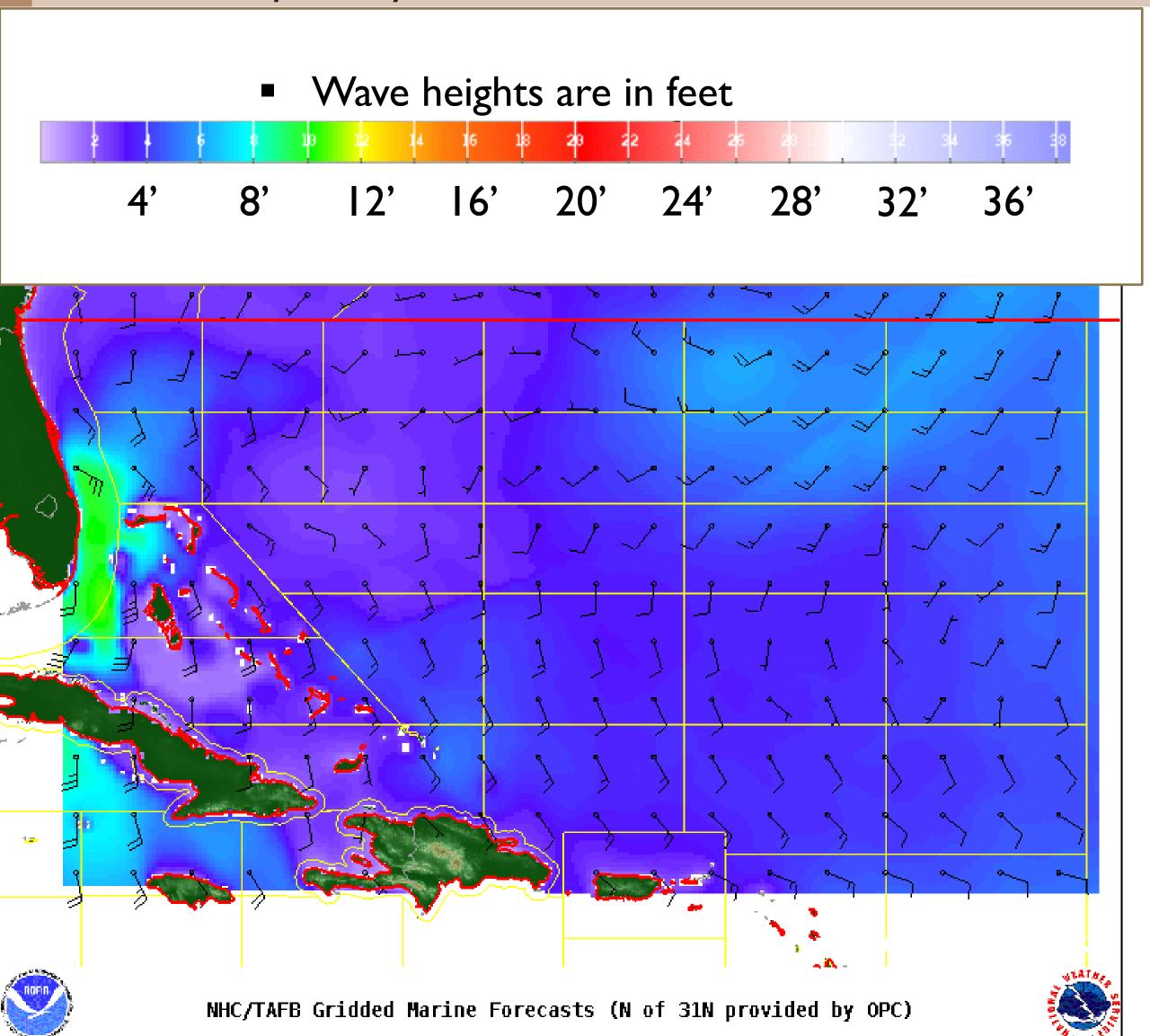
Image from NWS Storm Prediction Center



Wind And Waves

Potential Tropical Cyclone One





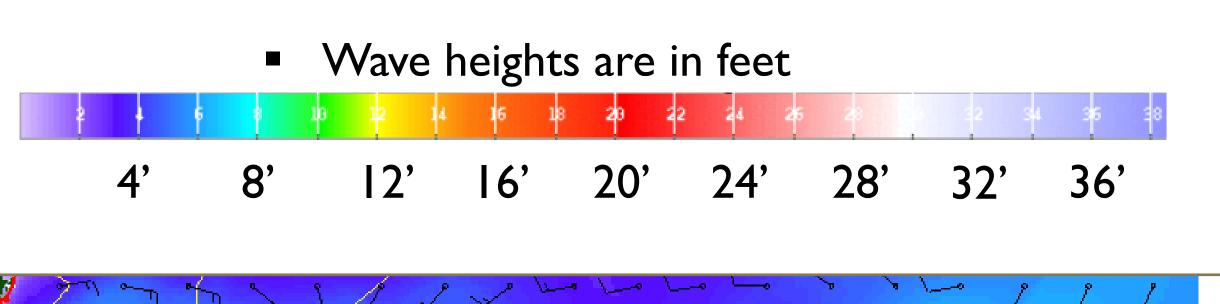
CURRENT CONDITIONS
8 AM SATURDAY
PEAK WINDS: 35 KT

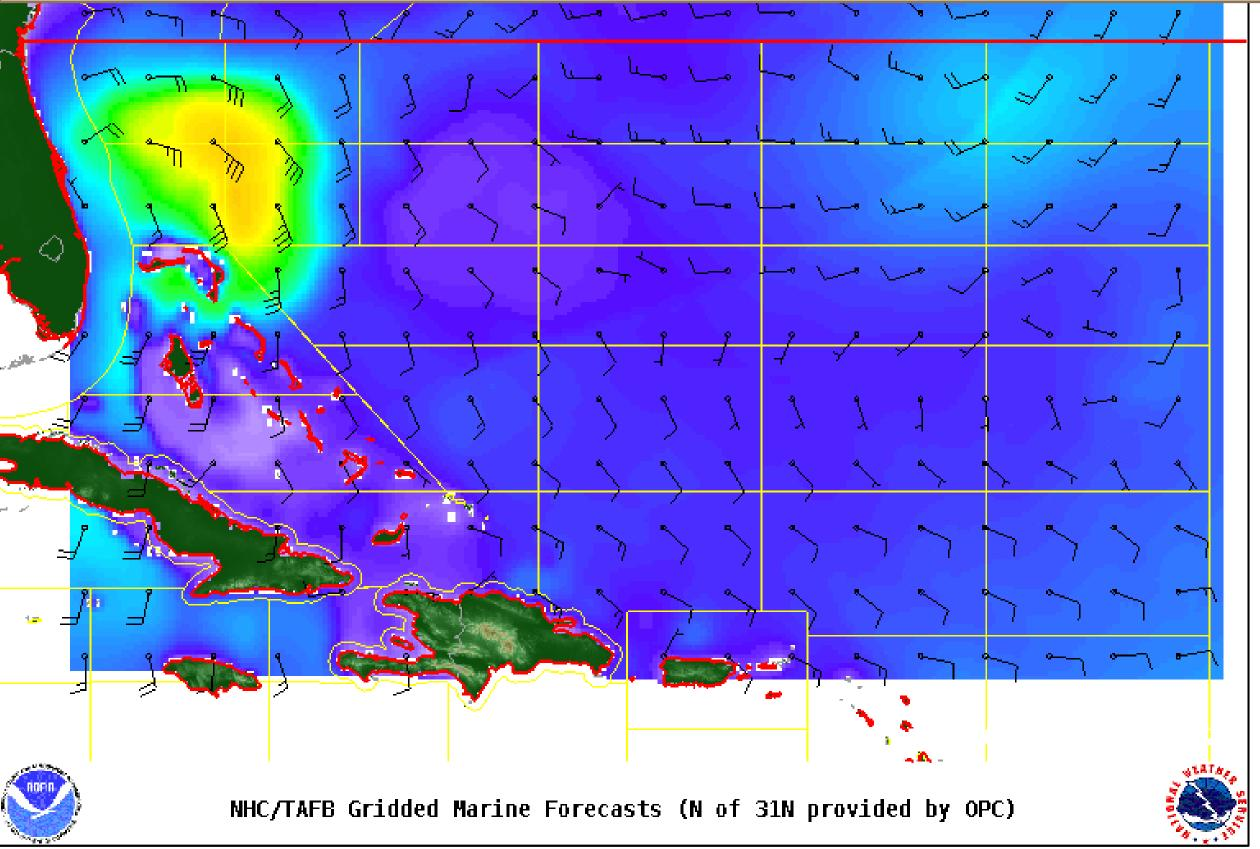
PEAK SEAS: 12 FT

Wind And Waves

Tropical Analysis and Forecast Branch NWS National Hurricane Center

Potential Tropical Cyclone One





8 PM SATURDAY

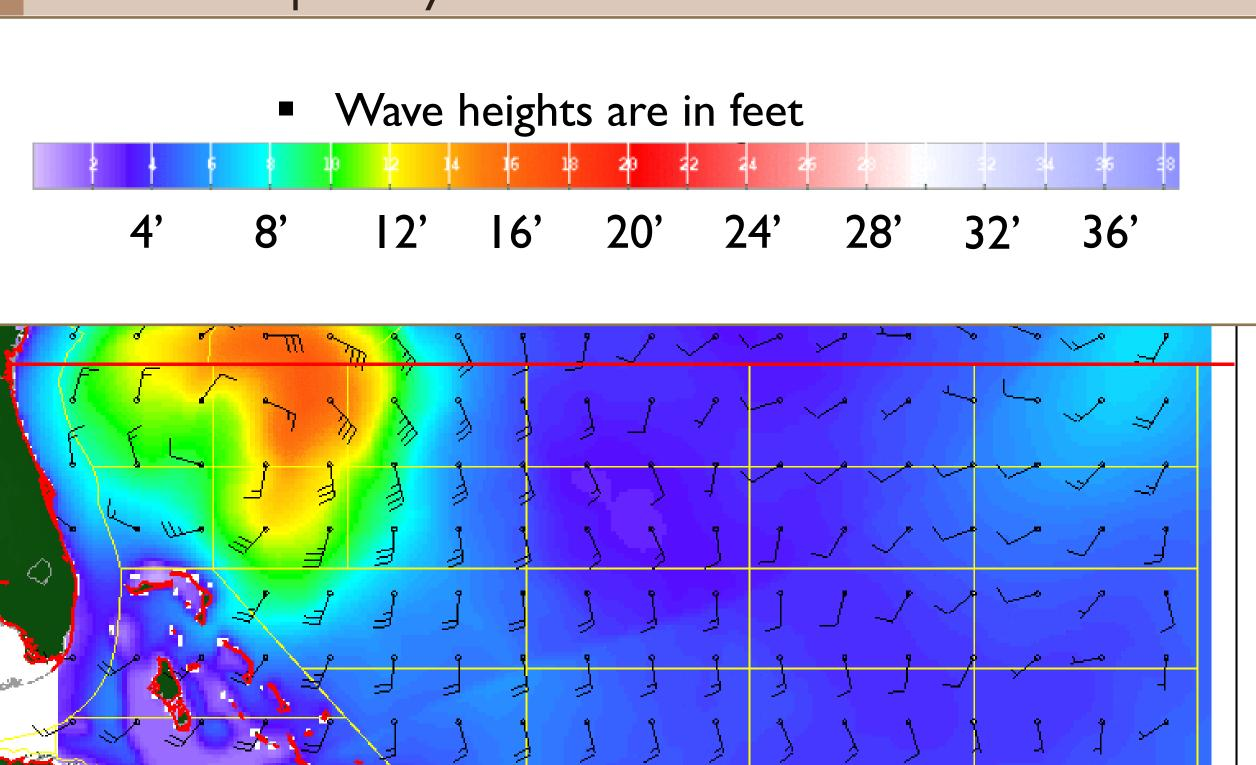
PEAK WINDS: 35 KT

PEAK SEAS: 15 FT

Wind And Waves

Tropical Analysis and Forecast Branch NWS National Hurricane Center

Potential Tropical Cyclone One



NHC/TAFB Gridded Marine Forecasts (N of 31N provided by OPC)

8 AM SUNDAY

PEAK WINDS: 35 KT

PEAK SEAS: 18 FT





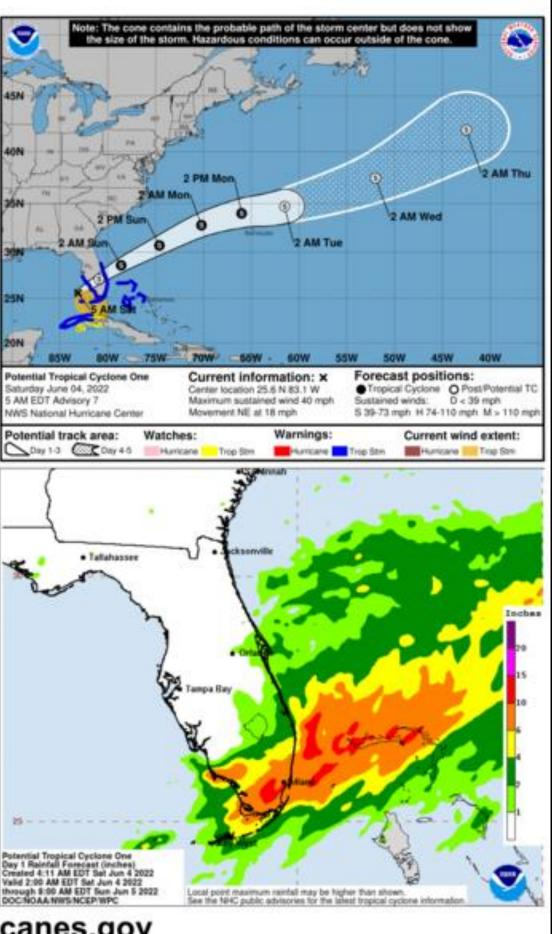
Key Messages for Potential Tropical Cyclone One

Advisory 7: 5:00 AM EDT Sat Jun 04, 2022

will continue to

1. Heavy rainfall will continue to affect portions of South Florida and the Keys as well as the northwestern Bahamas today. Considerable flash and urban flooding is expected across South Florida. Flash and urban flooding is possible across the Florida Keys and the northwestern Bahamas.

2. Tropical storm conditions are expected in the warning area in Florida today, mainly in squalls, and in the northwestern Bahamas by this afternoon.



Marine Key Messages:

- Gale Force Winds Atlantic waters into tonight
- Seas increasing over portions of Atlanti
 waters to 18 ft by tonight

IMPACTS FOR D7 (through next 5 days)

Winds – Medium

Storm Surge - Low

Rainfall/Flash Flooding - High

Tornadoes – Low

Waves - Medium

For more information go to hurricanes.gov



POTENTIAL TROPICAL CYCLONE ONE BRIEFING

You can contact the Tropical Analysis and Forecast Branch at 305-229-4424

You can always find get the latest graphics and information for this storm at www.hurricanes.gov