**IMPACTS FOR District 7** (through next 5 days) Winds – Medium **Storm Surge – Low** Rainfall/Flash Flooding – High **Tornadoes – Low** Waves - Medium

# POTENTIAL TROPICAL CYCLONE ONE BRIEFING

9:00 AM EDT Friday, June 3, 2022 NATIONAL Prepared by: Stephen Konarik CENTER MIAMI FLORIDA **Tropical Analysis and Forecast Branch** NWS National Hurricane Center

NHC\_TAFB

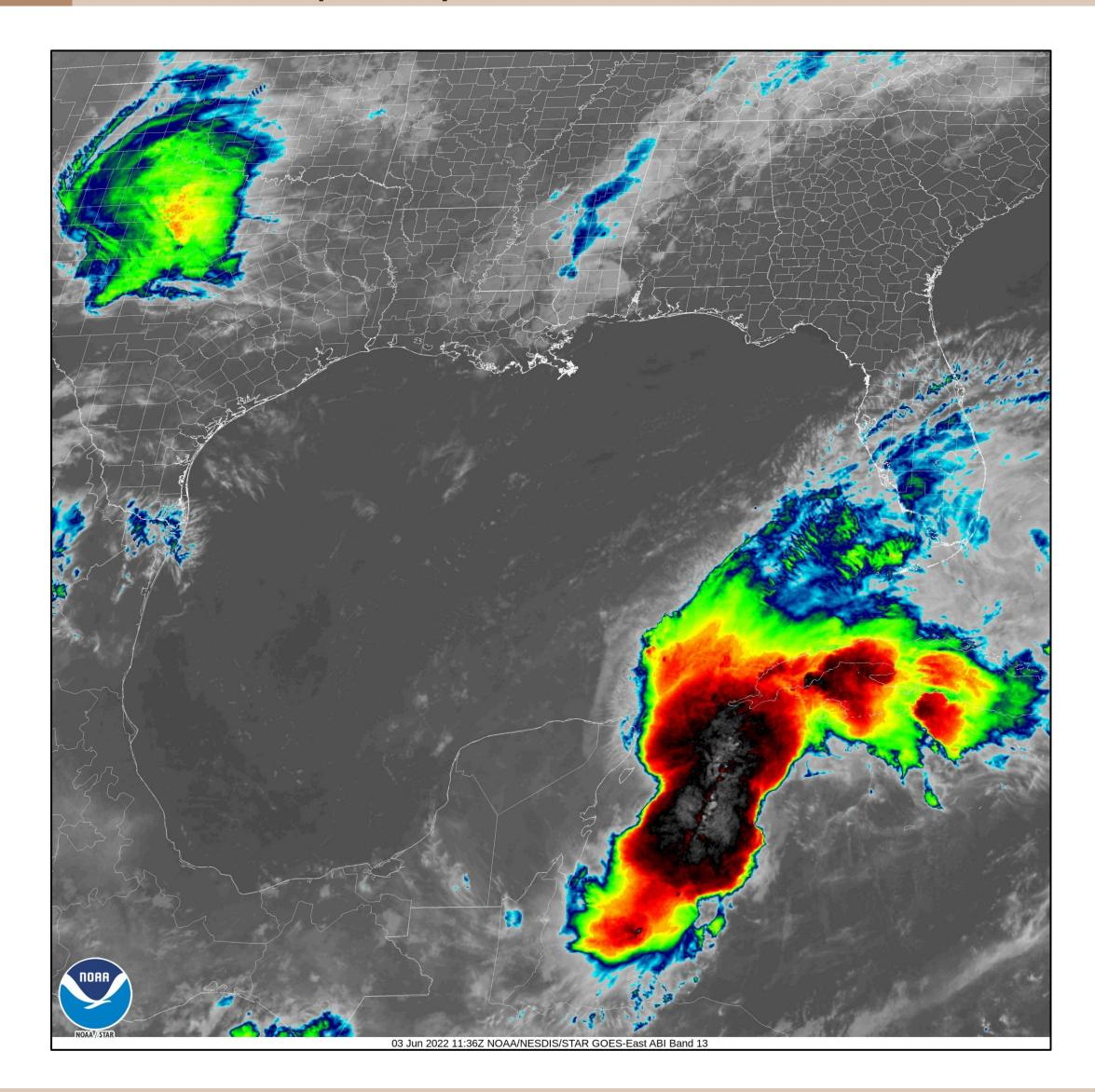






### Current Satellite View

#### Potential Tropical Cyclone One



6/3/2022 8:43 AM



... Very Heavy Rain and Flooding Expected over Florida Peninsula...

### Summary of 800 AM EDT...1200 **UTC...Information**

Location... 22.4N 86.8W About 675 NM SW of Ft Myers, FL Maximum Sustained Winds... 35 kt Present Movement... NE at 9 KT Peak Seas... 11 ft

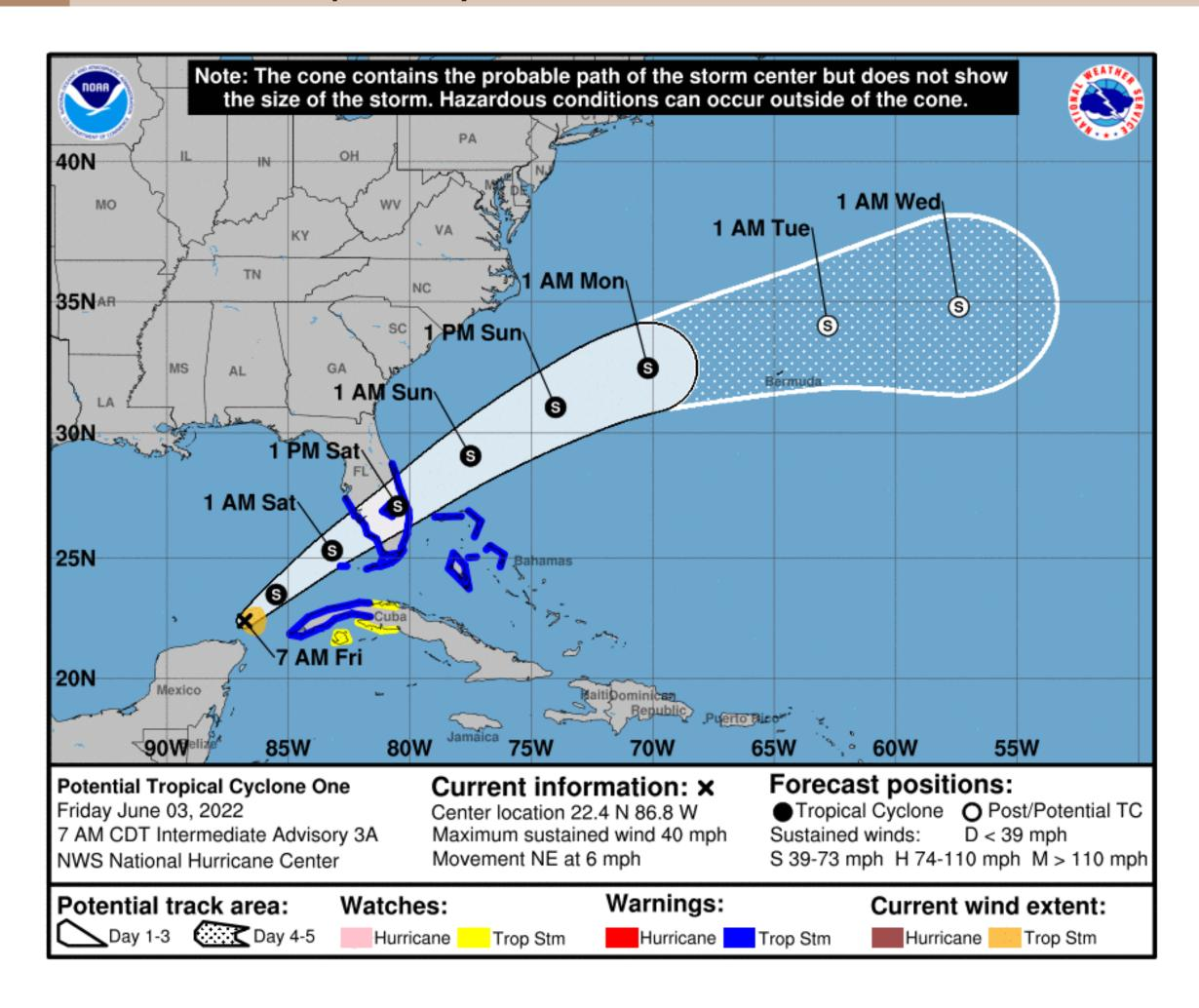






### Forecast Information

### Potential Tropical Cyclone One



**NOTE:** Do not focus on the exact track. Impacts can occur well outside the area enclosed by the cone.

6/3/2022 8:43 AM

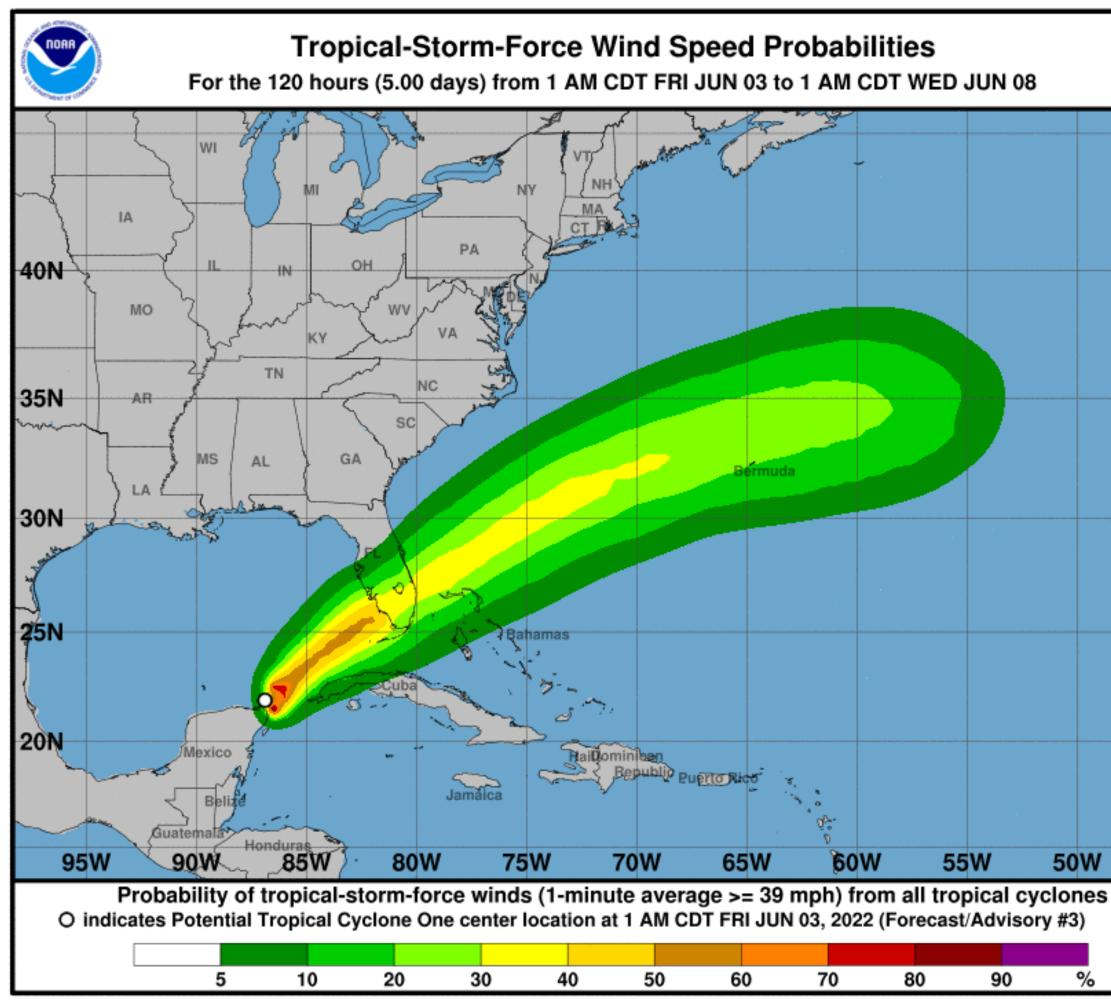


- Expected to become Tropical Storm later today
- Crossing Florida Peninsula Saturday
- Very Heavy Rain and Flooding Florida Peninsula later today through Saturday




## T.S. Wind Speed Probabilities

### Potential Tropical Cyclone One



6/3/2022 8:43 AM



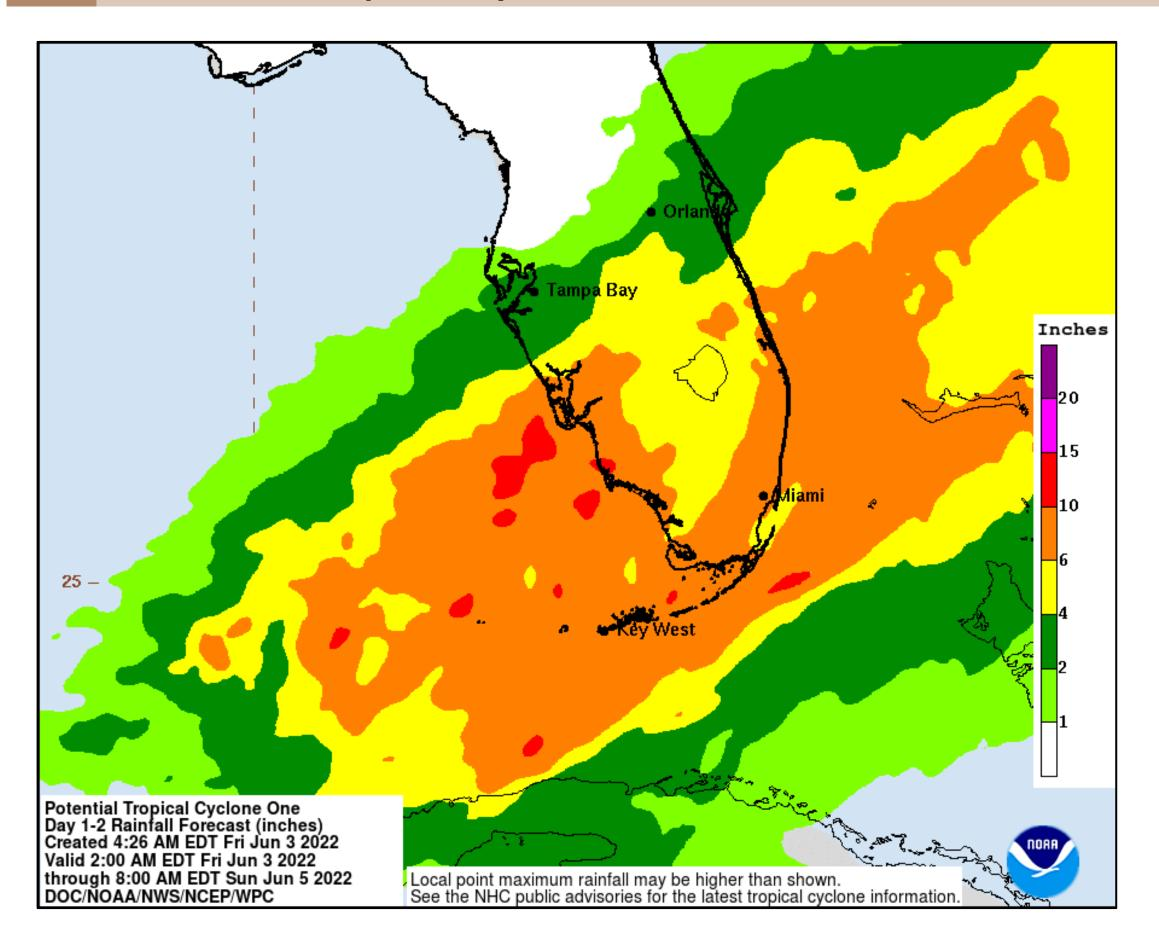


- Tampa 10%
- Ft Myers 30%
- Naples 40%
- Key West 30%
- Miami 30%
- Fort Lauderdale 30%
- West Palm Beach 30%
- Cape Canaveral 10%



### Expected Storm Total Rainfall and Chance of Rainfall Flooding

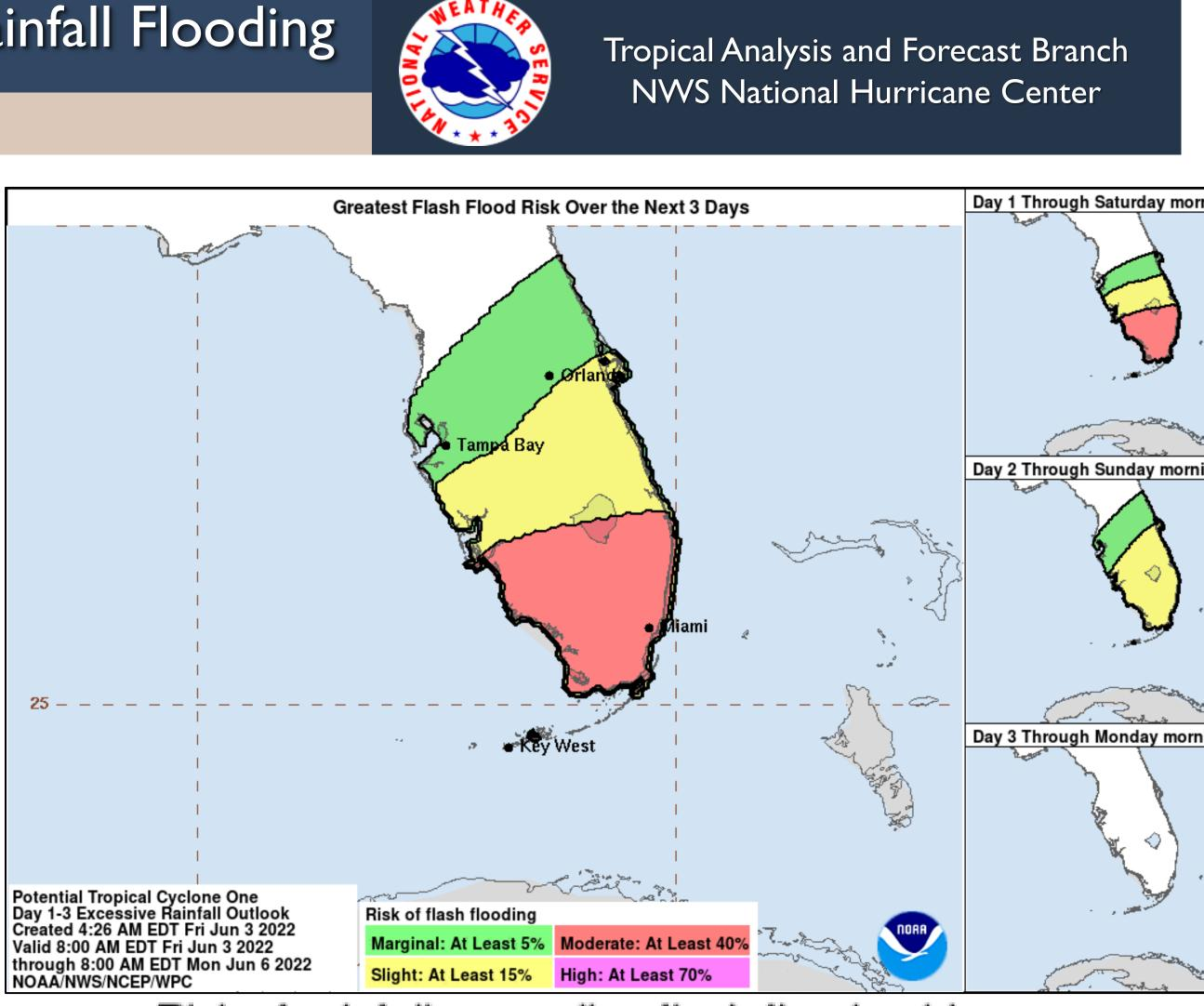
#### Potential Tropical Cyclone One



### Total rainfall in inches during the time span stated on the map.

6/3/2022 8:43 AM





Risk of rainfall exceeding flash flood guidance within 25 miles of a point

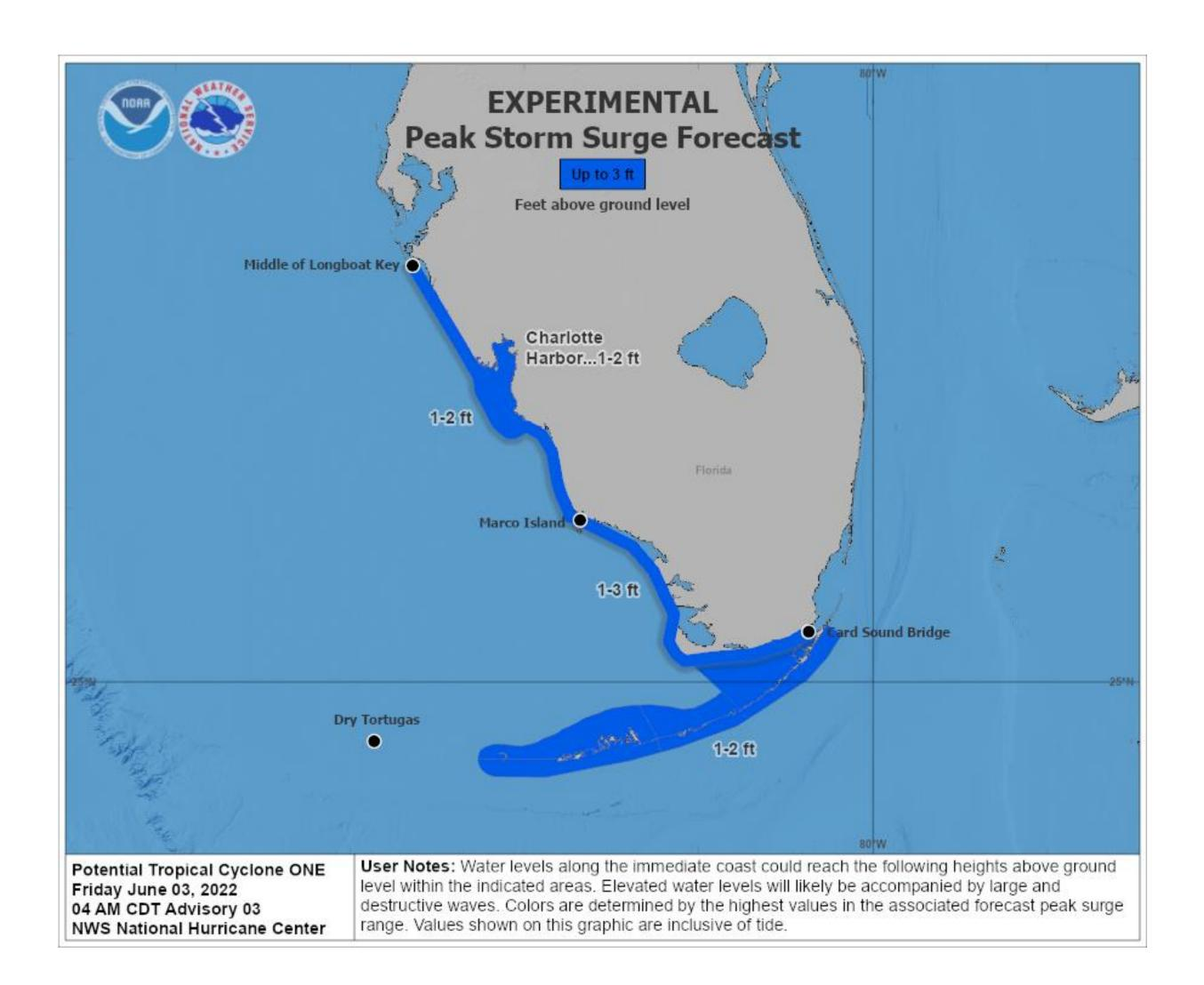
HIGH: > 50% SLGT: 10%-20% MDT: 20%-50% MRGL: 5%-10%

Refer to map legend for Valid Time



### Potential Peak Storm Surge / Watches and Warnings

### Potential Tropical Cyclone One



6/3/2022 8:43 AM



- No Storm Surge Watches/Warnings
- Surge of I-3 ft from S of Tampa Bay through the FL Keys
- Potential storm surge is represented in feet above the ground at any given point.

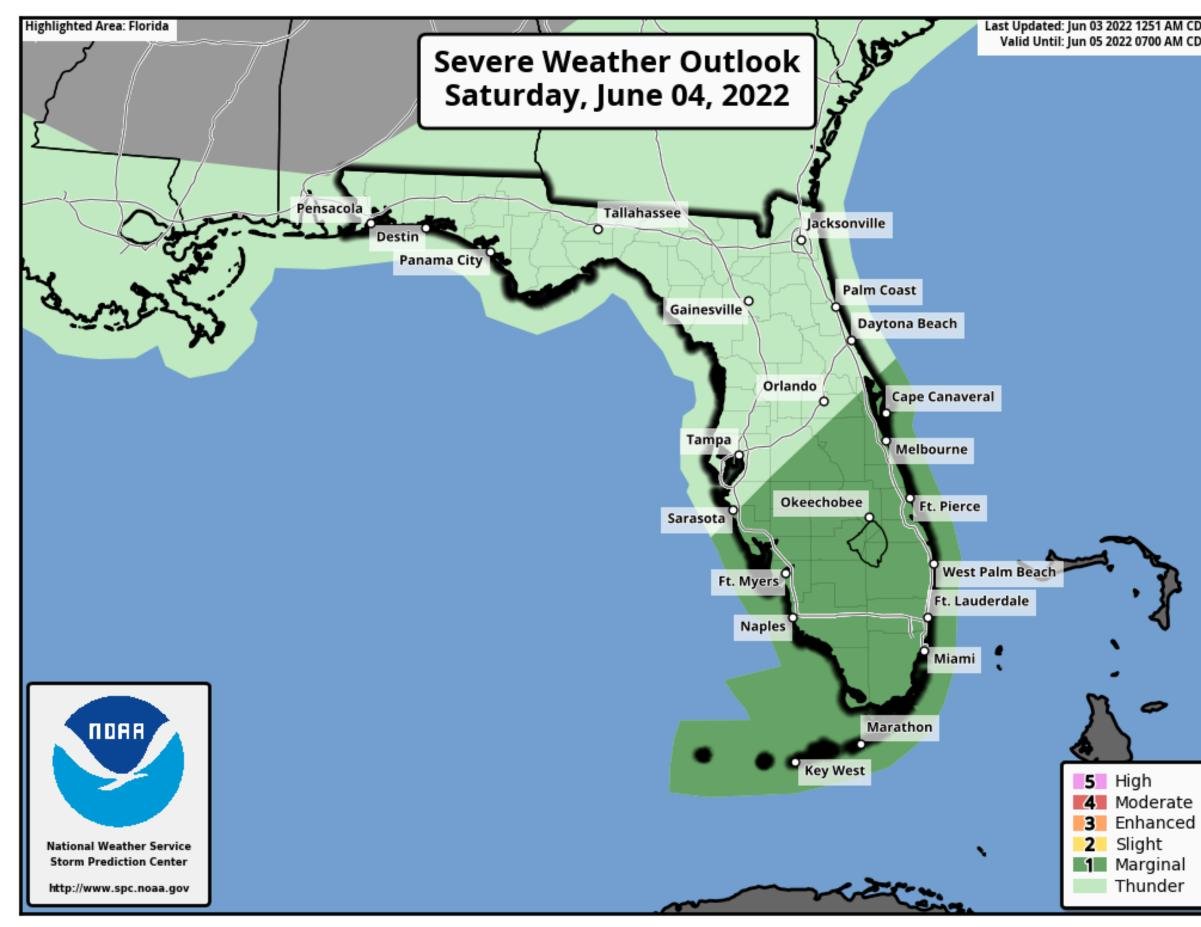







### Tornado Outlook – Day I

#### Potential Tropical Cyclone One



6/3/2022 8:43 AM





Low risk of tornadoes along and south of the center tonight through Saturday afternoon

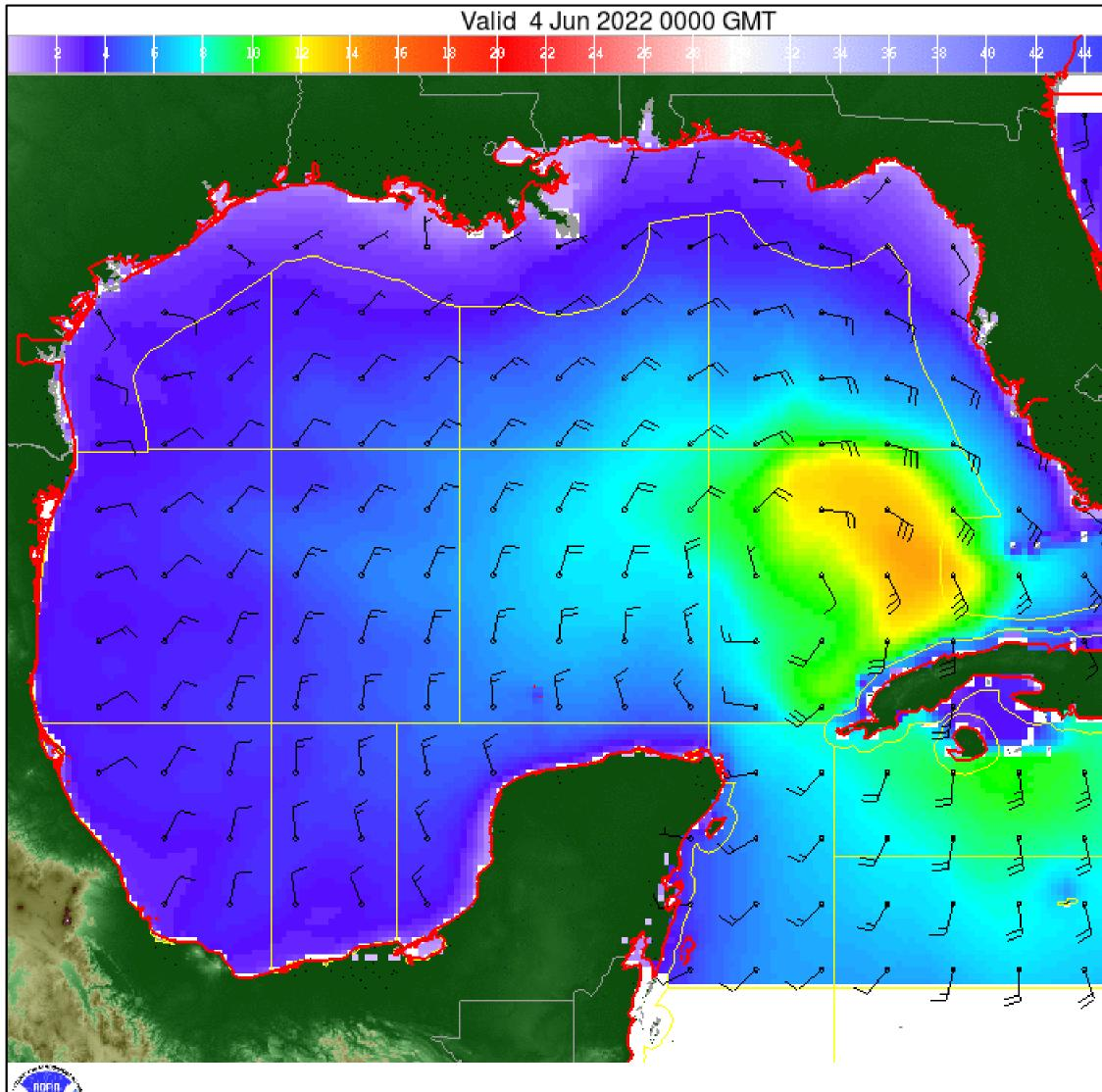






## Wind And Waves

### Potential Tropical Cyclone One



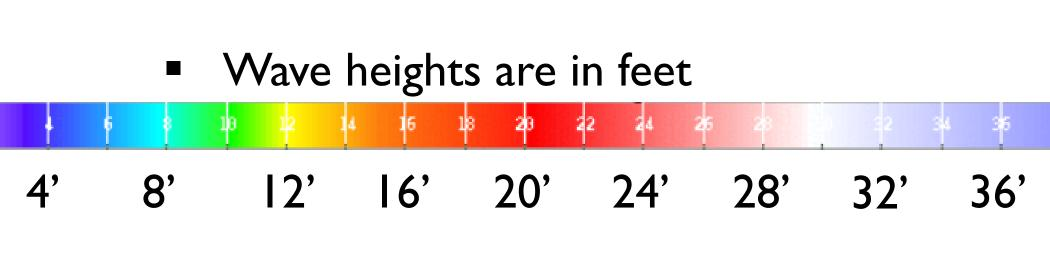
6/3/2022 8:43 AM

NHC/TAFB Gridded Marine Forecasts





### Forecast for 0z TONIGHT Peak Winds: 35 kt Peak Seas: 12 – 15 ft

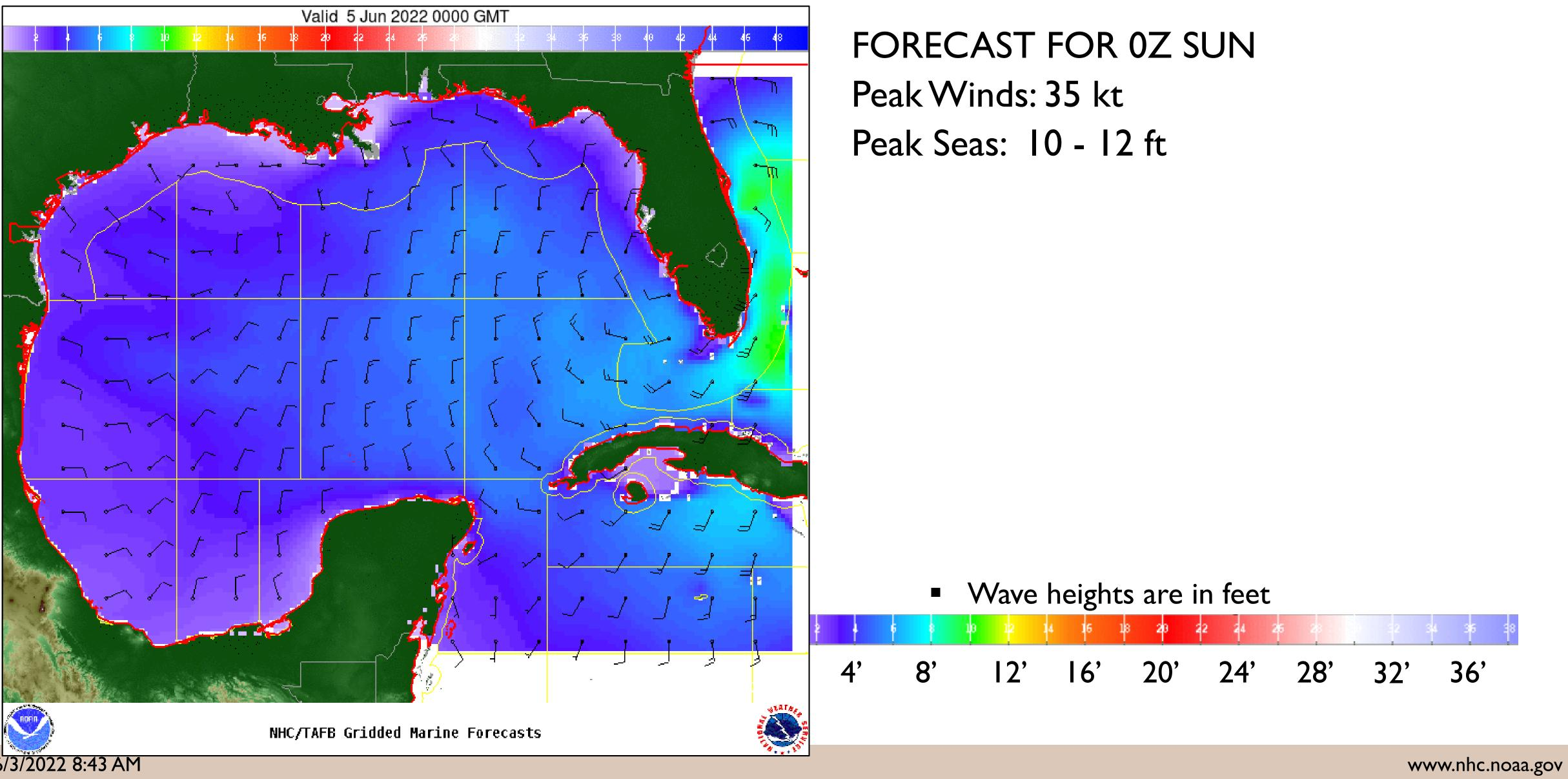






## Wind And Waves

### Potential Tropical Cyclone One







**Tropical Analysis and Forecast Branch** NWS National Hurricane Center





### Key Messages

Potential Tropical Cyclone One

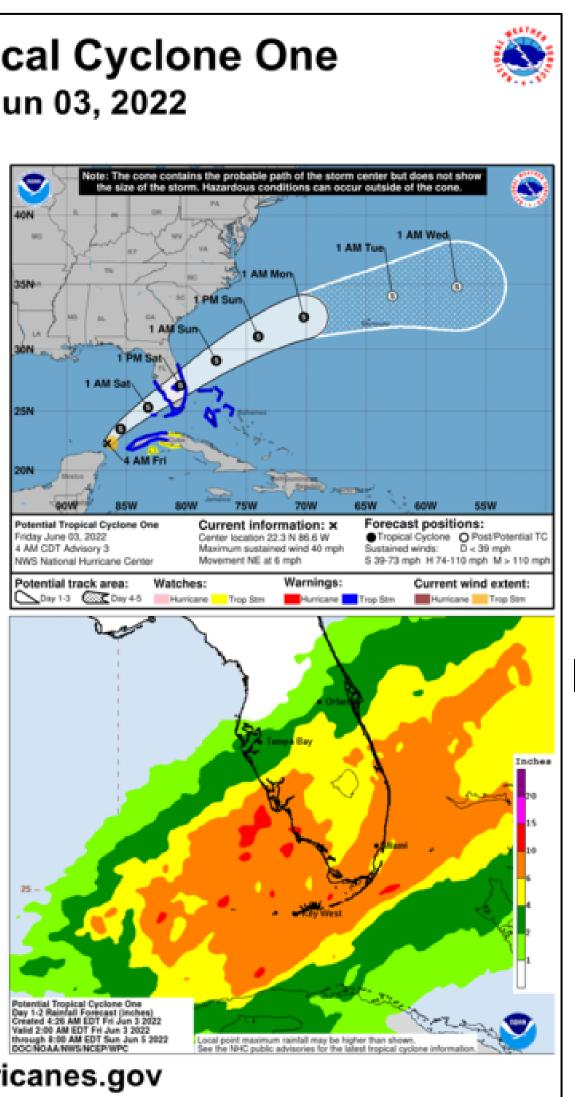


#### Key Messages for Potential Tropical Cyclone One Advisory 3: 4:00 AM CDT Fri Jun 03, 2022

1. Heavy rain associated with the system is expected across western Cuba, where life-threatening flash flooding and mudslides are possible.

2. Heavy rain will affect portions of Central Florida, South Florida, and the Florida Keys today and continue through Saturday. Considerable flash and urban flooding is possible across South Florida and in the Keys. Flash and urban flooding is also possible across the northwestern Bahamas.

3. Tropical storm conditions are expected in the warning area in western Cuba today and tonight, in Florida tonight and on Saturday, and in the northwestern Bahamas on Saturday. Tropical storm conditions are also possible in the watch area in western Cuba today and tonight.



For more information go to hurricanes.gov



- Marine Key Messages:
  - Seas of 12-15 ft SE Gulf of Mexico later today into Sat morning
  - Seas of 10-12 ft Atlantic waters Sat morning through Sat night

### **IMPACTS FOR District 7** (through next 5 days) Winds – Medium Storm Surge – Low Rainfall/Flash Flooding – High **Tornadoes – Low** Waves - Medium







# POTENTIAL TROPICAL CYCLONE ONE BRIEFING

### You can contact the Tropical Analysis and Forecast Branch at 305-229-4424

You can always find get the latest graphics and information for this storm at www.hurricanes.gov

NHC\_TAFB





