IMPACTS FOR D7 (through next 5 days)

Winds – High to Extreme

**Storm Surge - Medium** 

Rainfall/Flash Flooding – Extreme

Tornadoes - Low

**Waves - Extreme** 

# Hurricane Lisa BRIEFING Thu July 13, 2023 – 5pm EDT



Prepared by:

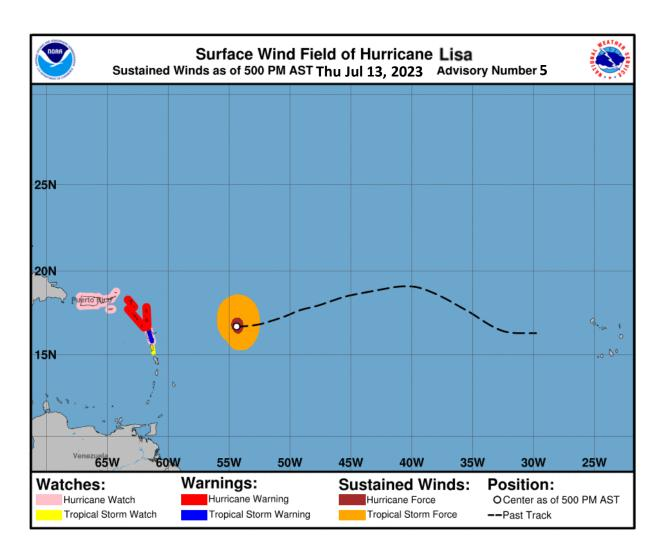
Andrew Hagen and Stephen Konarik

Tropical Analysis and Forecast Branch

NWS National Hurricane Center



#### Hurricane Lisa



# ...Lisa Strengthens as it Heads Toward Leeward Islands...

Summary of 500 PM EDT Information

Location... 16.7N 54.4W
About 425 nm...E of Leeward Islands
About 680 nm...E of San Juan, PR
Maximum Sustained Winds... 115 kt
Present Movement... W at 11 kt

Size 34 kt...120 NE 100 SE 70 SW 110 NW Seas to 42 ft

## Forecast Information

Hurricane Lisa





- Lisa will move over the northern Leeward Islands by Sat morning, and approach Puerto Rico Sat afternoon
- Lisa is expected to continue moving WNW, staying near, or just north of, the Greater Antilles through Tue and potentially impact the southern Bahamas by late Mon
- Although some gradual weakening is possible, Lisa is expected to remain a major hurricane until after it passes near Puerto Rico.
- Current center forecast positions through the next 5 days illustrated by dots
- White swath is potential track error through day 3
- Hatched swatch is potential track error on days 4-5

\*\* Swaths are designed so the actual track will occur inside the cone two-thirds of the time. One-third of the time, the center will track outside the cone.

**NOTE:** Do not focus on the exact track. Impacts can occur well outside the area enclosed by the cone.

FXFRCISF www.nhc.noaa.gov EXERCISE

## T.S. Wind Speed Probabilities

### Hurricane Lisa



WEATHER ST	Tropical Analysis and Forecast Branch NWS National Hurricane Center EXERCISE

<ul> <li>Ponce</li> <li>San Juan PR</li> <li>Aguadilla, PR</li> <li>Vieques</li> <li>St. Croix</li> <li>St. Thomas</li> </ul>	80% 70%	80% 75% 90%
<ul><li>Tampa</li><li>Key West</li><li>Miami</li><li>Opa Locka</li><li>Ft Lauderdale</li><li>Cocoa Beach</li></ul>	35% 10%	10% 30% 40% 35%

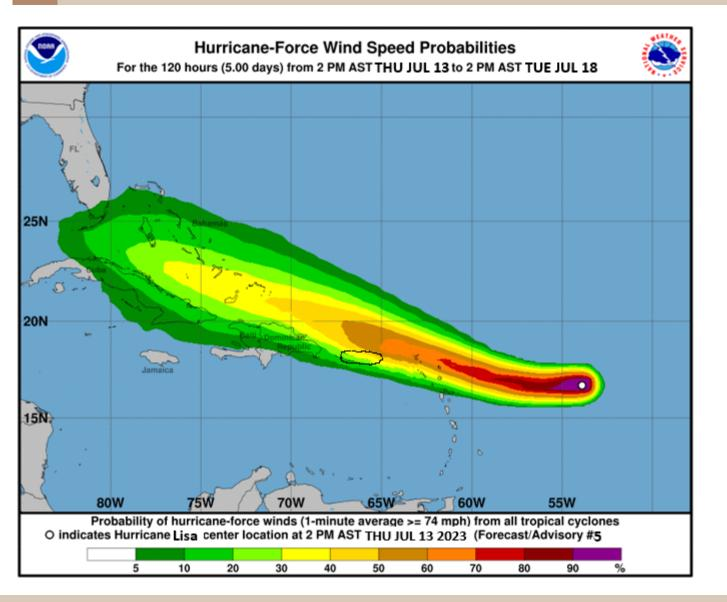
 Probabilities of sustained tropical storm force winds (34 kt to 63 kt) over the next 5 days, based off this cyclone's wind radii and track.

EXERCISE www.nhc.noaa.gov EXERCIS

# Hurricane Wind Speed Probabilities

Hurricane Lisa





Ponce		20%
· San Juan PR	45%	
· Aguadilla, PR	30%	
· Vieques		45%
St. Croix		30%
St. Thomas		55%
· Key West		10%
· Miami	10%	
Opa Locka		5%
• Ft Lauderdale	5%	

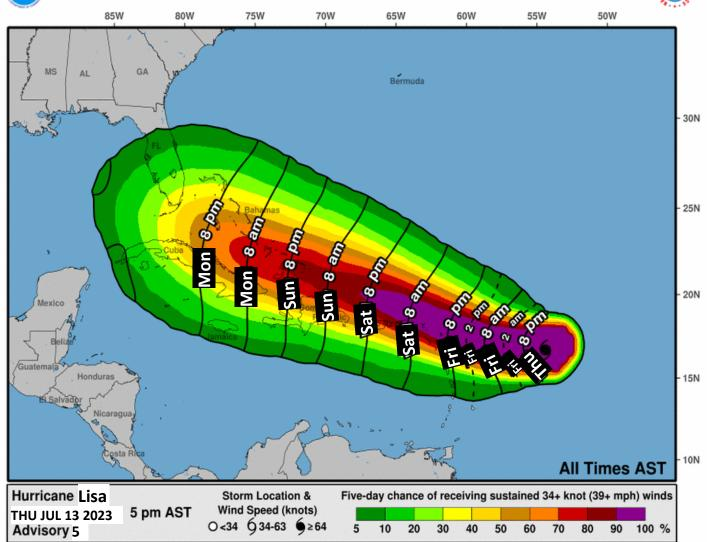
 Probabilities of sustained hurricane force winds (64 kt +) over the next 5 days, based off this cyclone's wind radii and track.

### Hurricane Lisa



#### Most Likely Arrival Time of Tropical-Storm-Force Winds

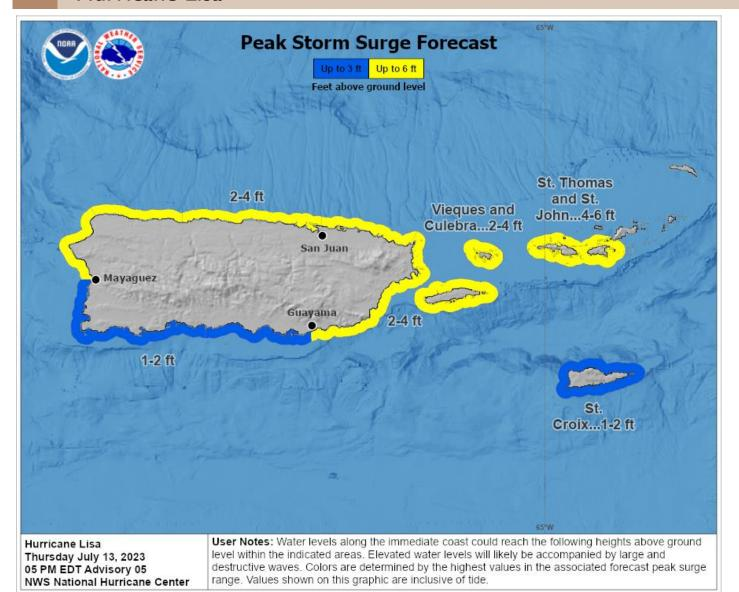




Puerto Rico: Saturday

 The most likely time of arrival of Tropical Storm Force Winds (34kt to 63 kt) for this cyclone based off the current track and wind radii.

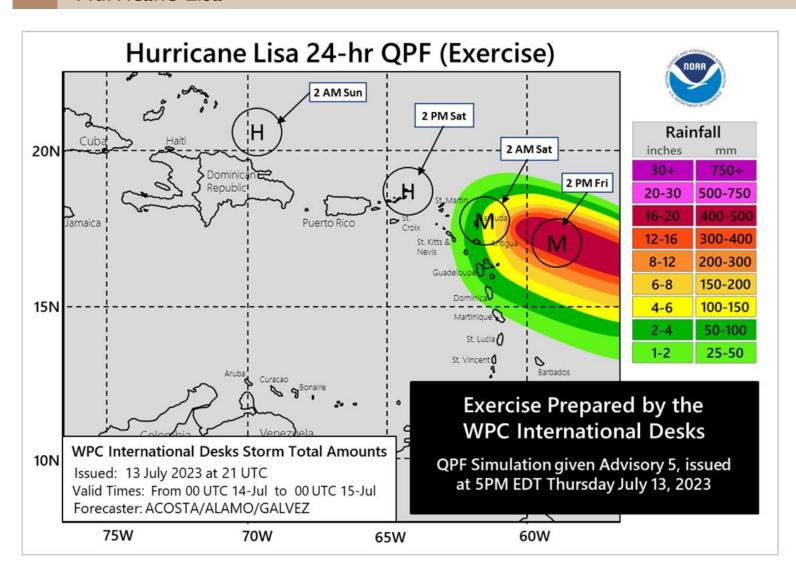
EXERCISE www.nhc.noaa.gov EXERCISE



 Large Waves combined with storm surge will likely lead to significant beach erosion and potentially minor structural damage along the immediate NE and N coastlines of Puerto Rico

KERCISE www.nhc.noaa.gov EXERCISE

### Hurricane Lisa



 The chance for Major Flooding Rainfall is increasing for Puerto Rico and the U.S. Virgin Islands



 Seas could build to 35 ft north of Puerto Rico on Sat with dangerous surf conditions IMPACTS FOR D7 (through next 5 days)

Winds - High to Extreme

Storm Surge - Medium

Rainfall/Flash Flooding - Extreme

Tornadoes - Low

Waves - Extreme

EXERCISE www.nhc.noaa.gov EXERCISE