**IMPACTS FOR D7** (through next 5 days) Winds – Low to Medium **Storm Surge – Low to Medium** Rainfall/Flash Flooding – Medium to High **Tornadoes – Low** Waves – Low to Medium

3:00 PM EDT Wednesday, June 1, 2022 Prepared by: Dylan Flynn **Tropical Analysis and Forecast Branch NWS National Hurricane Center** 

NATIONAL CENTER MIAMI FLORIDA



# INVEST 91L BRIEFING

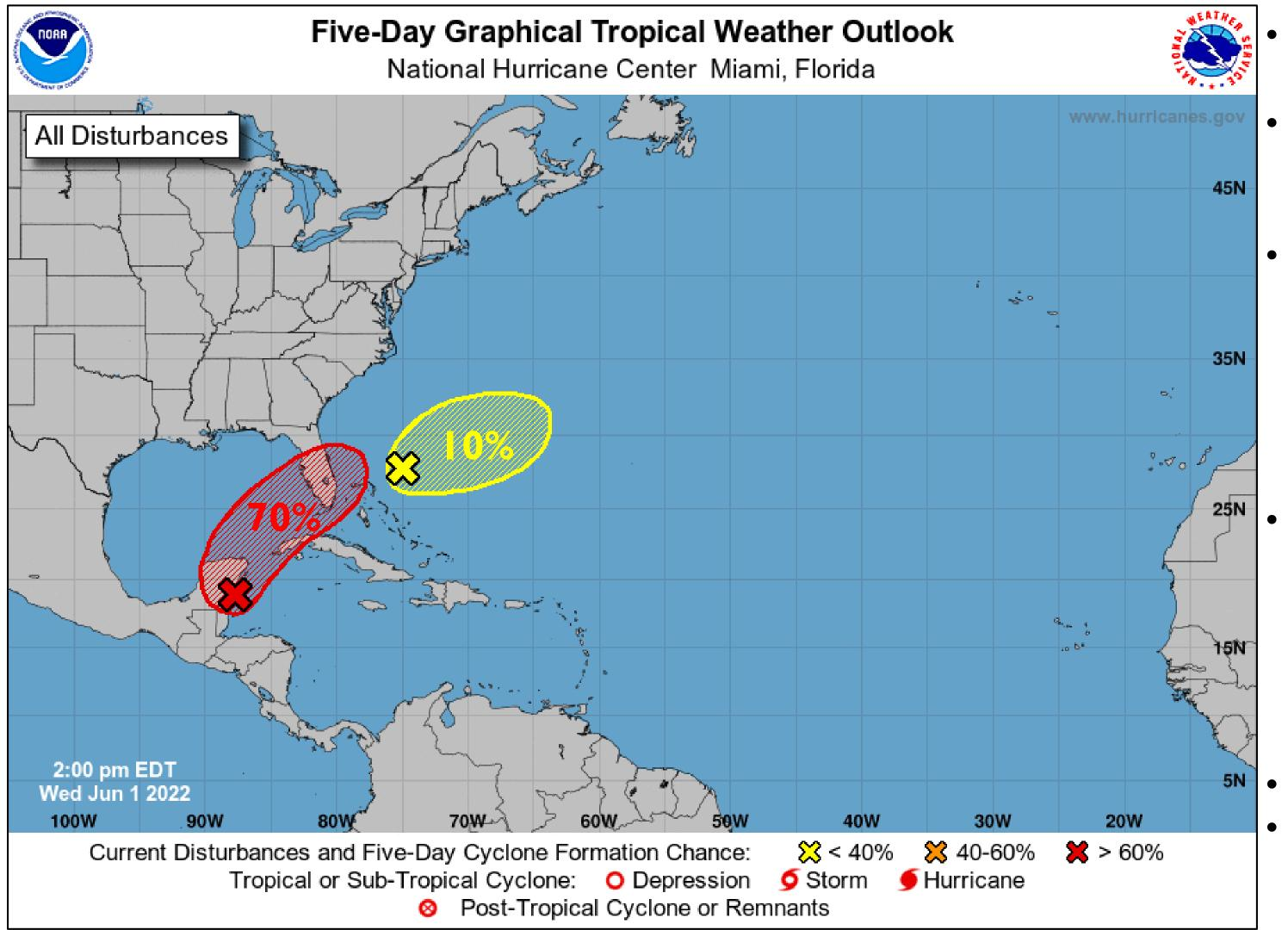






## Tropical Weather Outlook

#### Invest 91L



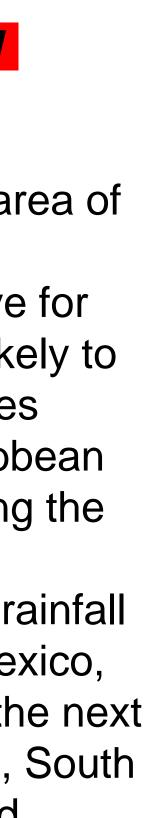
6/1/2022 2:57 PM

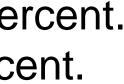


#### Near the Yucatan Peninsula and the NW Caribbean

- A large area of disorganized showers and thunderstorms is associated with a broad area of low pressure.
- Environmental conditions appear conducive for gradual development, and this system is likely to become a tropical depression while it moves northeastward over the northwestern Caribbean Sea and southeastern Gulf of Mexico during the next couple of days.
- Regardless of development, locally heavy rainfall is likely across portions of southeastern Mexico, the Yucatan Peninsula, and Belize during the next day or so, spreading across western Cuba, South Florida, and the Florida Keys on Friday and Saturday
- Formation chance through 48 hours...70 percent.
- Formation chance through 5 days...80 percent.










### Current Satellite View

#### Invest 91L



6/1/2022 2:57 PM

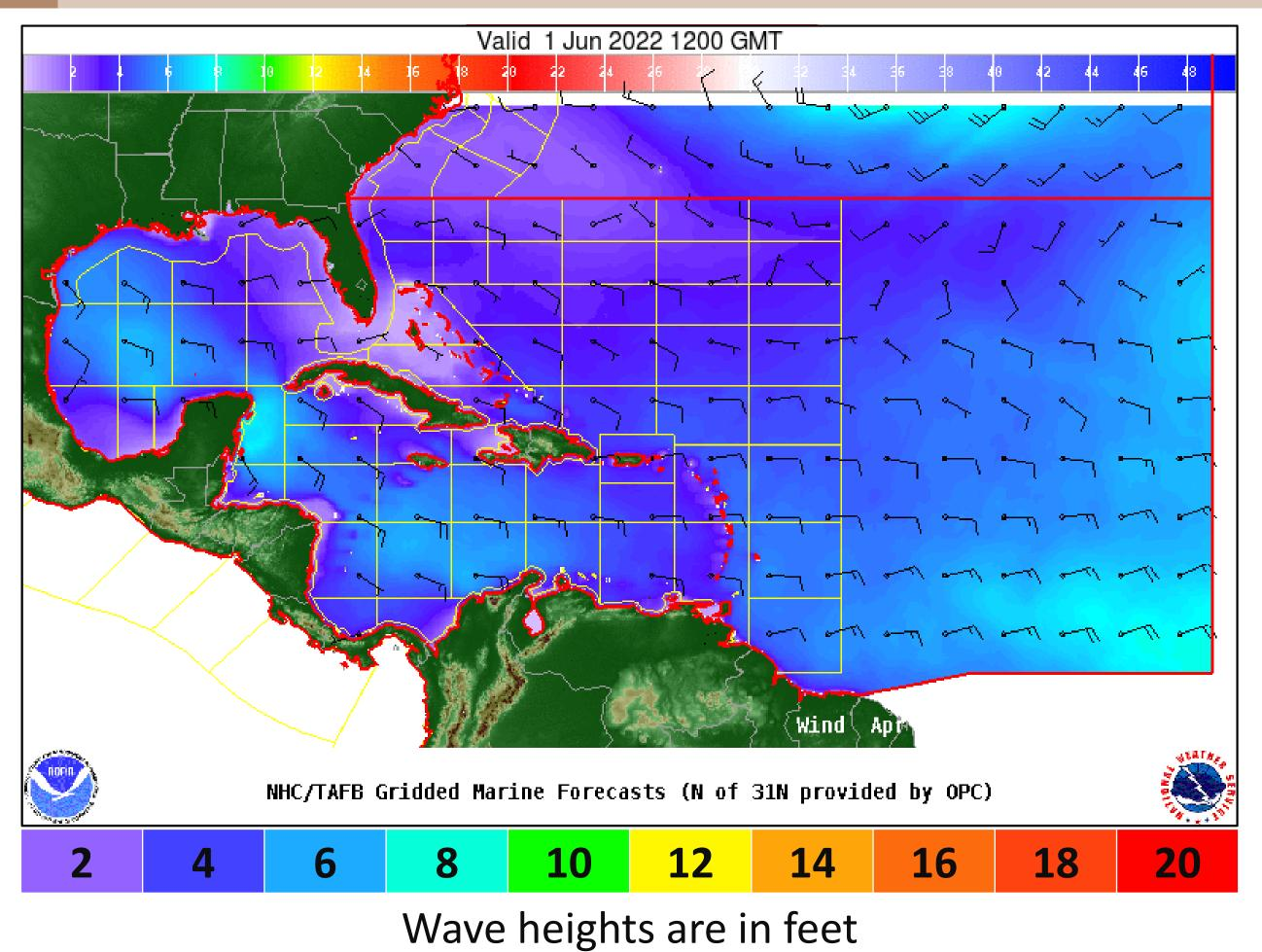


### Invest Area 91L

### Location: 19.0N 87.5W About 650 nm SW of Miami, FL About 520 nm SW of Key West, FL Maximum Sustained Winds: 25 kt Present Movement: NE at 5 kt Minimum Central Pressure: 1007 mb



#### Invest 91L



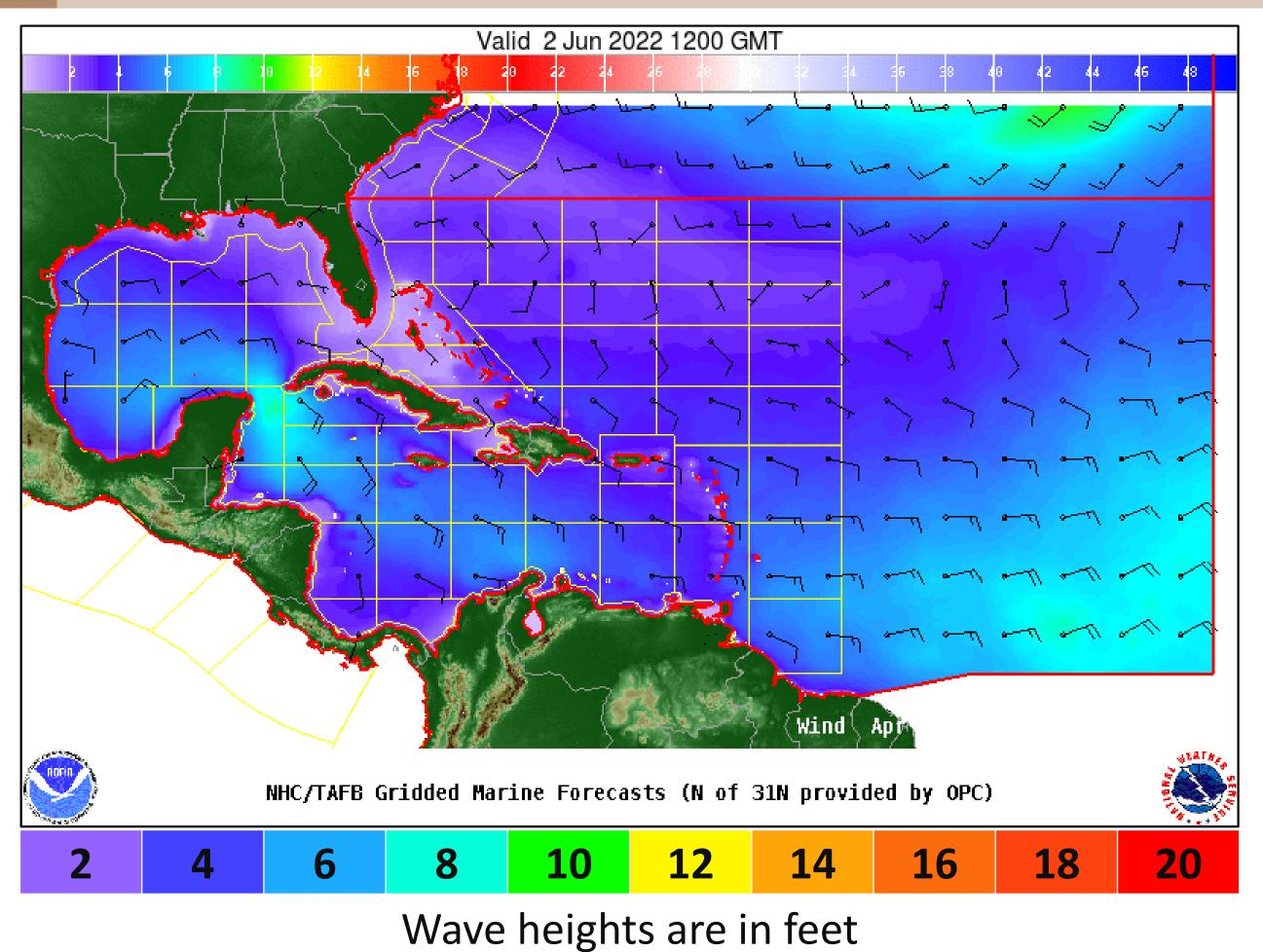
6/1/2022 2:57 PM



### **Current Conditions** 0800 EDT Wednesday, June 1st Peak Winds: 25 kt Peak Seas: 8 ft



#### Invest 91L



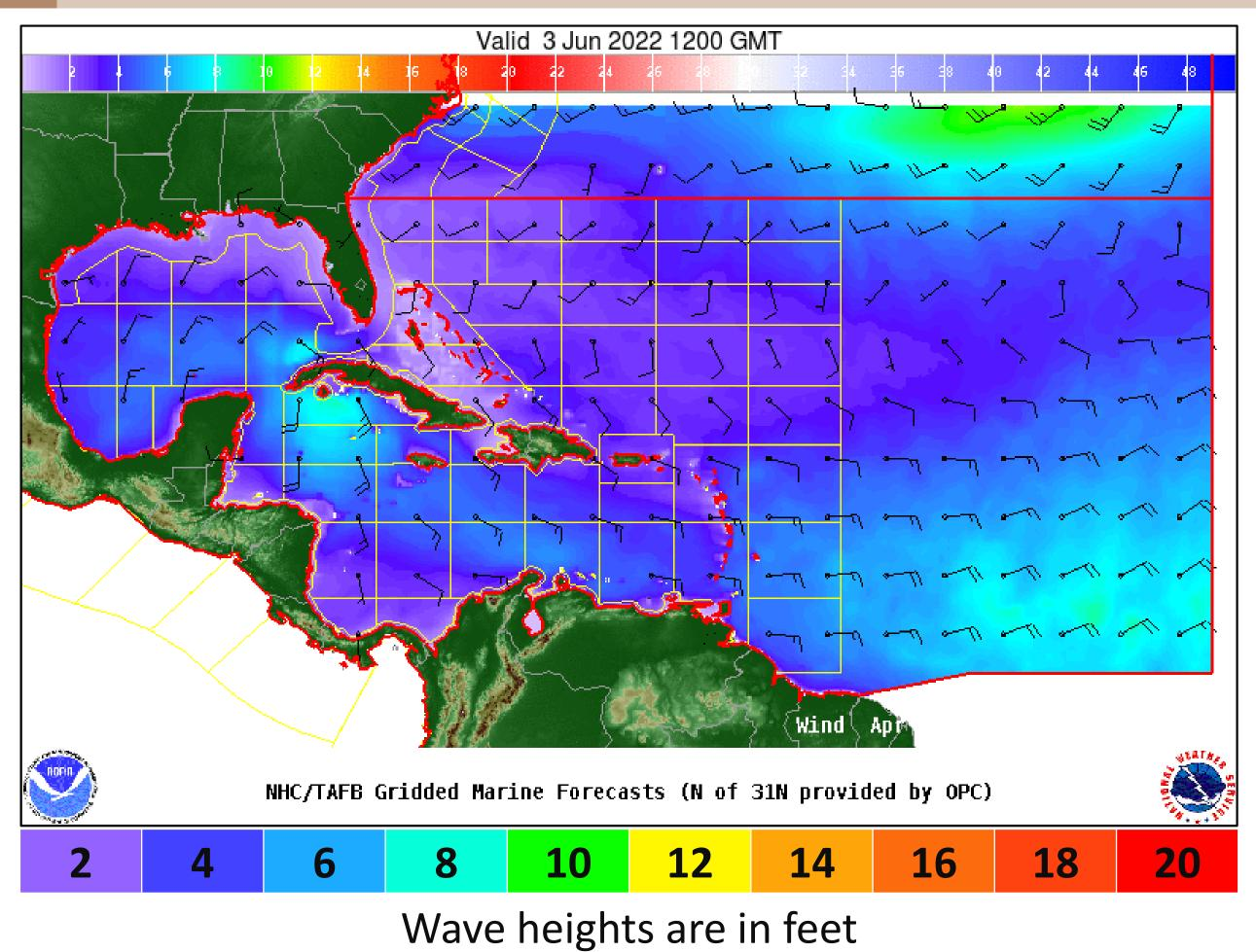
6/1/2022 2:57 PM



### 24 Hour Forecast 0800 EDT Thursday, June 2nd Peak Winds: 25 kt Peak Seas: 10 ft



#### Invest 91L



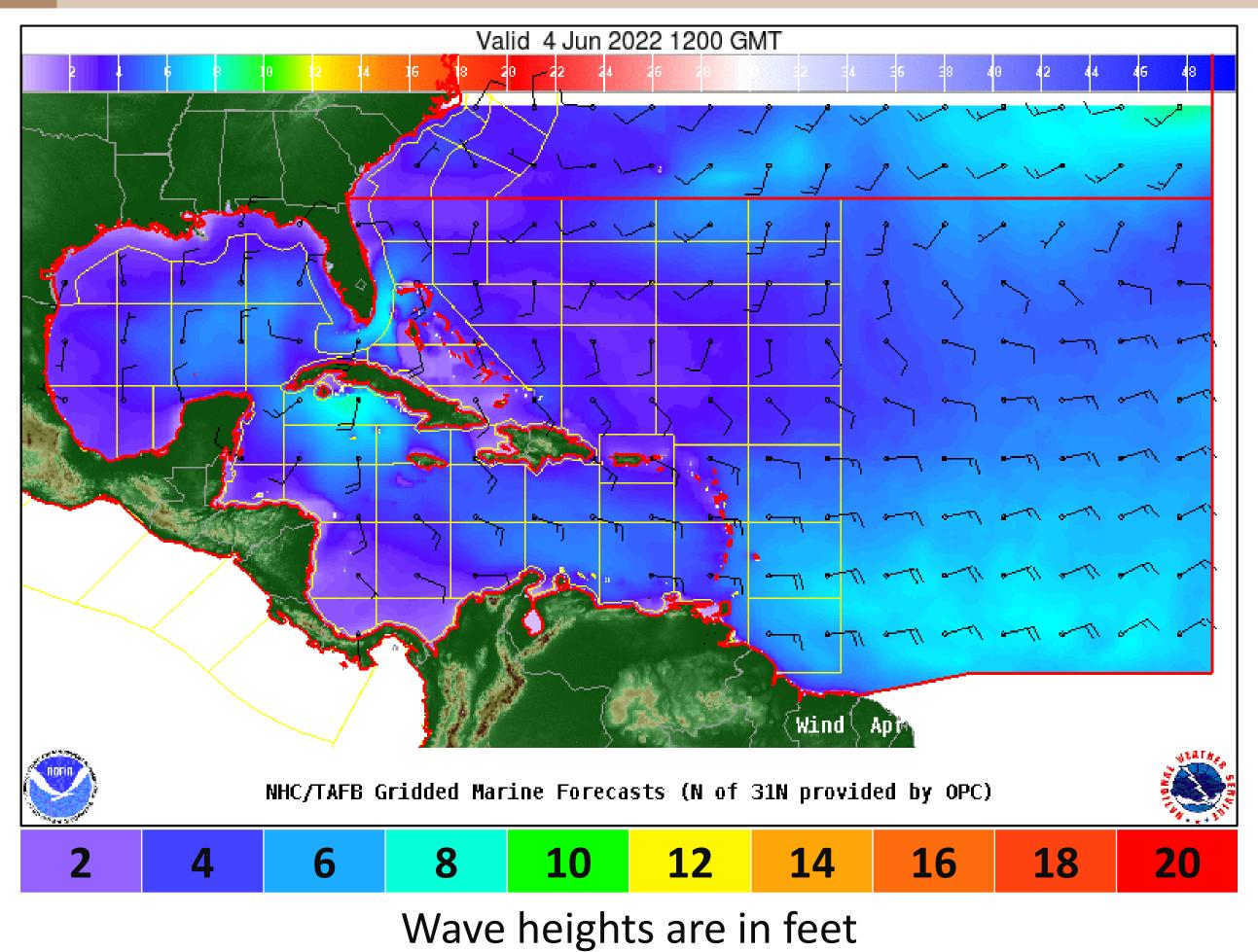
6/1/2022 2:57 PM



### 48 Hour Forecast 0800 EDT Friday, June 3rd Peak Winds: 25 kt Peak Seas: 10 ft



#### Invest 91L



6/1/2022 2:57 PM

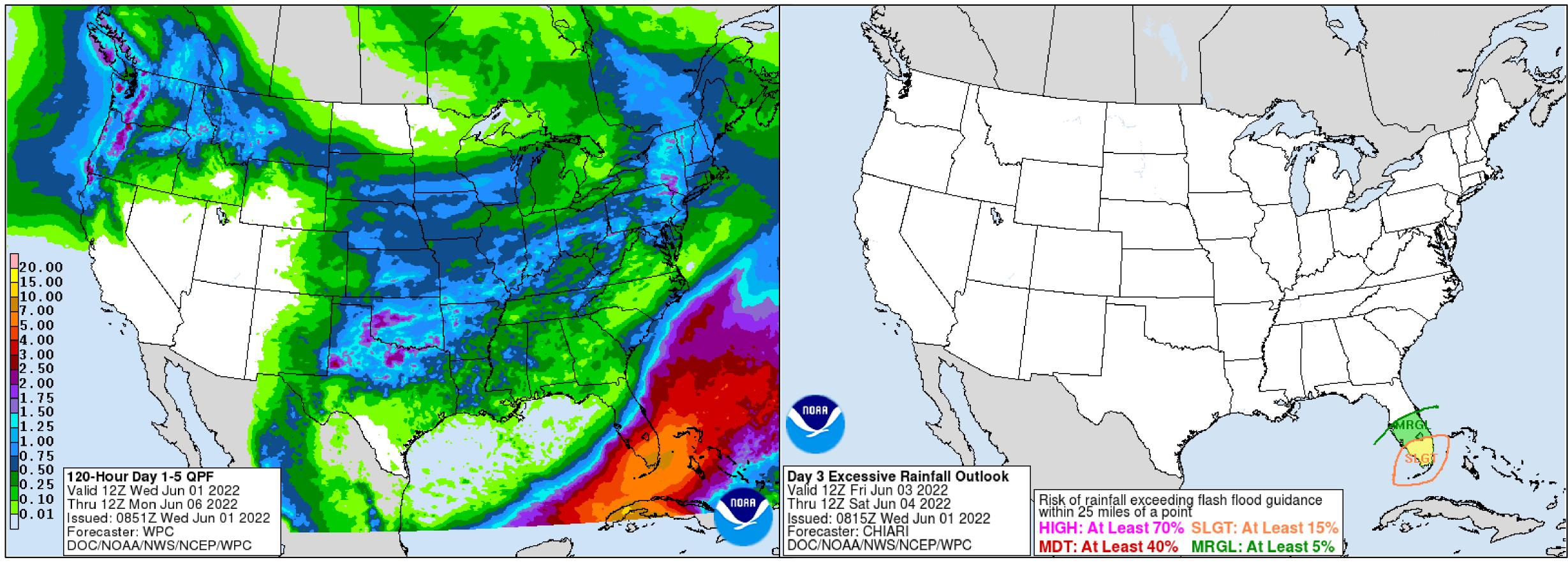


### 72 Hour Forecast 0800 EDT Saturday, June 4th Peak Winds: 30 kt Peak Seas: 10 ft



#### Expected Storm Total Rainfall and Chance of Rainfall Flooding

#### Invest 91L Images from NWS Weather Predication Center



Total rainfall in inches during the time span stated on the map

6/1/2022 2:57 PM



#### Tropical Analysis and Forecast Branch NWS National Hurricane Center

Refer to map legend for Valid Time





- 91L was designated as an Invest Area this morning
- Tropical cyclone development potential remains high
- Most likely scenario is a weak tropical storm
- Biggest threat remains rainfall for South Florida







# INVEST 91L BRIEFING

### You can contact the Tropical Analysis and Forecast Branch at 305-229-4424

You can always find get the latest graphics and information for this storm at www.hurricanes.gov

NHC\_TAFB

### The Next Briefing Will Be: Thursday 8:00 AM EDT





