IMPACTS FOR D7 (through next 5 days)

Winds – High to Extreme

Storm Surge – High to Extreme

Rainfall/Flash Flooding - High

Tornadoes - Low to Medium

Waves - Extreme

HURRICANE IAN BRIEFING



4:00 PM EDT

Monday, September 26, 2022 Prepared by:

Amanda Reinhart

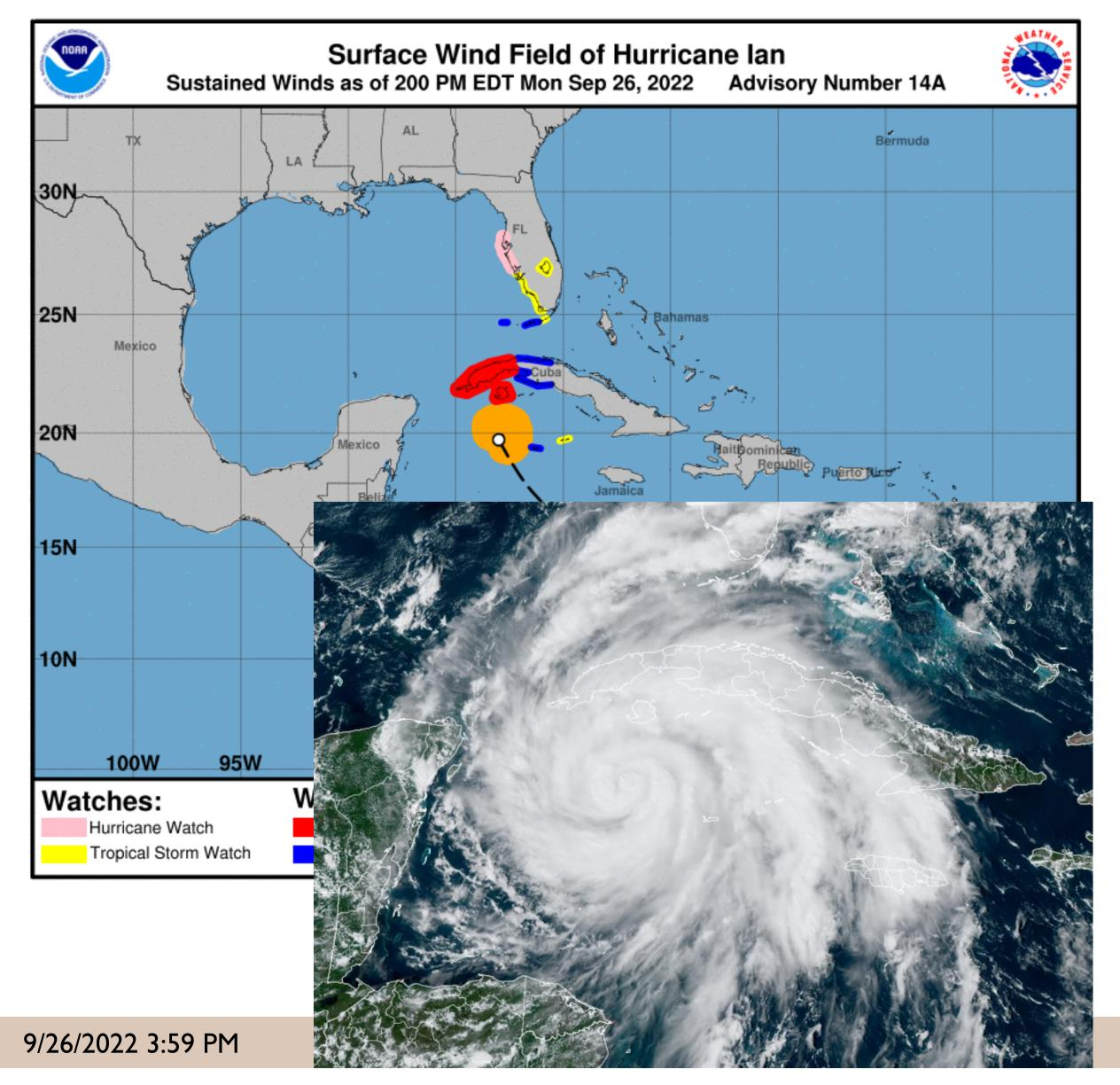
Tropical Analysis and Forecast Branch NWS National Hurricane Center



Situation Overview

Hurricane lan





...IAN CONTINUES TO INTENSIFY...

...CONDITIONS IN WESTERN CUBA TO DETERIORATE THIS EVENING AND TONIGHT WITH SIGNIFICANT WIND AND STORM SURGE IMPACTS EXPECTED...

Summary of 800 AM EDT Information

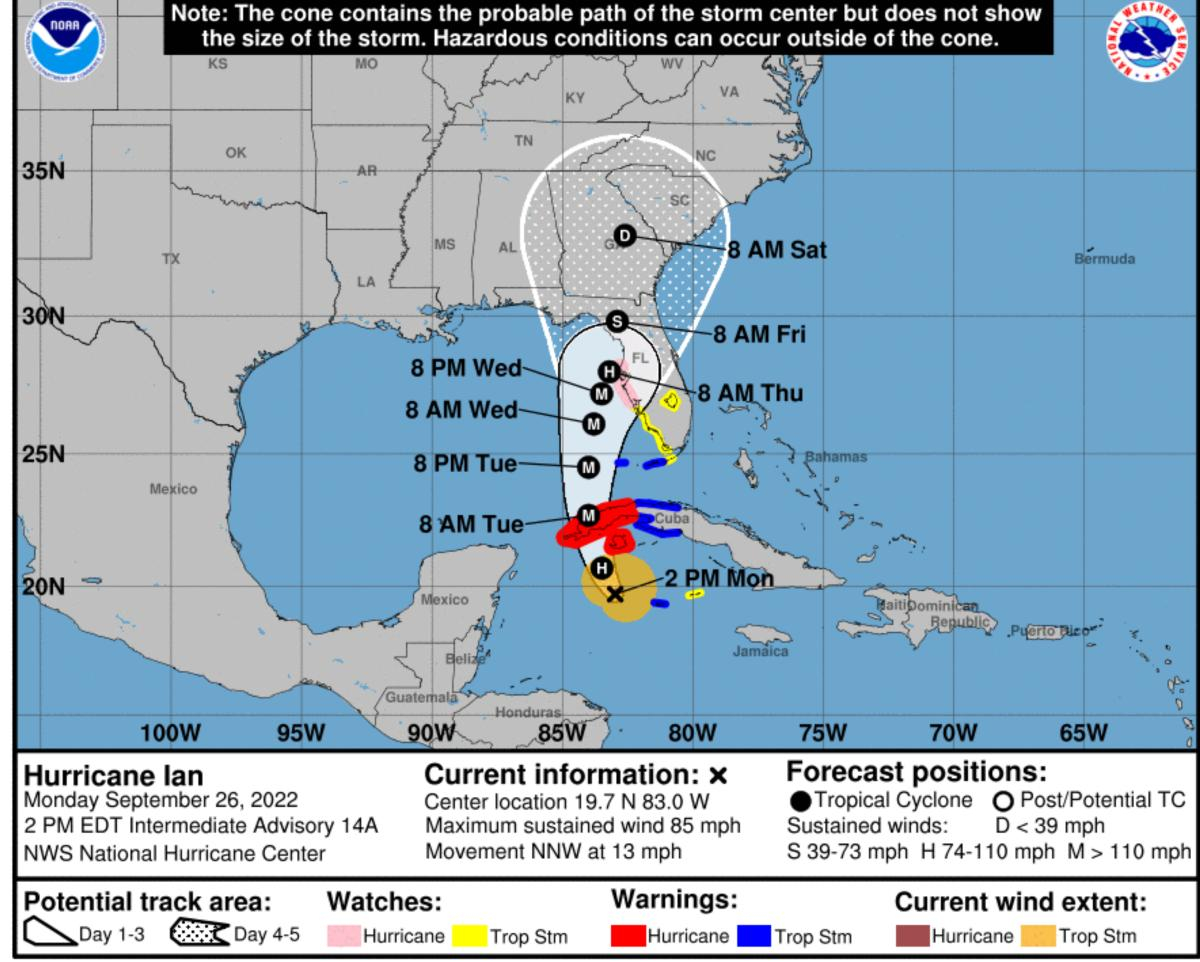
Location... 19.7N 83.0W
About 100 nm WNW of Grand Cayman
About 170 nm SE of the western tip of Cuba
Maximum Sustained Winds...80 kt
Present Movement...NNW at 11 kt
Minimum Central Pressure...976 mb
Peak Seas...25 ft

12 ft Seas... 120NE 60SE 30SW 75NW.

Forecast Information

Hurricane lan





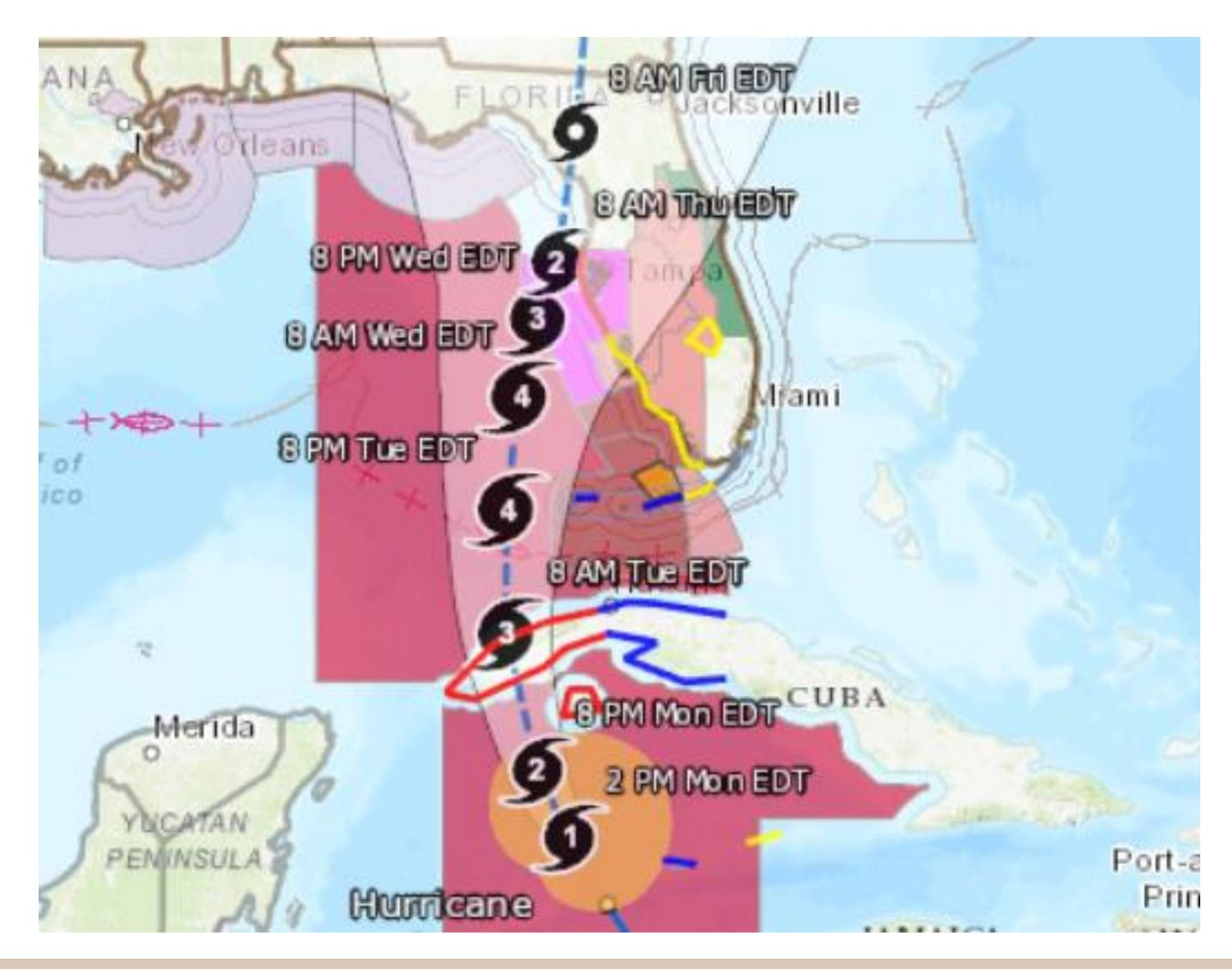
NOTE: Do not focus on the exact track. Impacts can occur well outside the area enclosed by the cone.

- lan will turn toward the north with a slightly slower forward speed on Tuesday., then turn NNE while slowing down on Wed
- lan is expected to move near or over western Cuba tonight and early Tuesday, then emerge over the SE Gulf on Tuesday, and approach the west coast of Florida on Wednesday into Thursday.
- Track confidence is growing in the first 72 hours, although the roughly-parallel track makes it difficult to pinpoint exactly which areas will experience the most severe impacts
- lan is expected to slow down as it nears the west-central Florida coast – this would prolong the storm surge, wind, and rainfall impacts along the affected portions of the west coast of Florida
- Current center forecast positions through the next 5 days (if applicable) illustrated by dots
- White swath of potential track error added to each side of the forecast track through day 3
- Hatched swatch of potential track error added to each side of the forecast track days 4-5

^{**} Swaths are calculated using average track errors and actual track may be well inside, or possibly outside the potential track areas indicated.



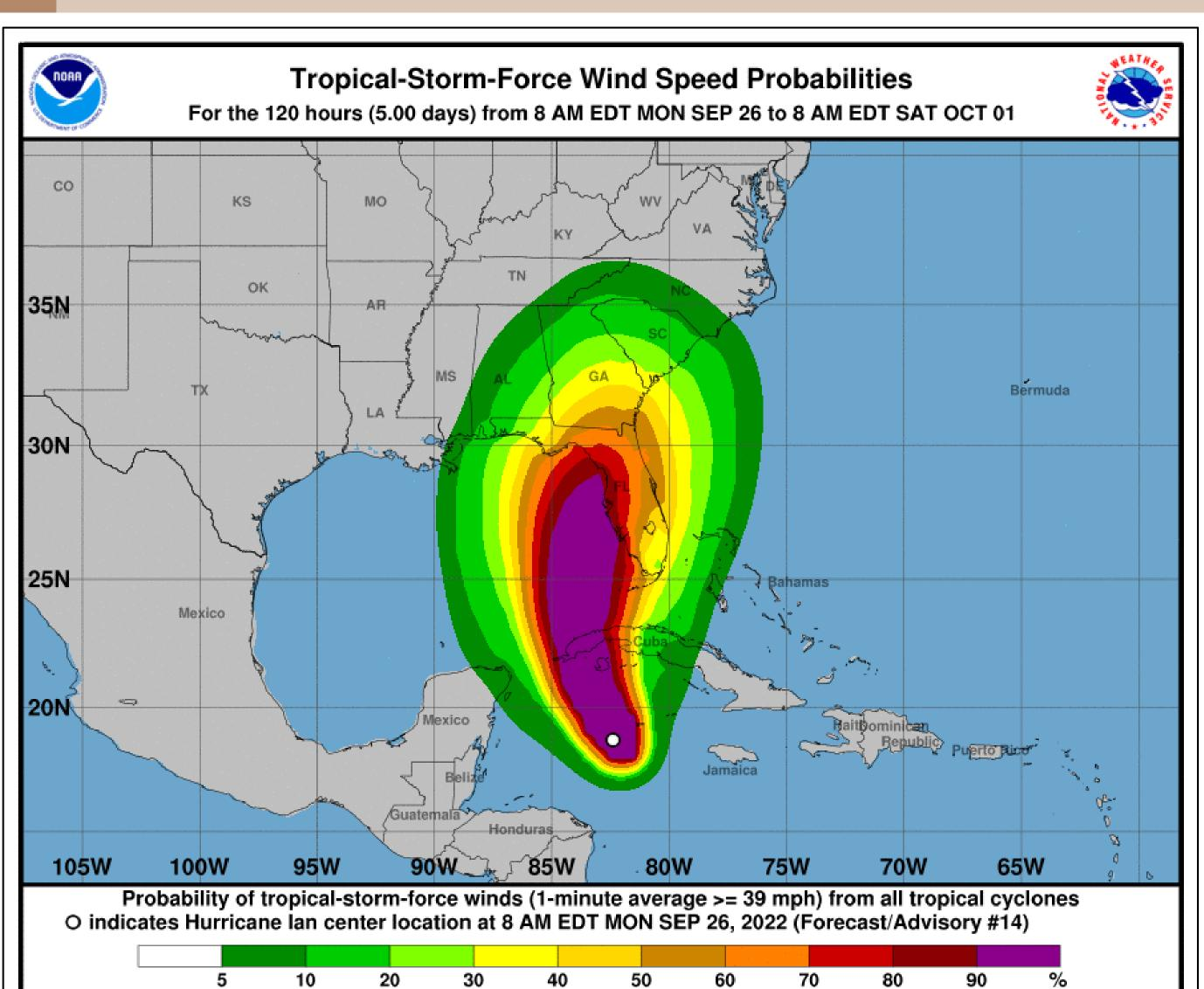
Tropical Analysis and Forecast Branch NWS National Hurricane Center





T.S. Wind Speed Probabilities

Hurricane lan





Tropical Analysis and Forecast Branch NWS National Hurricane Center

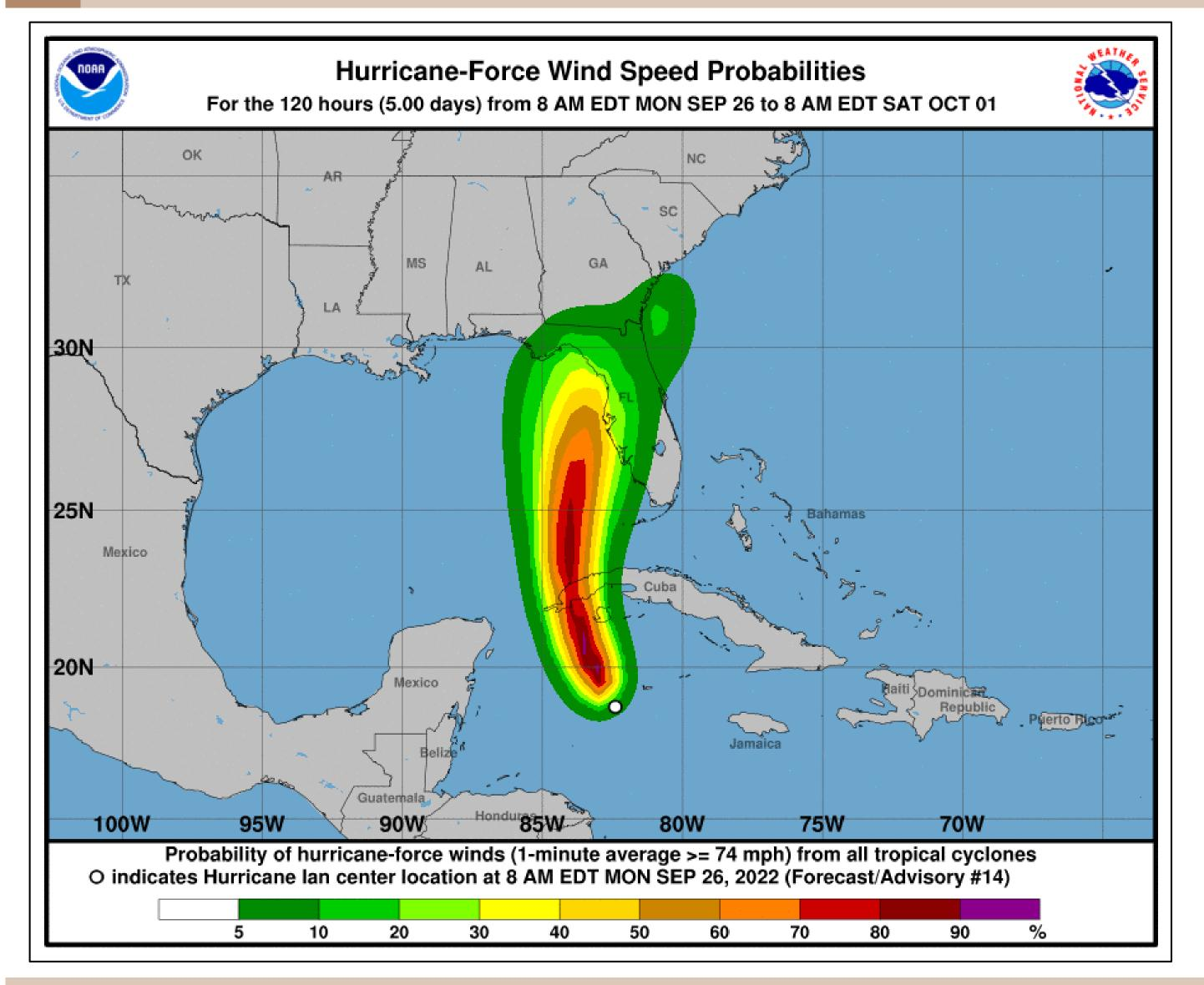
- CHARLESTON SC 30%
- BEAUFORT- 35%
- SAVANNAH GA 35%
- KINGS BAY GA 60%
- MAYPORT 60%
- JACKSONVILLE 55%
- DAYTONA BEACH 55%
- COCOA BEACH 50%
- PATRICK AFB 60%
- FT PIERCE FL 55%
- W PALM BEACH 45%
- FT. LAUDERDALE 40%
- MIAMI FL 30%
- HOMESTEAD ARB 30%
- MARATHON FL 55%
- **KEY WEST FL 75%**
- NAPLES FL 85%
- FT MYERS FL 70%
- VENICE FL 95%
- TAMPA FL 90%
- **CEDAR KEY 85%**
- TALLAHASSEE FL 50%
- ST MARKS FL 55%
- APALACHICOLA 60%
- PANAMA CITY FL 45%
- **DESTIN 20%**
- WHITING FIELD 15%
- PENSACOLA FL 15%
- MOBILE 10%
- GULFPORT 5 %
 - Probabilities of sustained tropical storm force winds (34 kt to 63 kt) over the next 5 days, based off this cyclone's wind radii and track.
- Clear or dark green are the lowest chances of 0-30%.
- Yellow to orange is 31-70%
- Red through purple are the highest probabilities of 71%-100%
- See the color bar below the image for more details.

Hurricane Wind Speed Probabilities

Hurricane lan

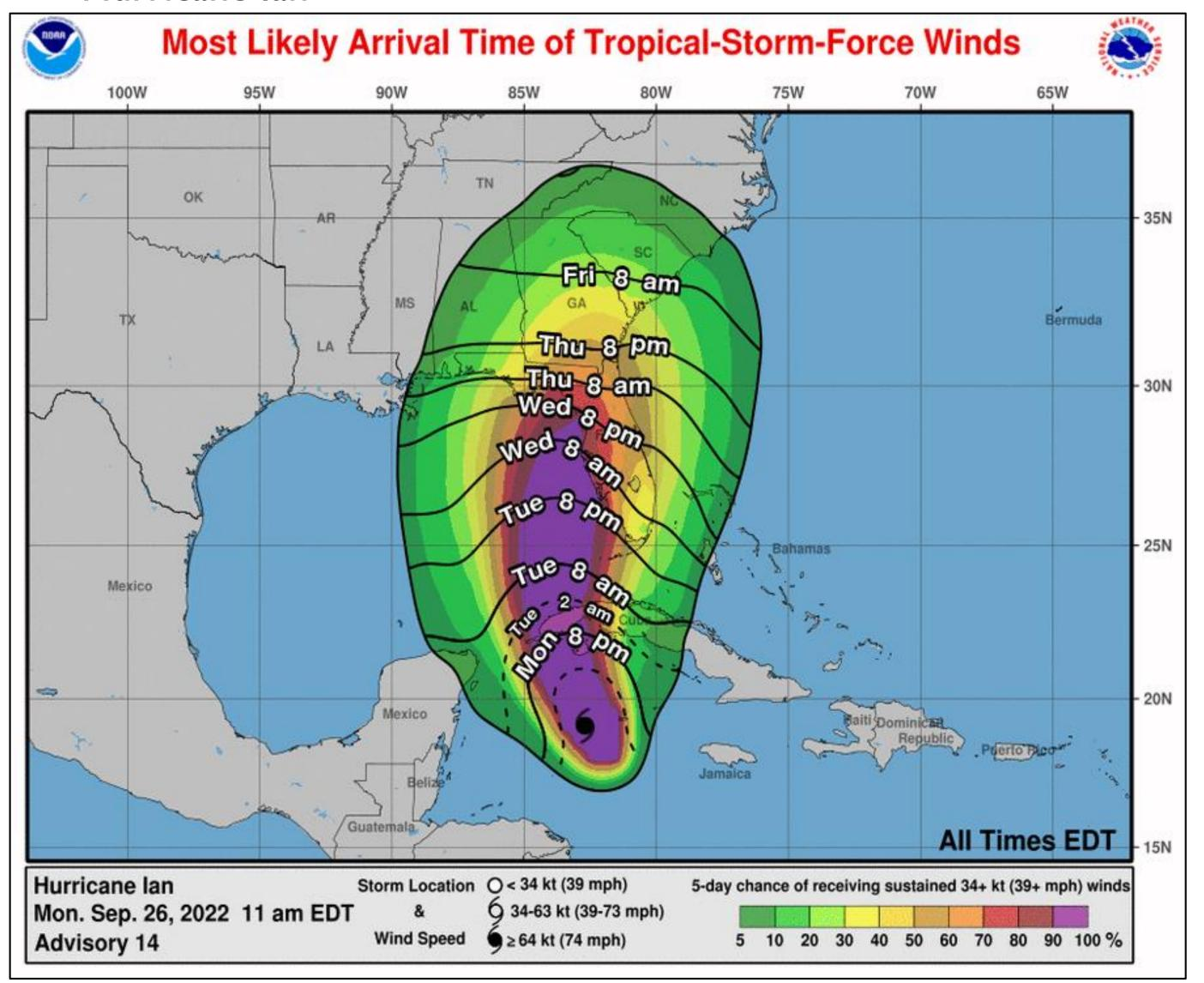


Tropical Analysis and Forecast Branch NWS National Hurricane Center



- CHARLESTON SC 5%
- BEAUFORT 5%
- SAVANNAH 5%
- KINGS BAY 10%
- MAYPORT 15%
- JACKSONVILLE 10%
- DAYTONA BEACH 10%
- COCOA BEACH 10%
- PATRICK AFB 10%
- FT PIERCE 5%
- KEY WEST 10%
- NAPLES 15%
- FT MYERS 15%
- VENICE 40%
- TAMPA 40%
- CEDAR KEY 35%
- TALLAHASSEE 10%
- ST MARKS 15%
- APALACHICOLA 15%
- PANAMA CITY 10%
- Probabilities of sustained hurricane force winds (64 kt +) over the next 5 days, based off this cyclone's wind radii and track.
- Clear or dark green are the lowest chances of 0-30%.
- Yellow to orange is 31-70%
- Red through purple are the highest probabilities of 71%-100%
- See the color bar below the image for more details.

Hurricane lan



- Florida Keys midday Tuesday
- Ft. Myers/Sarasota Tuesday night
- Tampa Wednesday morning
- Big Bend Wednesday night
- The most likely time of arrival of Tropical Storm Force Winds (34kt to 63 kt) for this cyclone based off the current track and wind radii.
- Clear or dark green are the lowest chances of 0-30%.
- Yellow to orange is 31-70%
- Red through purple are the highest probabilities of 71%-100%
- See the color bar below the image for more details.

Hurricane lan

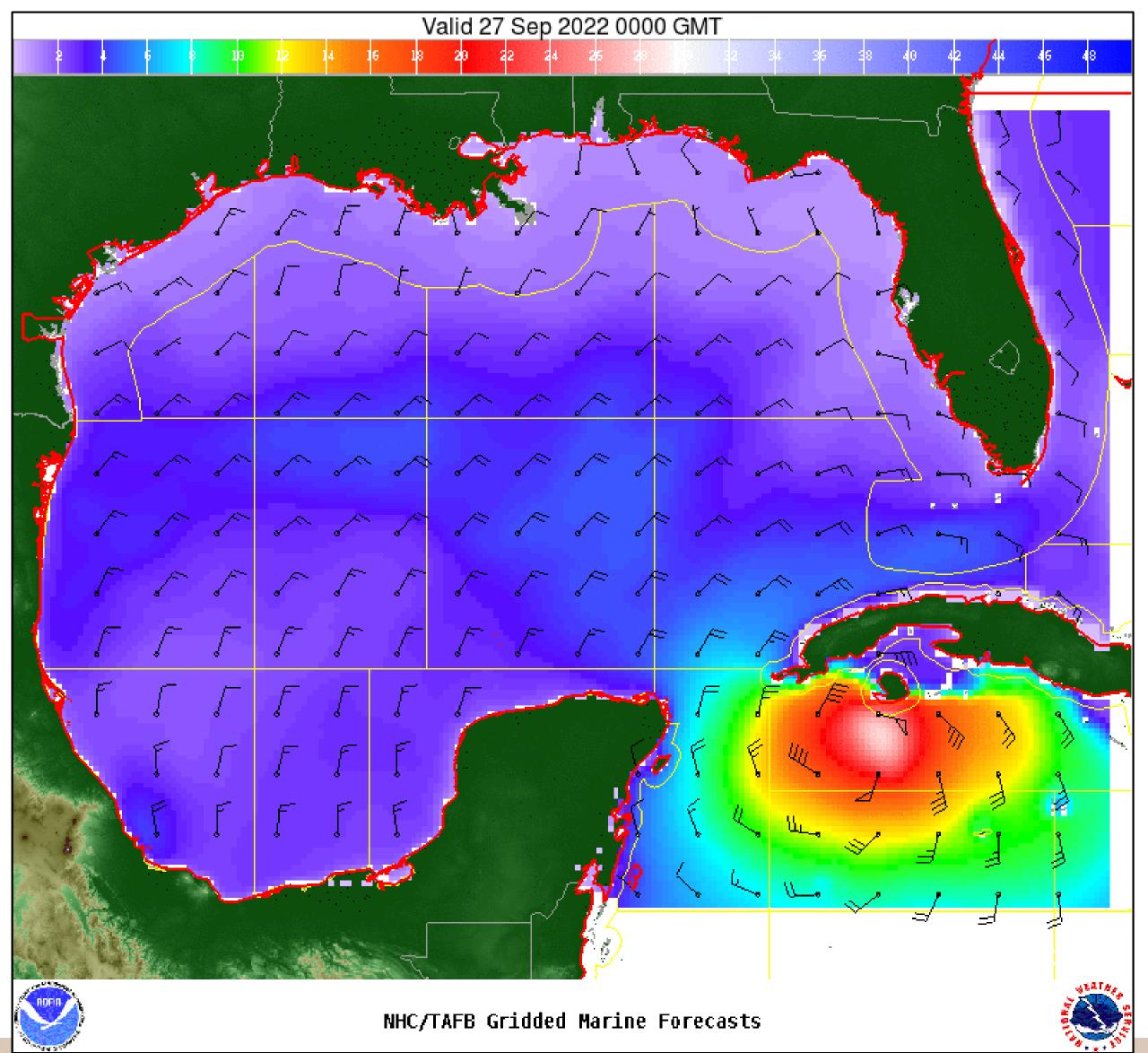


Tropical Analysis and Forecast Branch NWS National Hurricane Center

Current Conditions
5pm EDT, Mon Sept 26

Peak Winds: 80 kt

Peak Seas: 26 ft



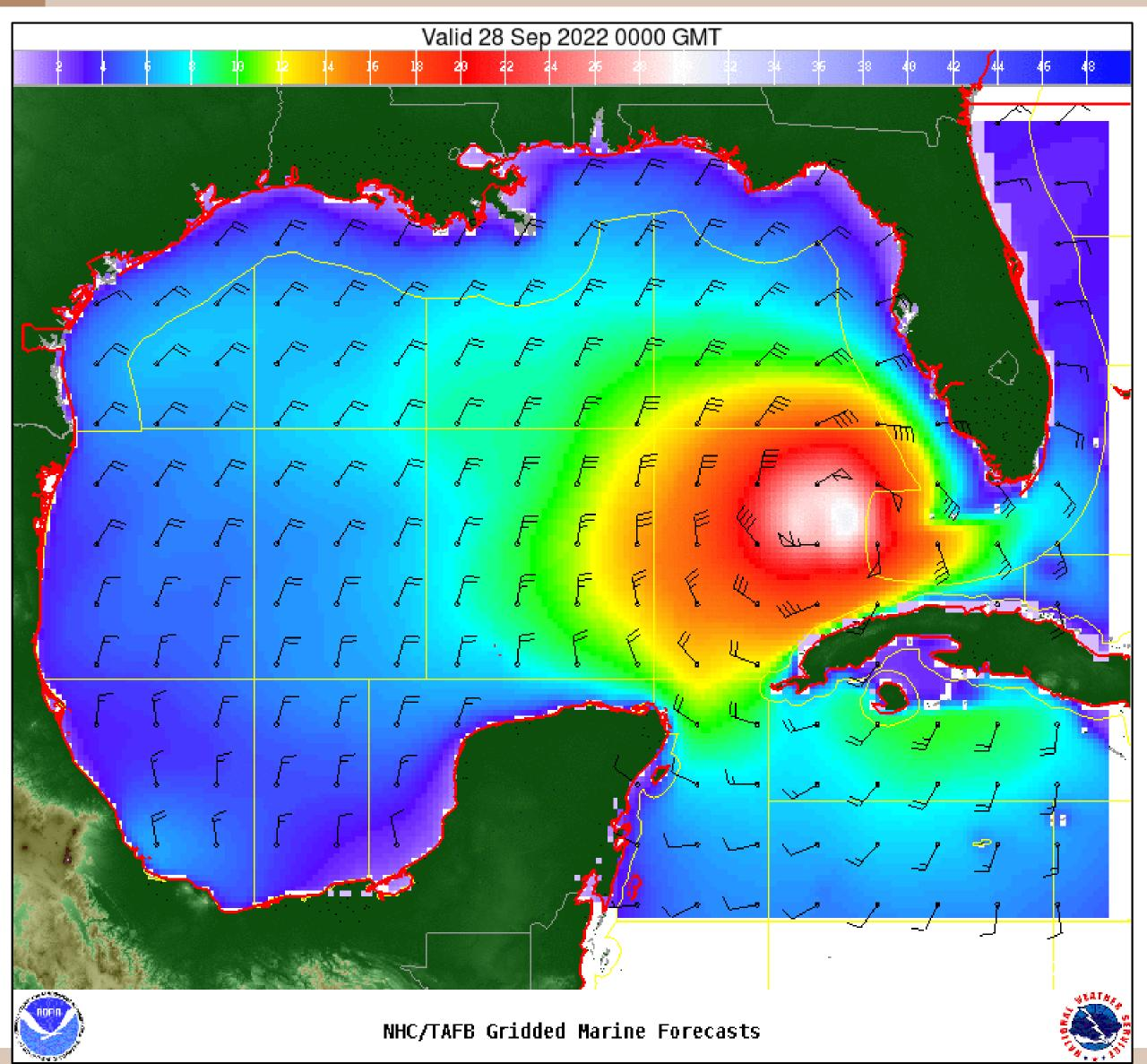
Wave heights are in feet



Significant Wave Height (ft)

Tropical Analysis and Forecast Branch NWS National Hurricane Center

Hurricane lan



24 Hour Forecast

5pm, Tuesday, Sept 27

Peak Winds: I 10 kt

Peak Seas: 30 ft

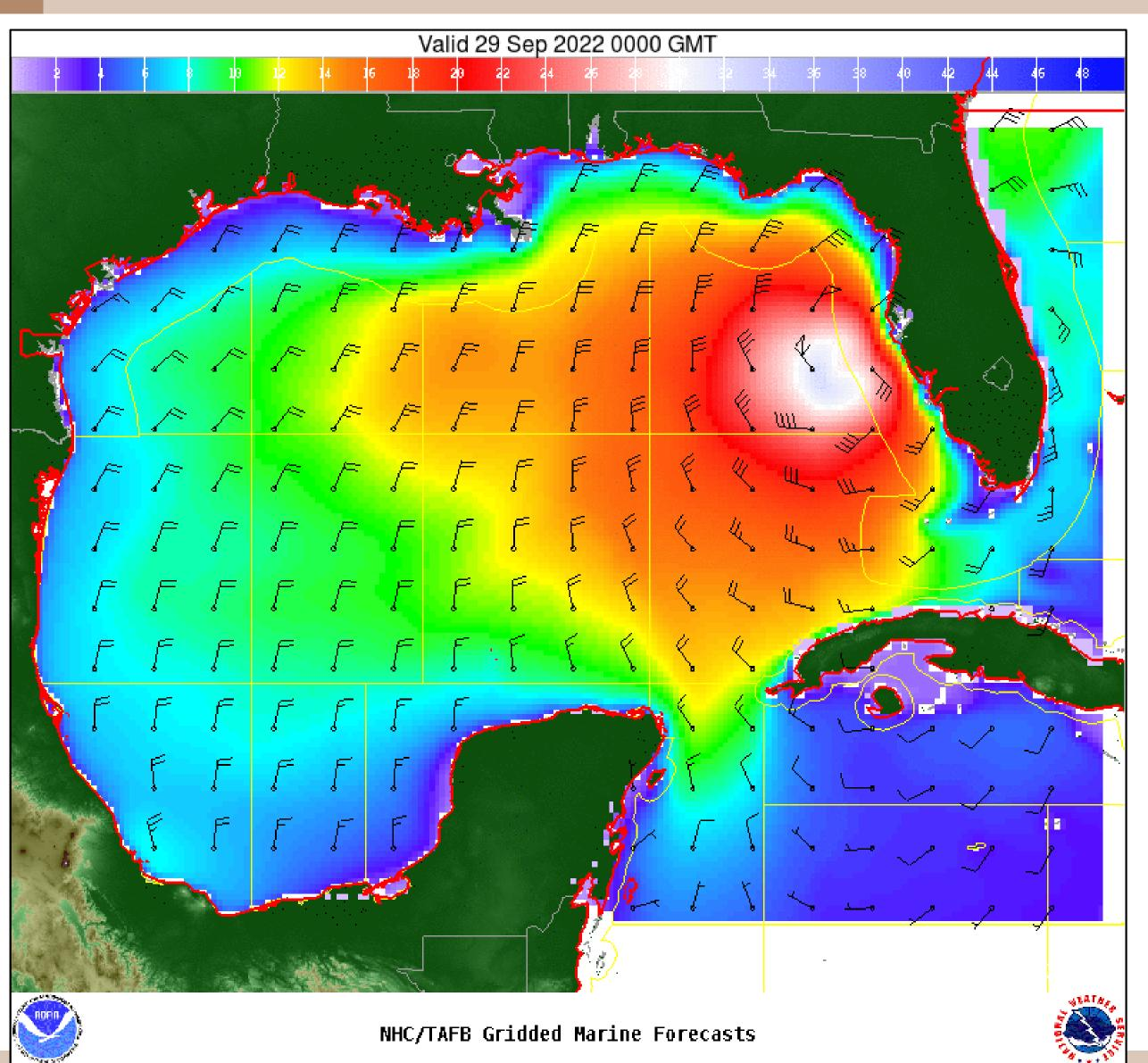
Wave heights are in feet



Significant Wave Height (ft)

Hurricane lan





48 Hour Forecast
5pm EDT, Wednesday, Sept 28

Peak Winds: 115 kt

Peak Seas: 36 ft

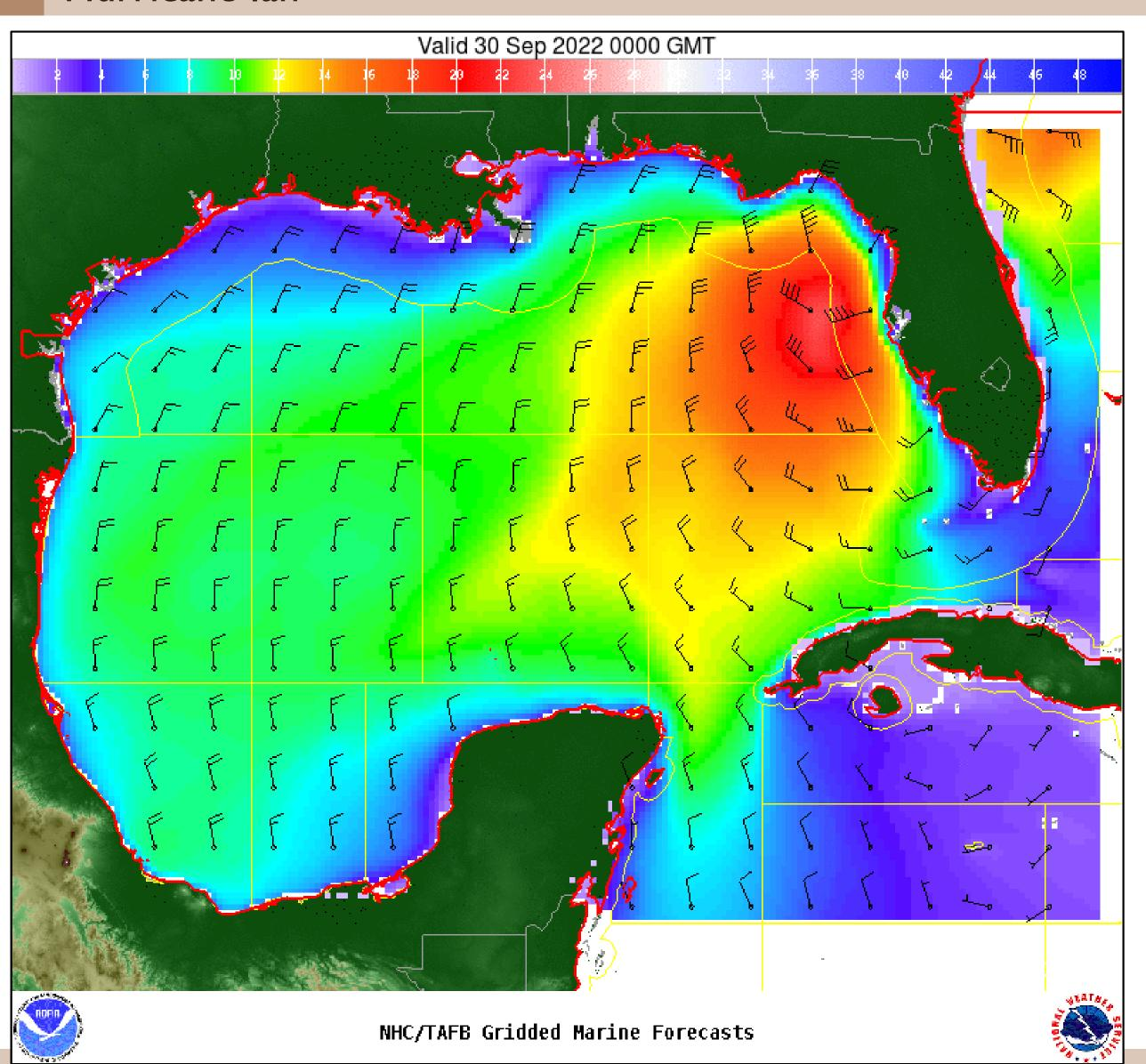
Wave heights are in feet



Significant Wave Height (ft)

Tropical Analysis and Forecast Branch NWS National Hurricane Center

Hurricane lan



72 Hour Forecast

5pm Thu, Sept 29

Peak Winds: 75 kt

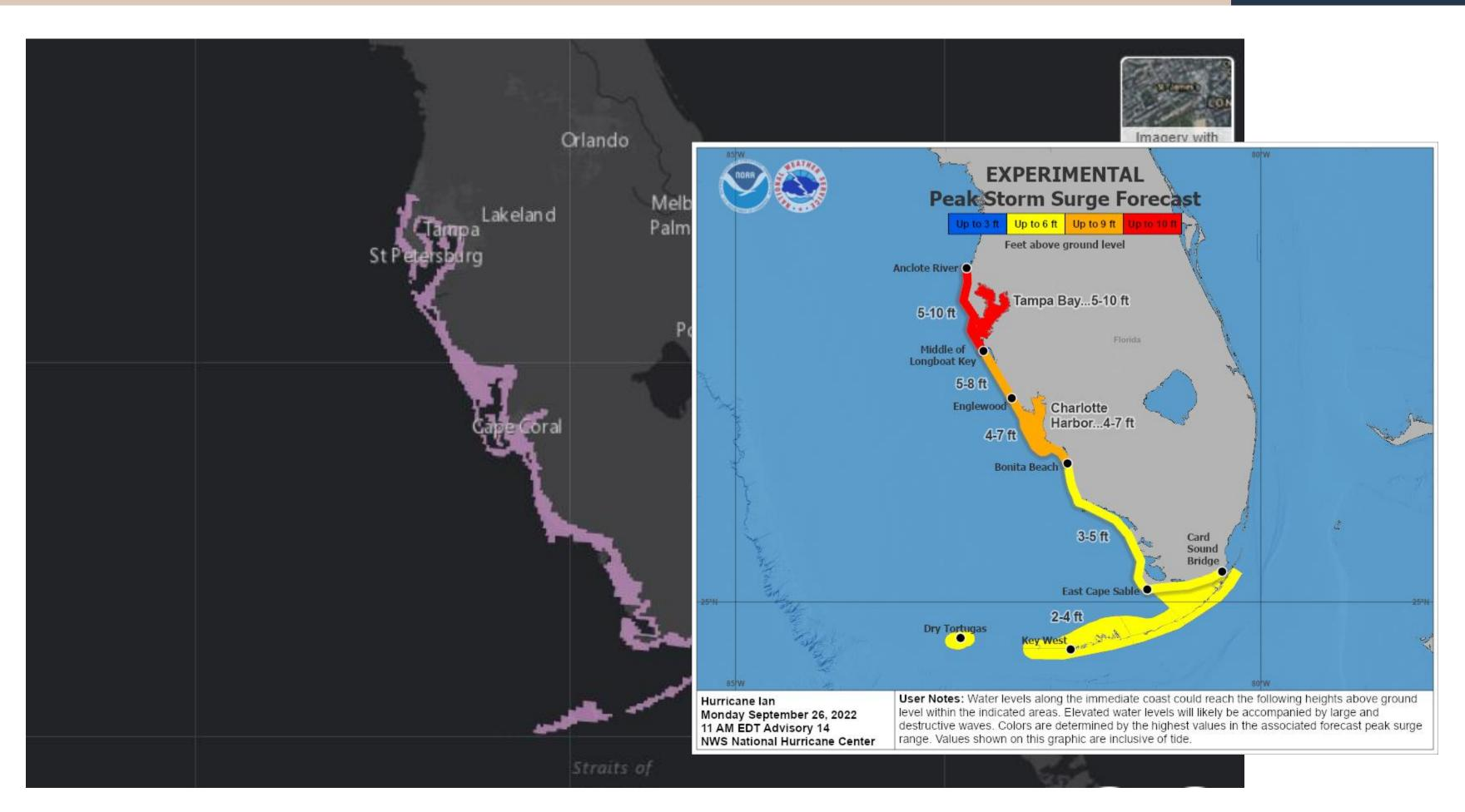
Peak Seas:25 ft

Wave heights are in feet



Significant Wave Height (ft)

Hurricane lan



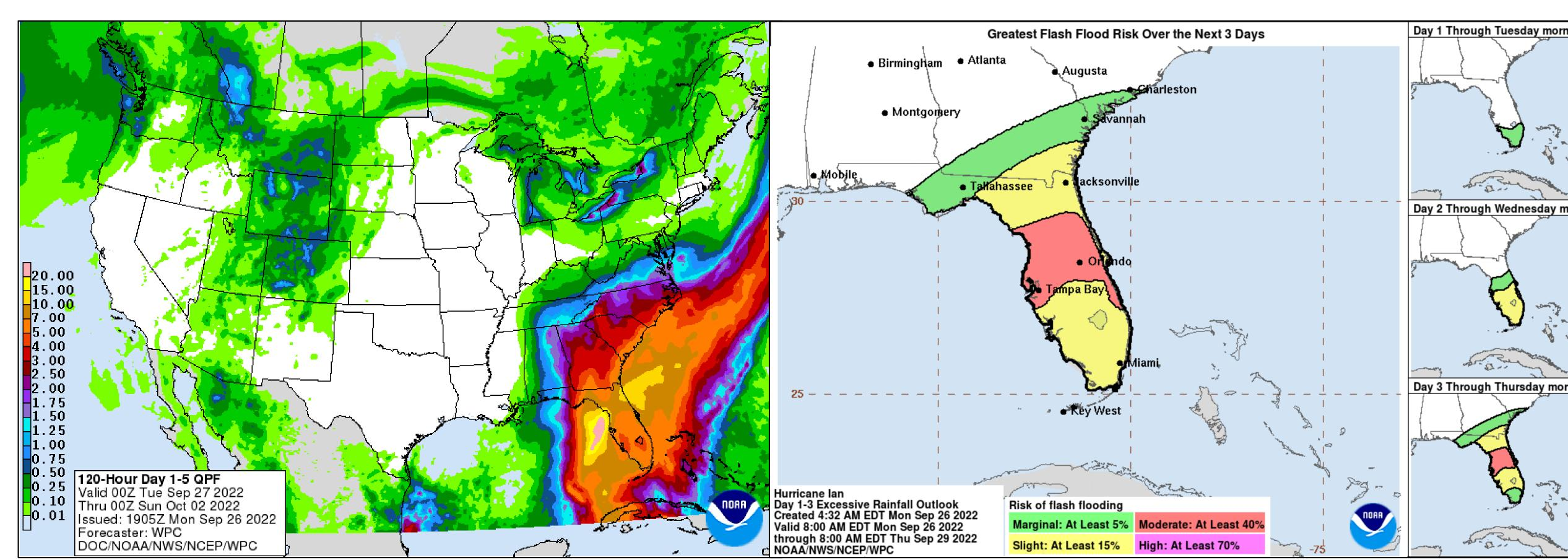
Expected Storm Total Rainfall and Chance of Rainfall Flooding

SER SERVICE

Tropical Analysis and Forecast Branch NWS National Hurricane Center

Hurricane lan

Images from NWS Weather Prediction Center



Risk of rainfall exceeding flash flood guidance within 25 miles of a point

HIGH: > 50% SLGT: 10%-20%

MDT: 20%-50% MRGL: 5%-10%

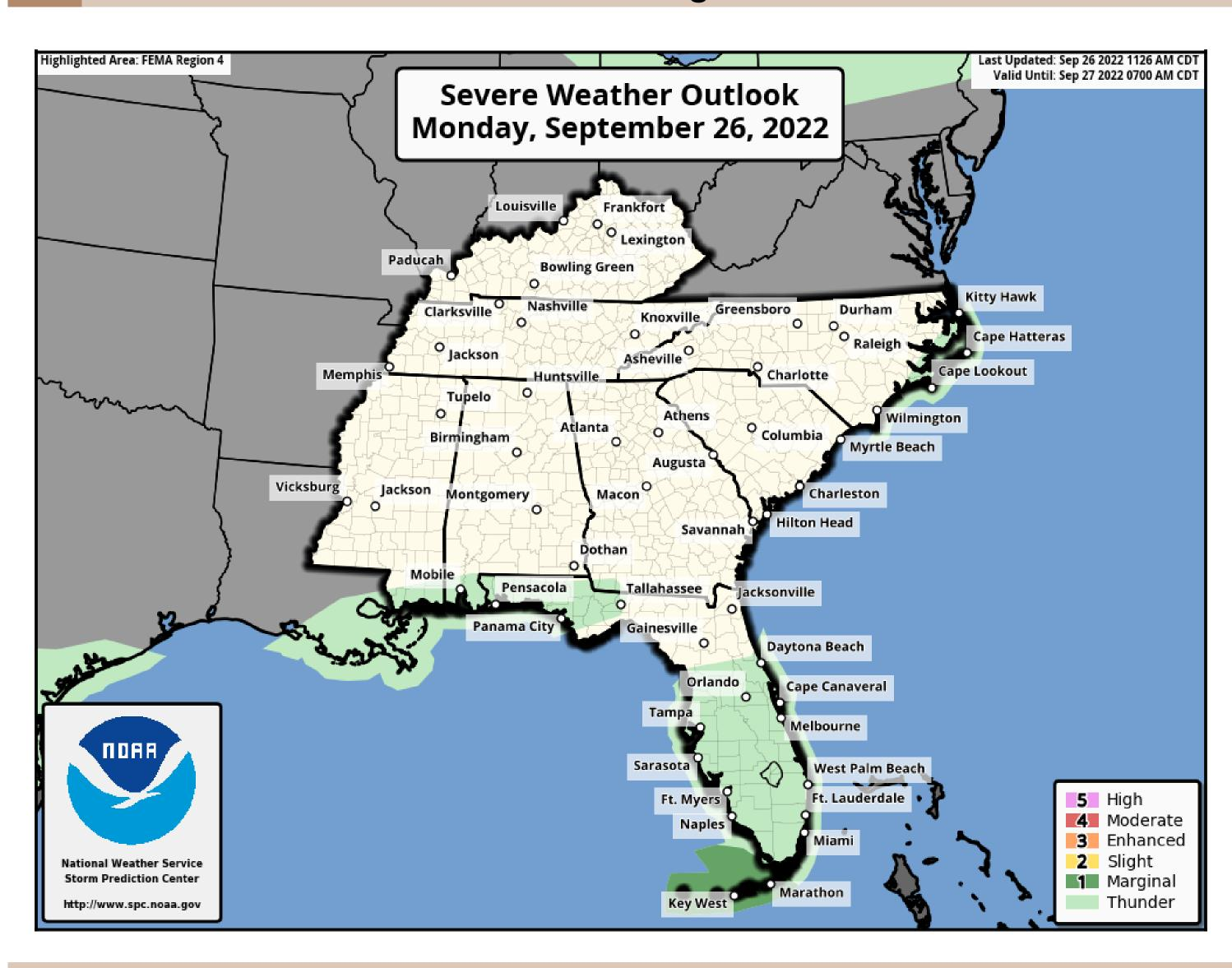
Refer to map legend for Valid Time

Tornado Outlook – Day I

Hurricane lan

Image from NWS Storm Prediction Center



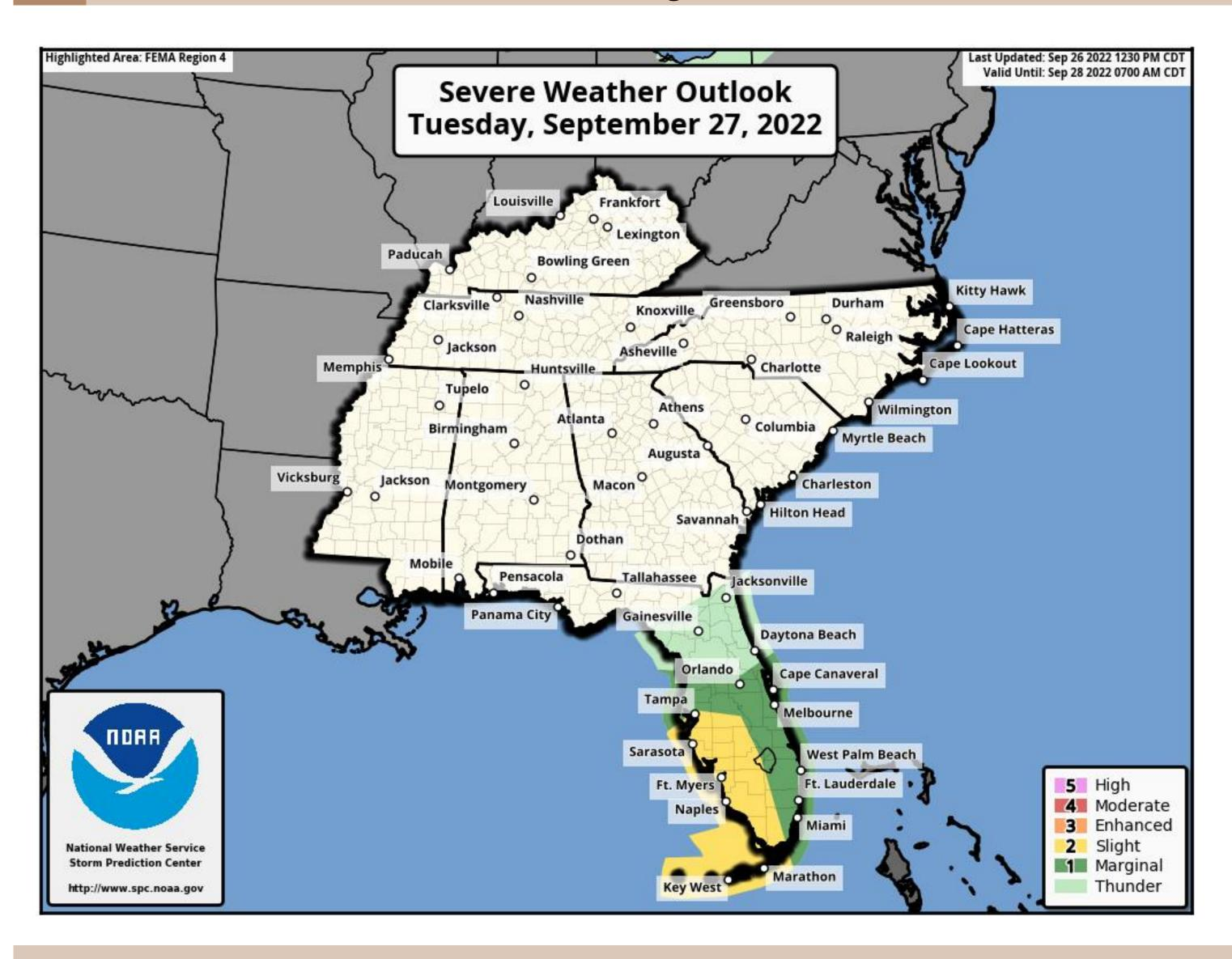


Tornado Outlook – Day 2

Hurricane lan

Image from NWS Storm Prediction Center





Hurricane lan

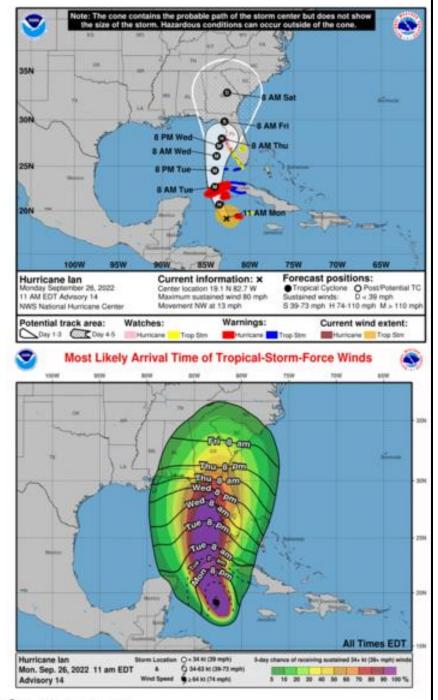


Tropical Analysis and Forecast Branch NWS National Hurricane Center



Key Messages for Hurricane Ian Advisory 14: 11:00 AM EDT Mon Sep 26, 2022

- 1. Life-threatening storm surge, hurricane-force winds, flash floods and possible mudslides are expected in portions of western Cuba beginning this evening and continuing into Tuesday. Devastating wind damage is possible where the core of lan moves across western Cuba. Efforts to protect life and property should be rushed to completion.
- Life-threatening storm surge is possible along much of the Florida west coast, with the highest risk from Fort Myers to the Tampa Bay region. Residents in these areas should listen to advice given by local officials.
- 3. Hurricane-force winds are possible in the hurricane watch area in west-central Florida beginning Wednesday morning with tropical storm conditions possible by late Tuesday. Residents in this area should ensure that they have their hurricane plan in place.
- 4. Heavy rainfall will increase across the Florida Keys and south Florida Tuesday, spreading to central and northern Florida Wednesday and Thursday, potentially causing flash, urban and small stream flooding. Significant prolonged river flooding is likely across central Florida.



For more information go to hurricanes.gov

Marine Key Messages:

Peak seas are currently near 27 ft in the NW Caribbean

Gulf of Mexico

- Once Ian emerges off the Cuba coast, seas are expected to build to near 35 ft in the eastern Gulf on Tue night and Wed
- Expect seas to drop below 12 ft late in the week with conditions improving by the weekend

SW N Atlantic (off the Florida coast)

- Seas will build to near 20 ft on Thu and into Thu night
- Seas will improve by the weekend



HURRICANE IAN BRIEFING

You can contact the Tropical Analysis and Forecast Branch at 305-229-4424

The Next Briefing Will Be: Tuesday9:00 AM EDT

You can always find get the latest graphics and information for this storm at www.hurricanes.gov