IMPACTS FOR D7

Winds/US Coast – Extreme

Winds/SRR – Extreme

Waves/US Coastal - Extreme

Waves/SRR – Extreme

through next 5 days

US Storm Surge – Extreme

US Rainfall/Flash Flooding – Extreme

US Tornadoes – High

HURRICANE HELENE BRIEFING



9:00 AM EDT

Thursday, September 26, 2024
Prepared by:

Keren Rosado-Vázquez

Tropical Analysis and Forecast Branch NWS National Hurricane Center



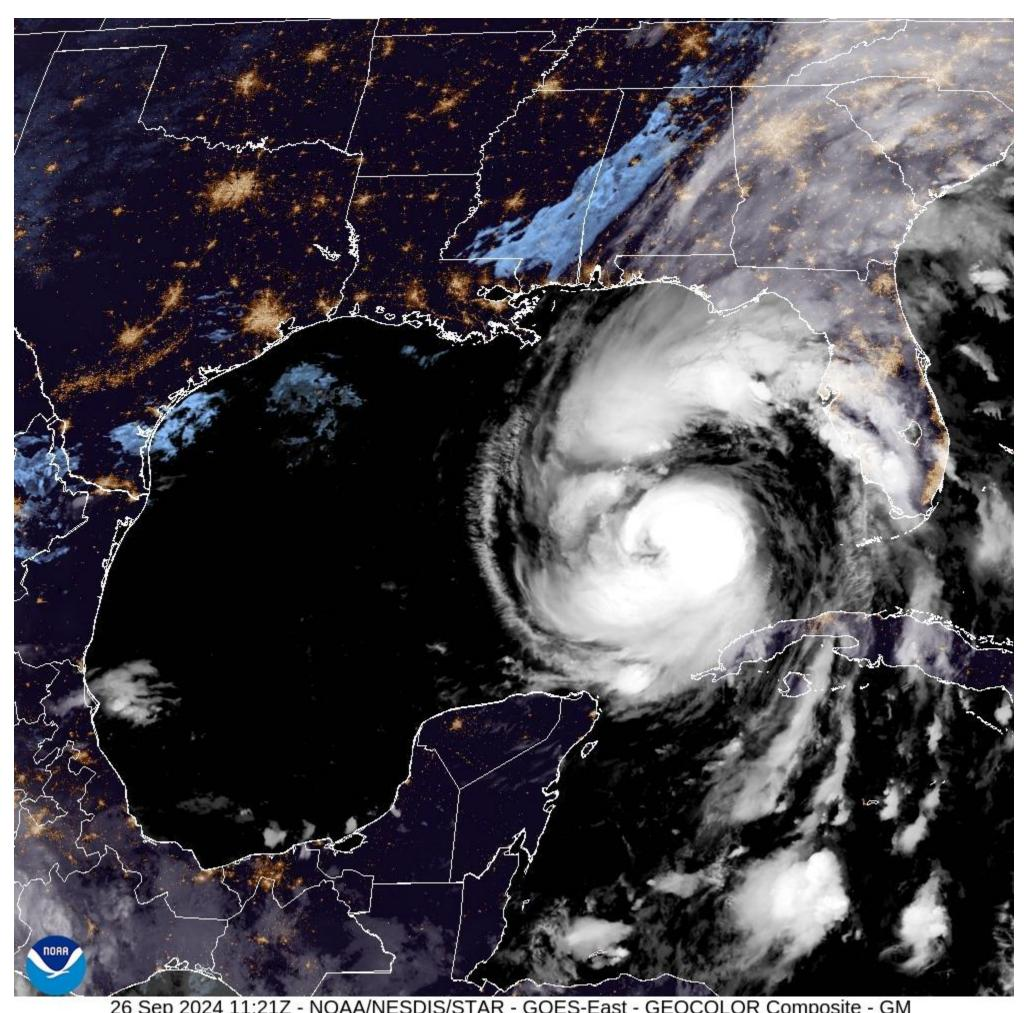
Changes Since The Last Briefing

Hurricane Helene



Tropical Analysis and Forecast Branch NWS National Hurricane Center

- -Helene is now a Category 2 hurricane.
- -Helene will likely rapidly intensify and be Category 3 or 4 at the time of landfall.
- -Storm Surge peak values were raised.
- -Flooding Rain threat has increased for portions of the Florida Panhandle.

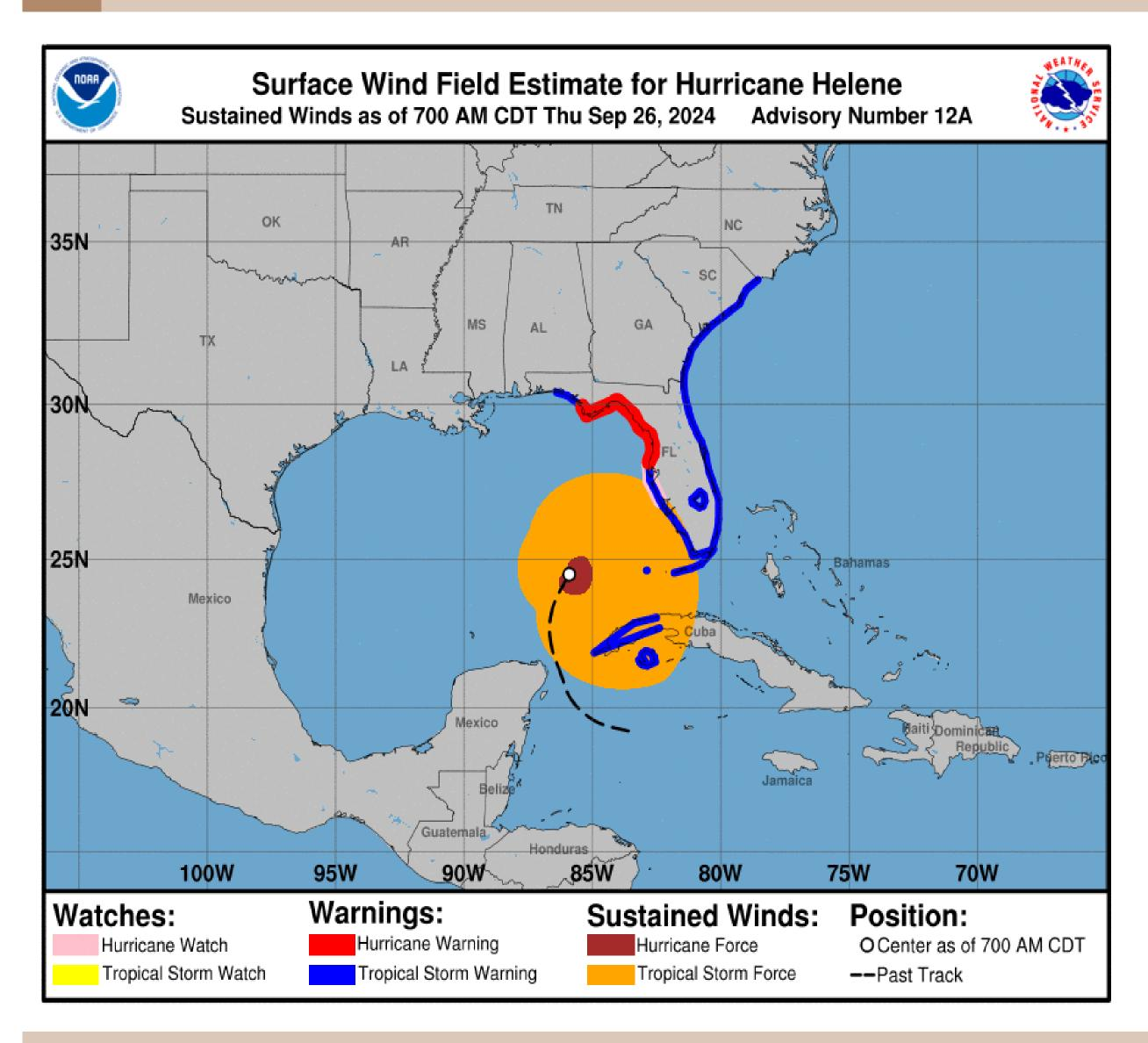


26 Sep 2024 11:21Z - NOAA/NESDIS/STAR - GOES-East - GEOCOLOR Composite - GM

Situation Overview

Hurricane Helene





...HELENE BECOMES A CATEGORY 2 HURRICANE WITH SIGNIFICANT ADDITIONAL STRENGTHENING EXPECTED BEFORE LANDFALL IN FLORIDA...
...PREPARATIONS TO PROTECT LIFE AND PROPERTY SHOULD BE RUSHED TO COMPLETION...

SUMMARY OF 800 AM EDT... INFORMATION

LOCATION...24.5N 85.9W
ABOUT 280 NM...SW OF TAMPA FLORIDA
ABOUT 320 NM...S OF APALACHICOLA FLORIDA
MAXIMUM SUSTAINED WINDS...85 KT
PRESENT MOVEMENT...NNE AT 10 KT

SIZE

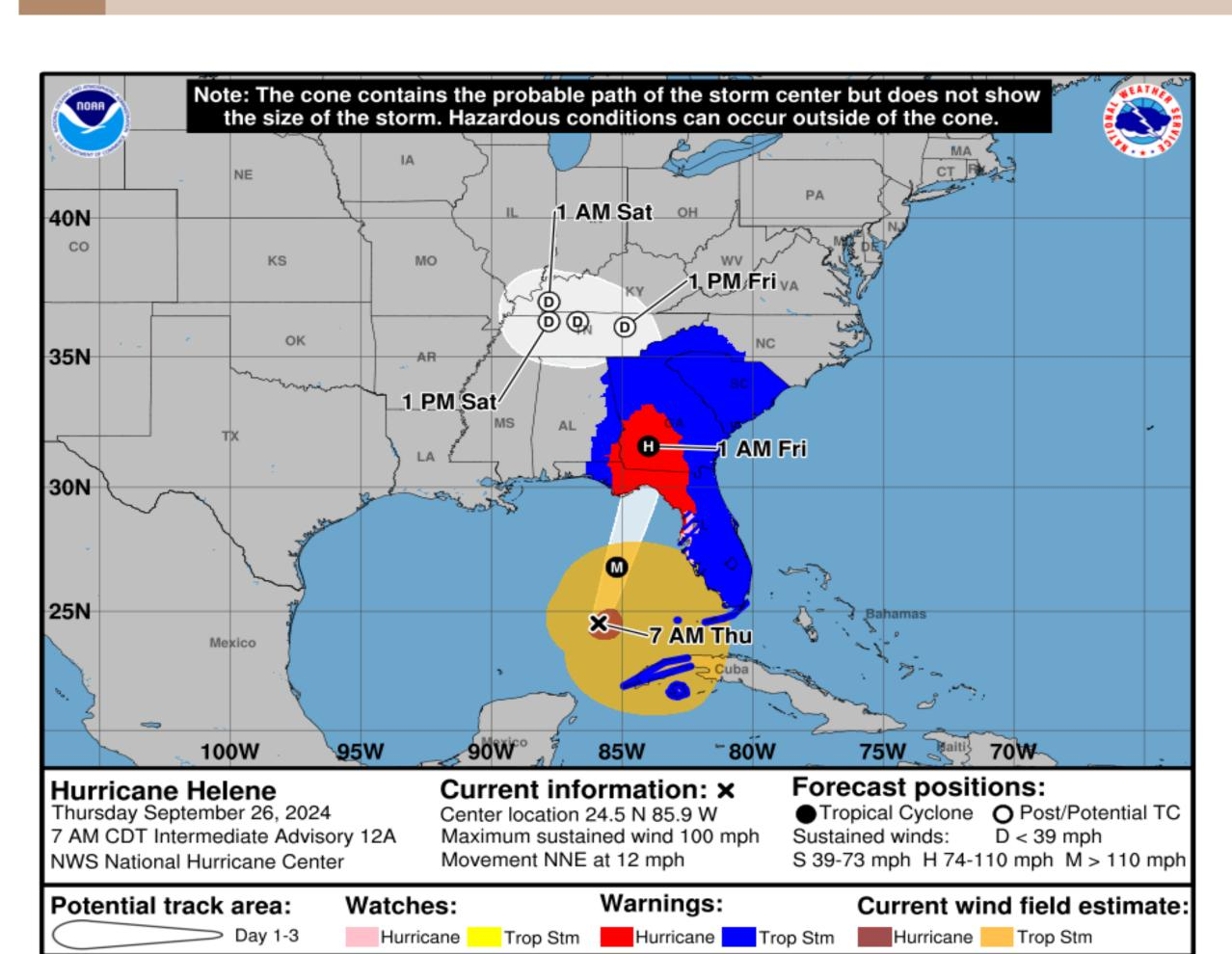
64 KT..... 50NE 50SE 30SW 0NW.

34 KT.....250NE 300SE 100SW 120NW.

12 FT SEAS..240NE 270SE 150SW 180NW.

Forecast Information

Hurricane Helene



NOTE: Do not focus on the exact track. Impacts can occur well outside the area enclosed by the cone.



Tropical Analysis and Forecast Branch NWS National Hurricane Center

- Helene's motion toward the north-northeast is expected to continue with a significant increase in forward speed during the next 24 hours.
- On the forecast track, Helene will move across the eastern Gulf of Mexico today and cross the Florida Big Bend coast this evening.
- Additional strengthening is forecast, and Helene is expected to be Category 3 or 4 when it reaches the Florida Big Bend coast this evening.
- Weakening is expected after landfall, but Helene's fast forward speed will allow strong, damaging winds, especially in gusts, to penetrate well inland across the southeastern United States, including over the higher terrain of the southern Appalachians.
- Current center forecast positions through the next 5 days (if applicable) illustrated by dots
- White swath of potential track error added to each side of the forecast track through day 3
- Hatched swatch of potential track error added to each side of the forecast track days 4-5

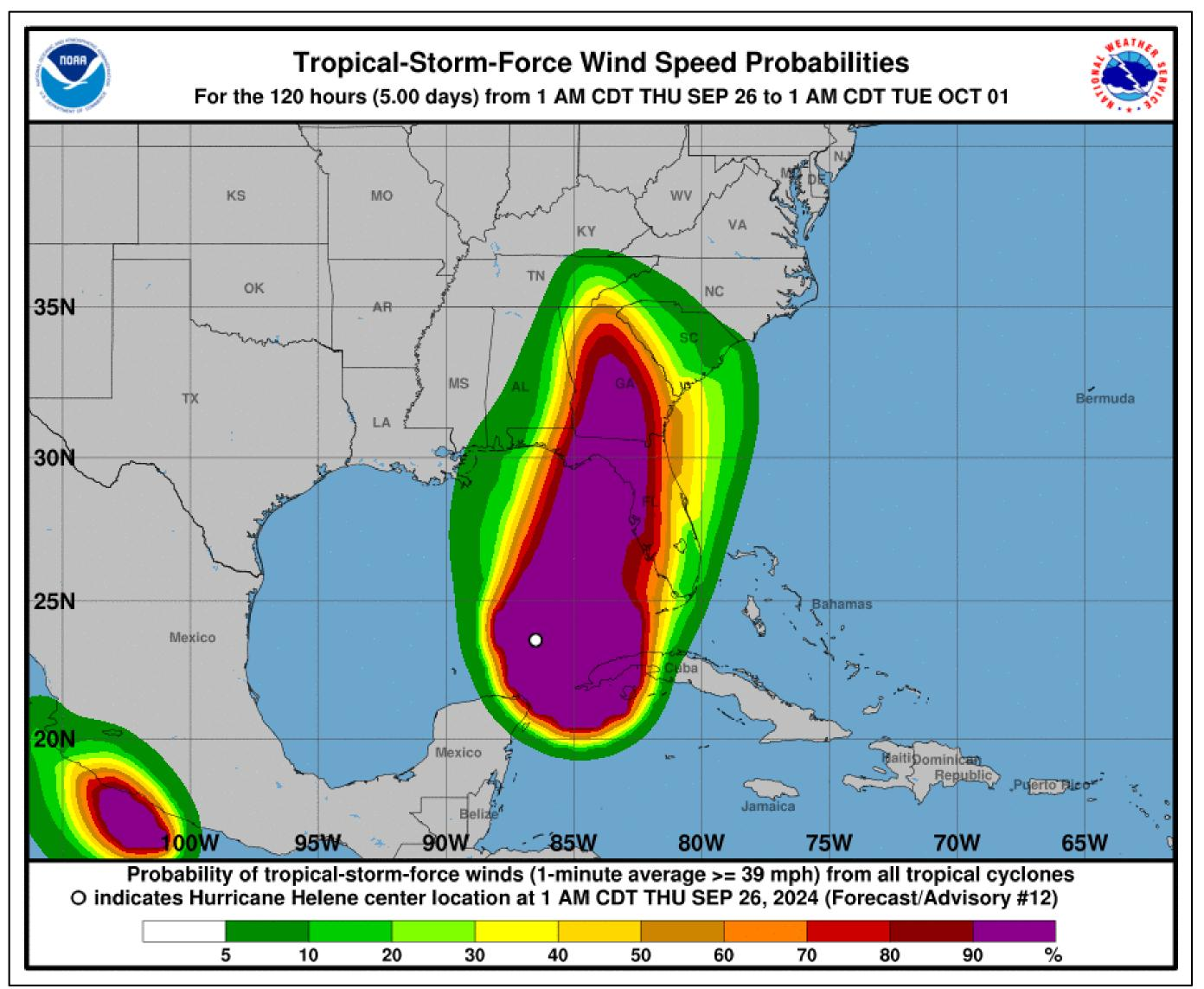
^{**} Swaths are calculated using average track errors and actual track may be well inside, or possibly outside the potential track areas indicated.

T.S. Wind Speed Probabilities

Hurricane Helene



Tropical Analysis and Forecast Branch NWS National Hurricane Center



- MARATHON 27%
- KEY WEST FL 48%
- NAPLES 66%
- **FT MYERS 79%**
- **VENICE 84%**
- **TAMPA FL 87%**
- **CEDAR KEY 96%**

W PALM BEACH 24%
FT PIERCE 33%
PATRICK AFB 33%
COCOA BEACH 42%
DAYTONA BEACH 47%

JACKSONVILLE 73%
MAYPORT 64%
KINGS BAY 66%
SAVANNAH 48%
CHARLESTON 29%

FT LAUDERDALE 19%

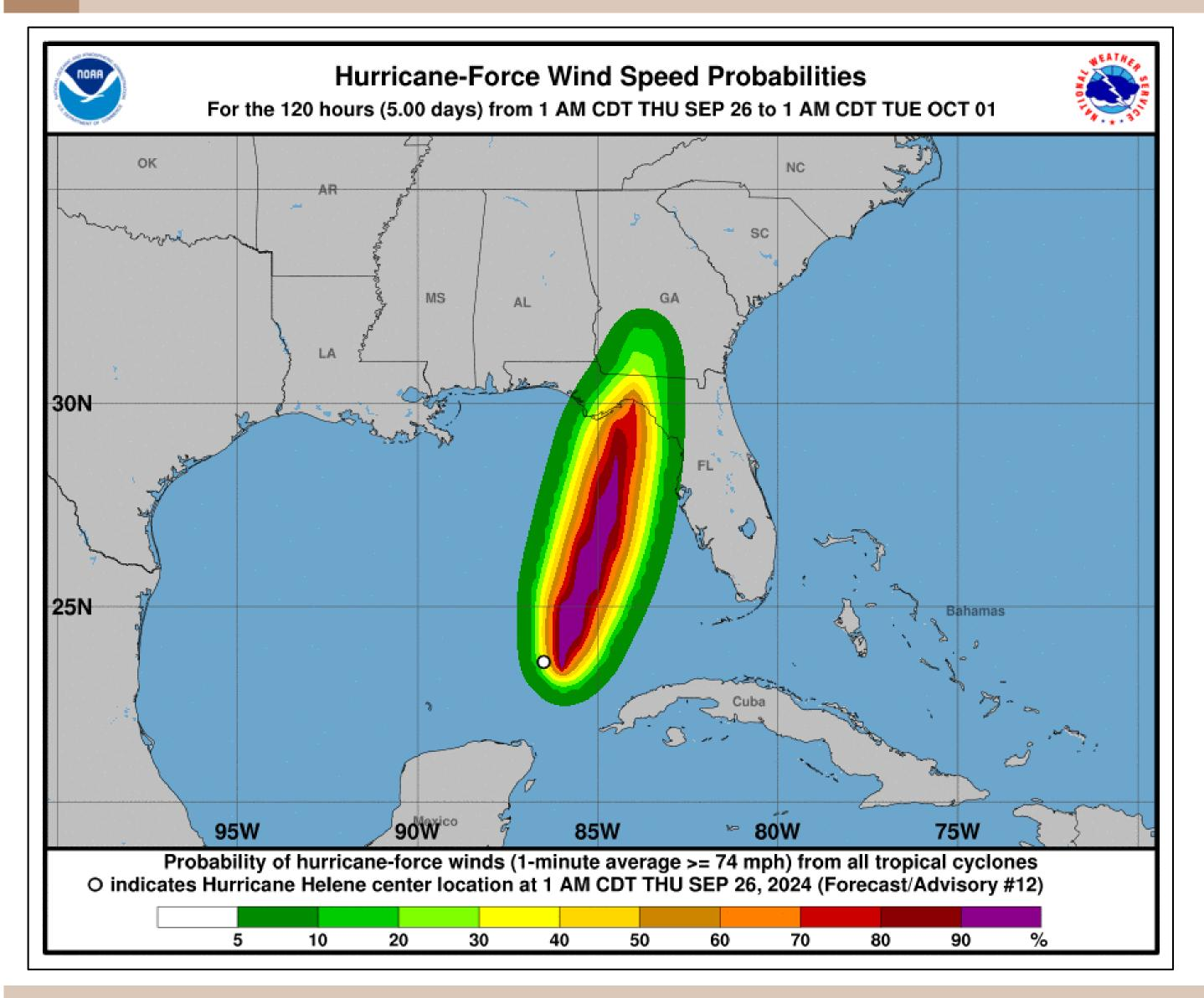
GREEN - Probabilities
have decreased
RED - Probabilities
have gone up
BLACK - Probabilities
unchanged
Locations boldfaced &
underlined - At least
50% chance of TS
Winds

- Probabilities of sustained tropical storm force winds (34 kt to 63 kt) over the next 5 days, based off this cyclone's wind radii and track.
- Clear or dark green are the lowest chances of 0-30%. Yellow to orange is 31-70%. Red through purple are the highest probabilities of 71%-100%.

Hurricane Wind Speed Probabilities

Hurricane Helene





- ST MARKS 39%
- APALACHICOLA 36%
- PANAMA CITY FL 5%

GREEN - Probabilities have decreased

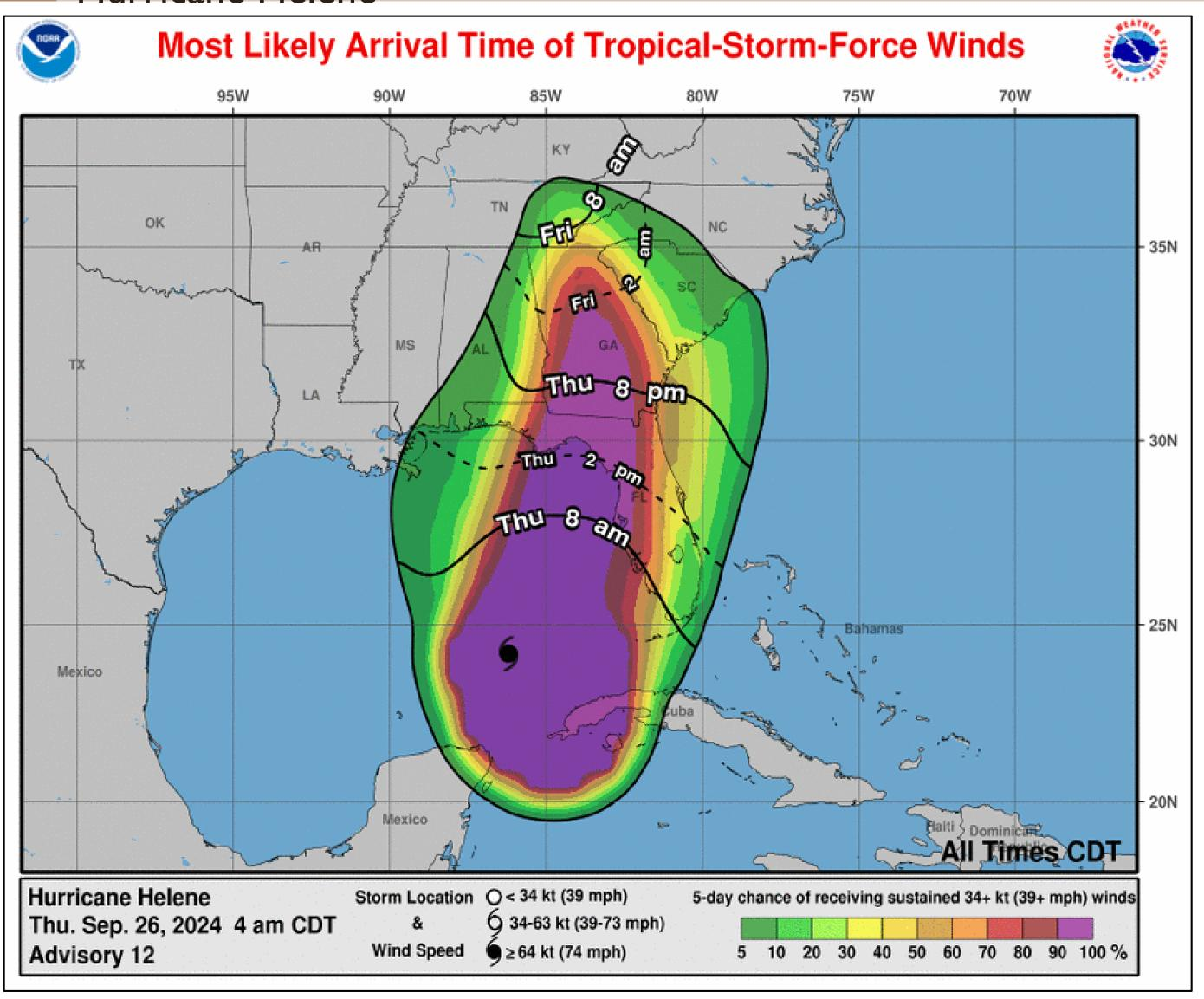
RED - Probabilities have gone up

BLACK - Probabilities unchanged

Locations boldfaced
& underlined - At least

- Probabilities of sustained hurricate force winds (64 kt +) over the next 5 days, based off this cyclone's wind radii and track.
- Clear or dark green are the lowest chances of 0-30%.
- Yellow to orange is 31-70%
- Red through purple are the highest probabilities of 71%-100%
- See the color bar below the image for more details.

Hurricane Helene

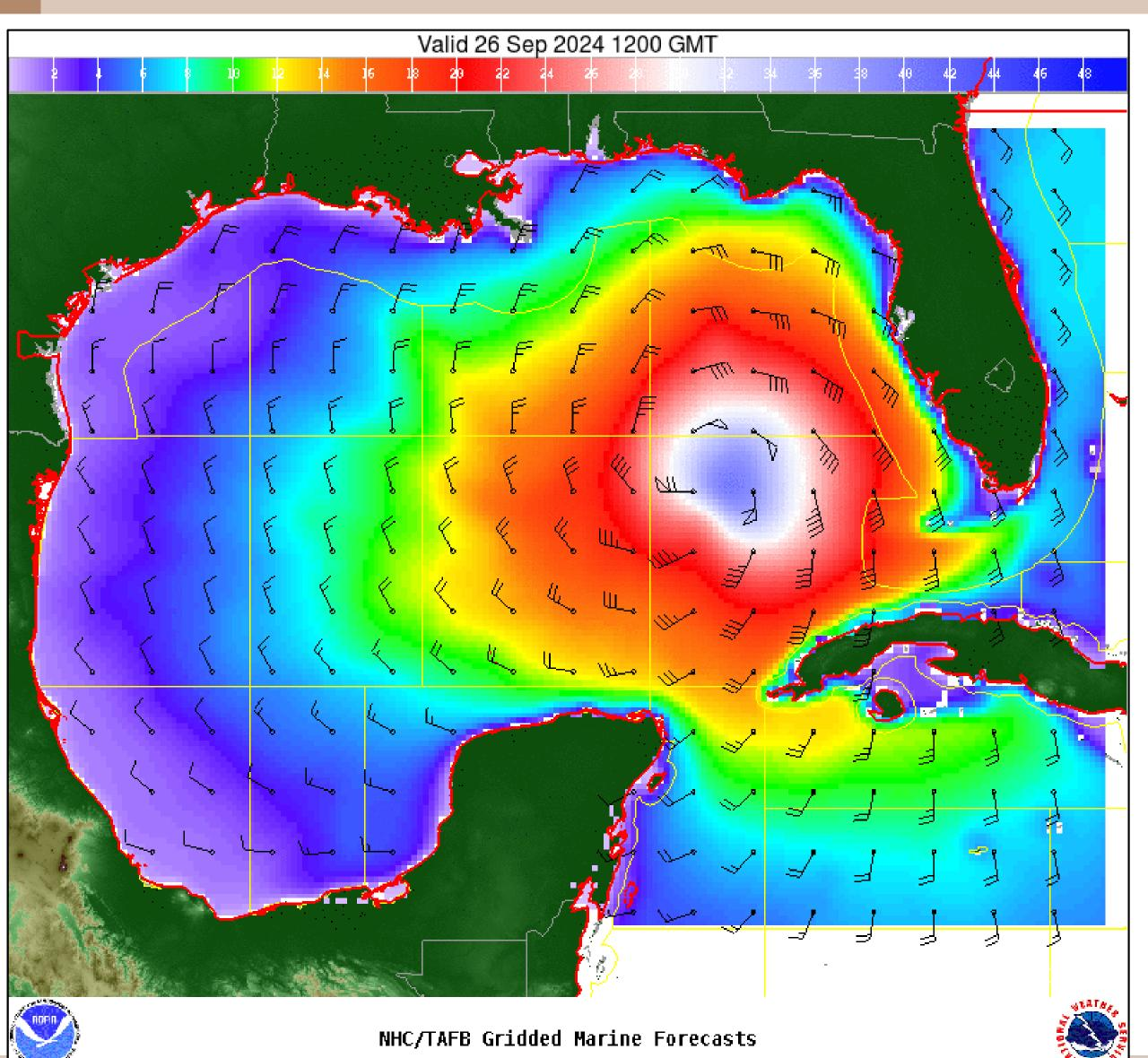


- FL Keys/SW Florida On going
- Tampa Imminent
- Big Bend/FL Panhandle This afternoon
- NE Florida/Georgia Late this afternoon
- The most likely time of arrival of Tropical Storm Force Winds (34kt to 63 kt) for this cyclone based off the current track and wind radii.
- Clear or dark green are the lowest chances of 0-30%.
- Yellow to orange is 31-70%
- Red through purple are the highest probabilities of 71%-100%
- See the color bar below the image for more details.

Hurricane Helene



Tropical Analysis and Forecast Branch NWS National Hurricane Center



Current Conditions

Thursday, September 26 at 8:00 AM EDT

Peak Winds: 85 kt

Peak Seas: 35 ft

Wave heights are in feet

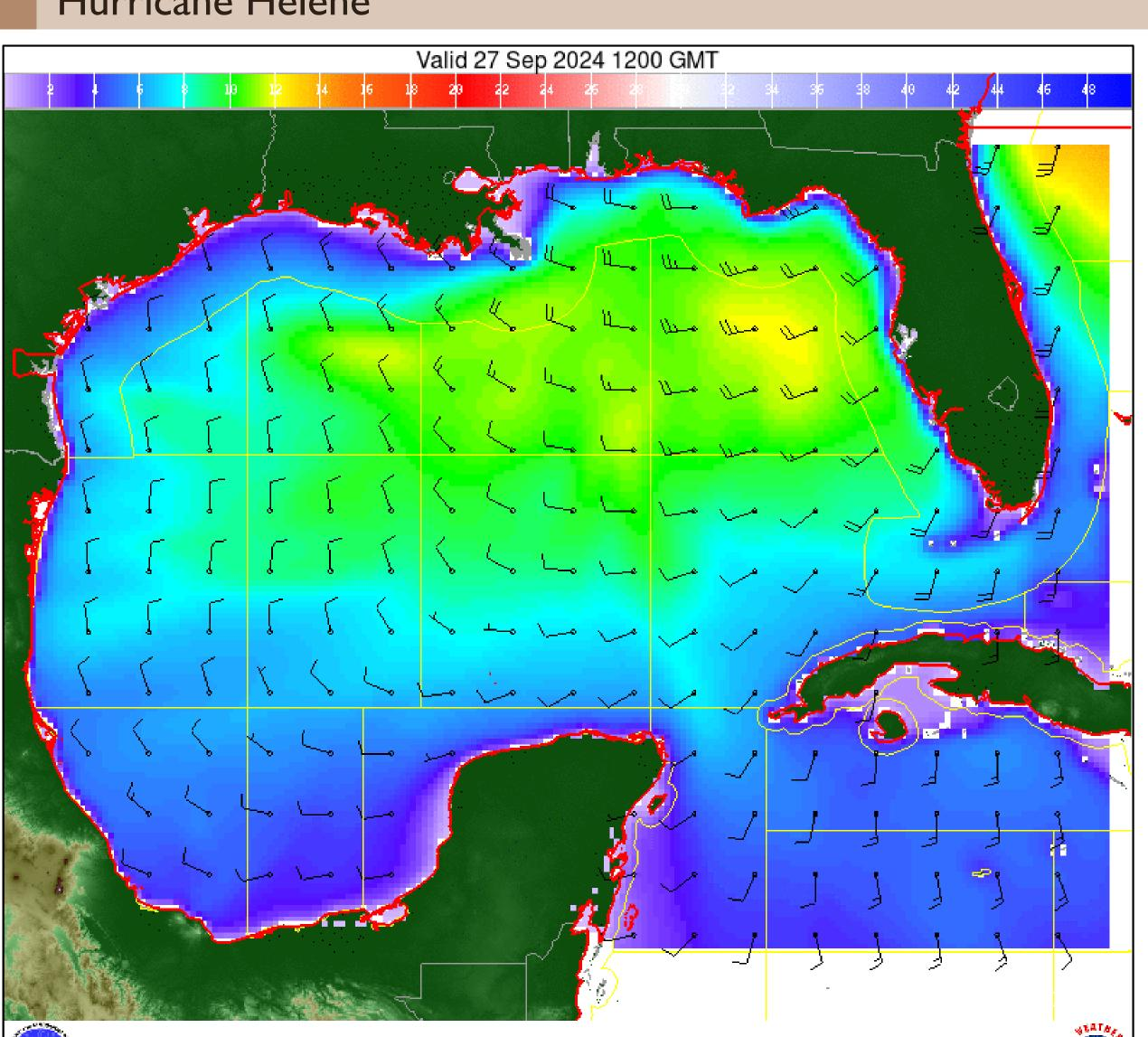


Significant Wave Height (ft)

Hurricane Helene



Tropical Analysis and Forecast Branch NWS National Hurricane Center



NHC/TAFB Gridded Marine Forecasts

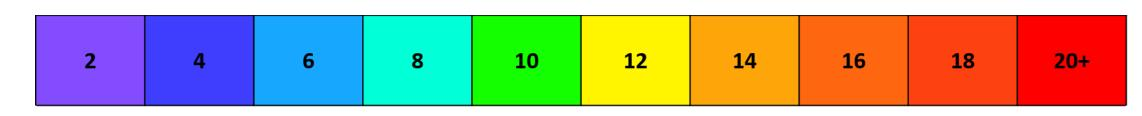
24 Hour Forecast

Friday, September 27 at 8:00 AM EDT

Peak Winds: 25 kt

Peak Seas: 13 ft

Wave heights are in feet

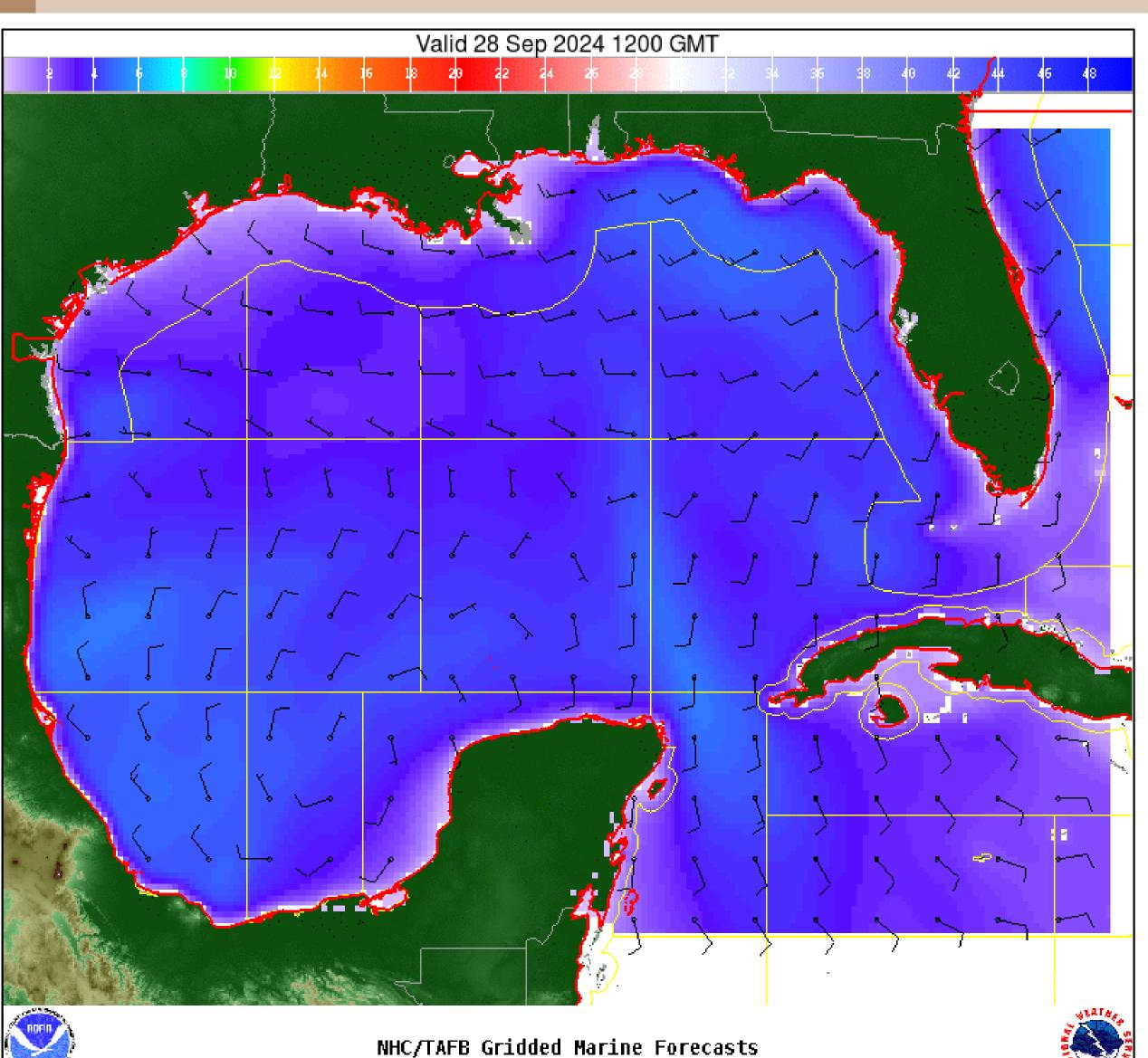


Significant Wave Height (ft)

Hurricane Helene



Tropical Analysis and Forecast Branch NWS National Hurricane Center



48 Hour Forecast

Saturday, September 28 at 8:00 AM EDT

Peak Winds: 15 kt

Peak Seas: 5 ft

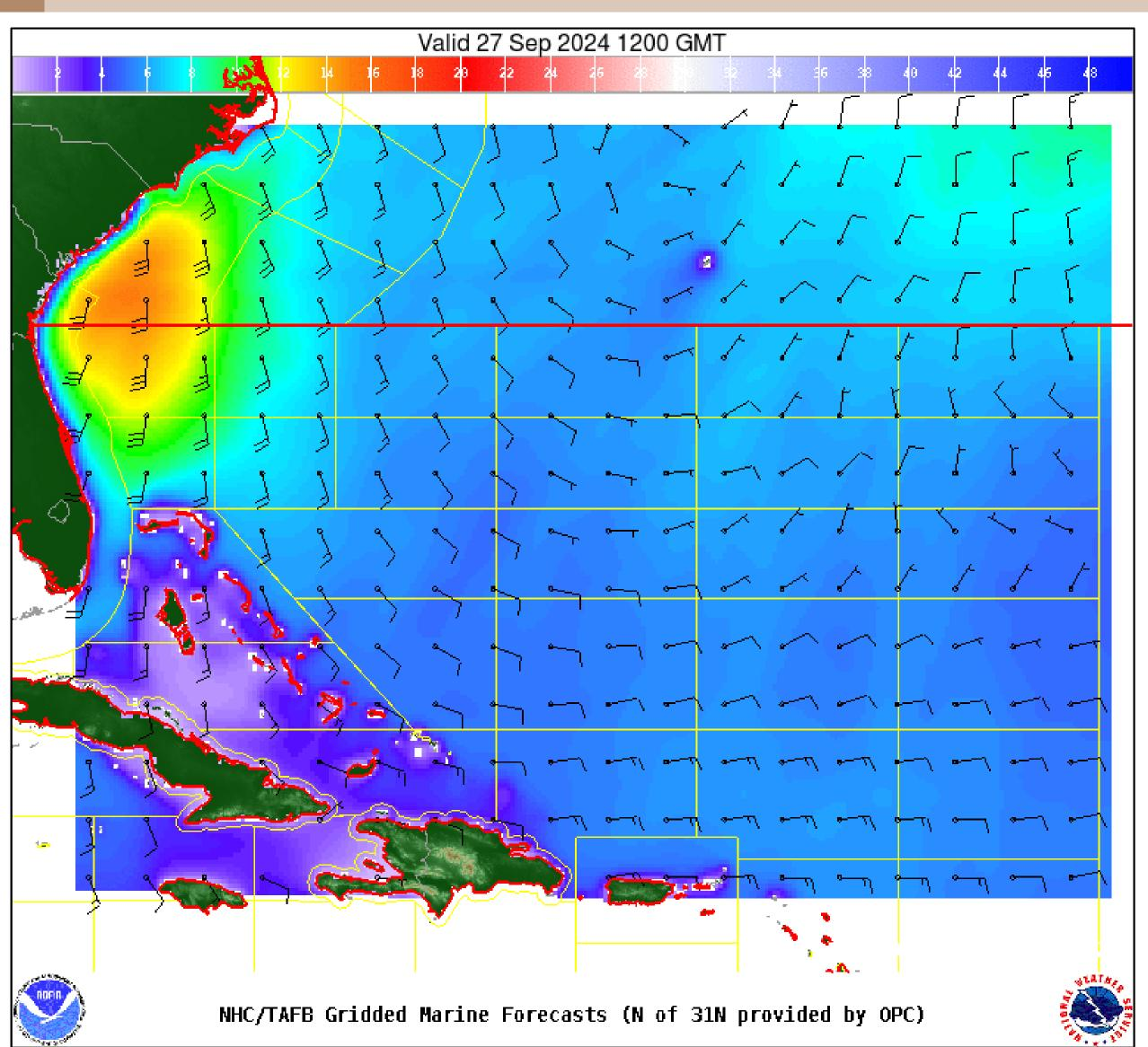
Wave heights are in feet



Significant Wave Height (ft)

Tropical Analysis and Forecast Branch NWS National Hurricane Center

Hurricane Helene



24 Hour Forecast

Friday, September 27 at 8:00 AM EDT

Peak Winds: 30 kt

Peak Seas: 15 ft

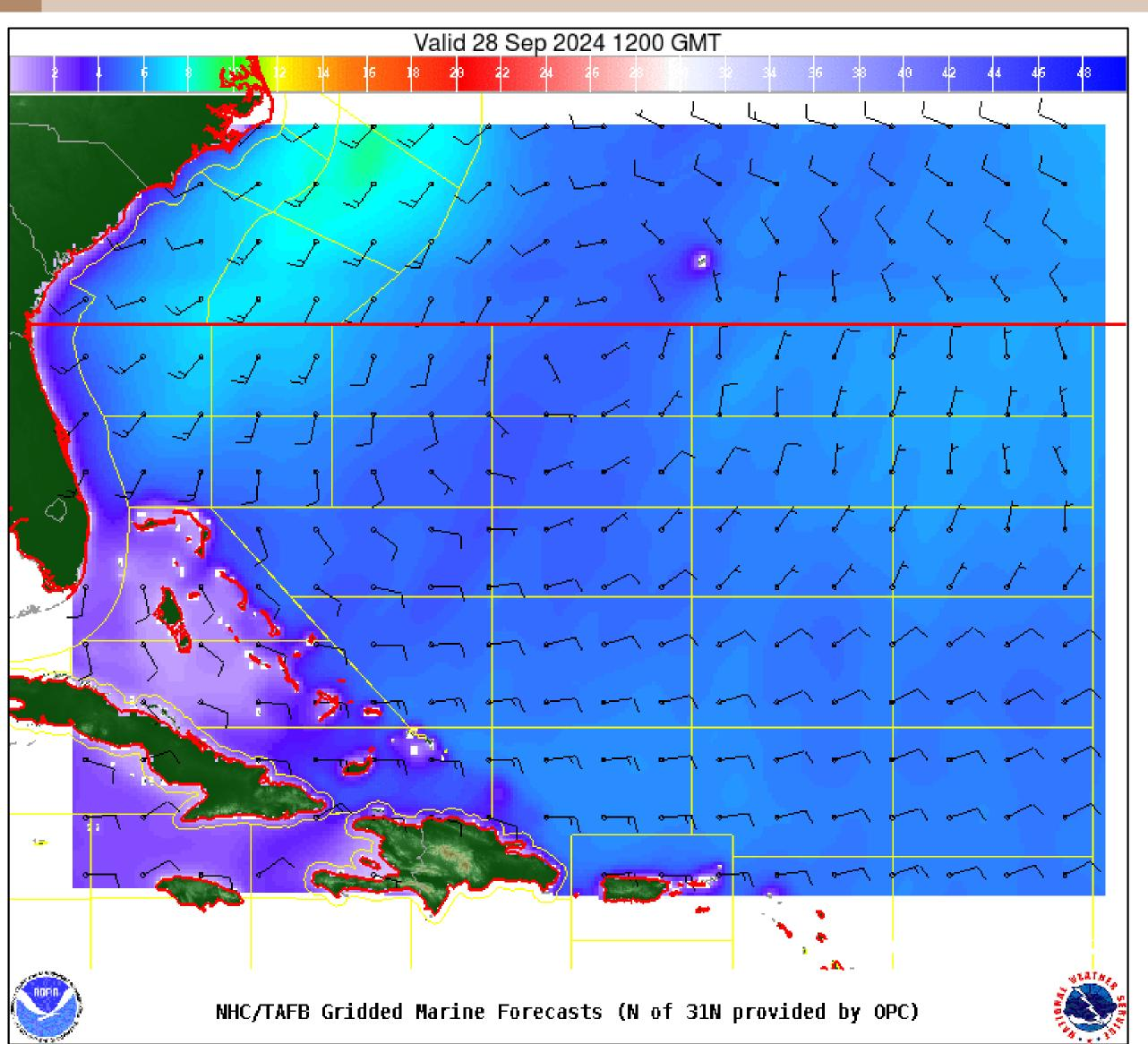
Wave heights are in feet



Significant Wave Height (ft)

Tropical Analysis and Forecast Branch NWS National Hurricane Center

Hurricane Helene



48 Hour Forecast

Saturday, September 28 at 8:00 AM EDT

Peak Winds: 15 kt

Peak Seas: 9 ft

Wave heights are in feet



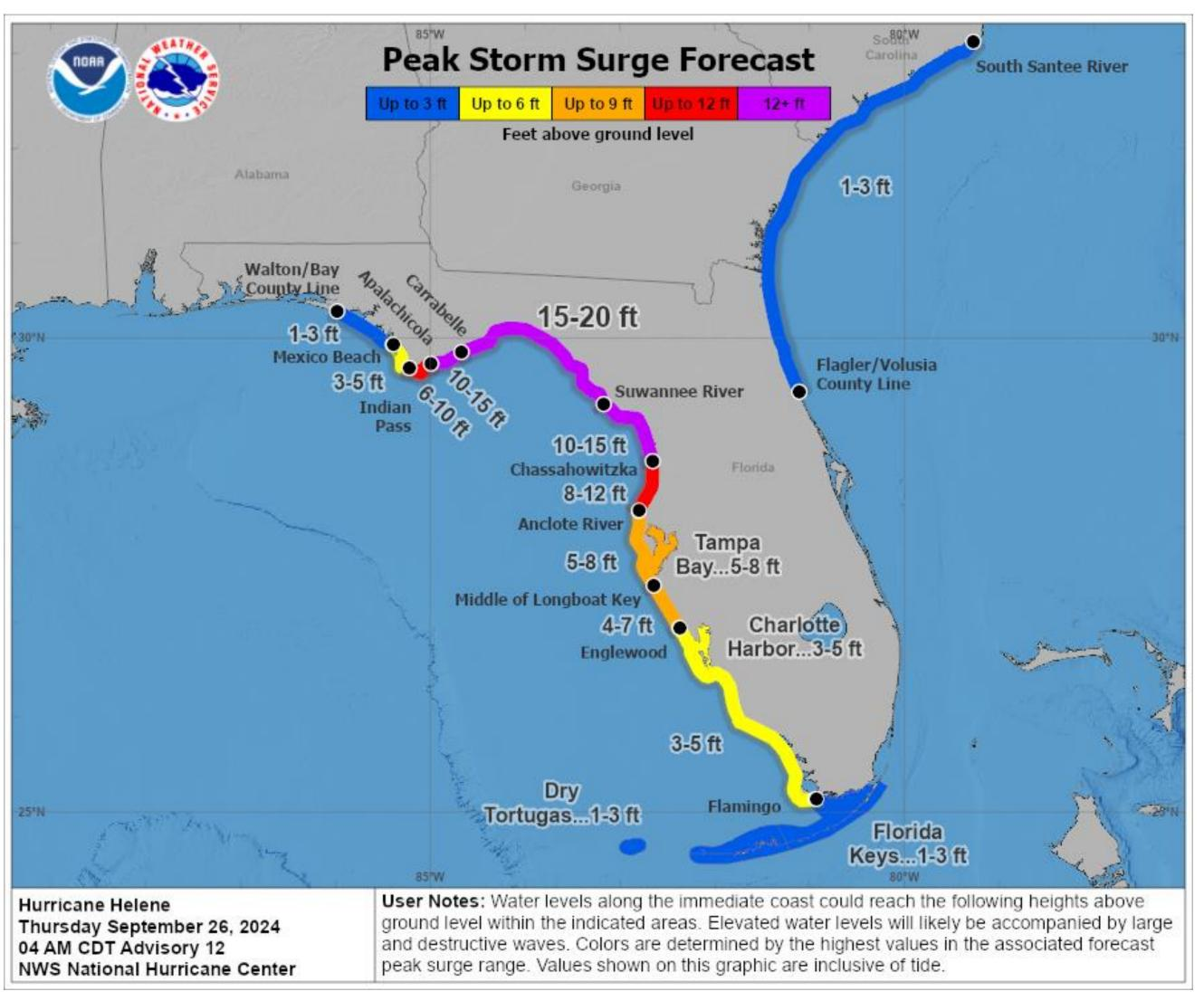
Significant Wave Height (ft)

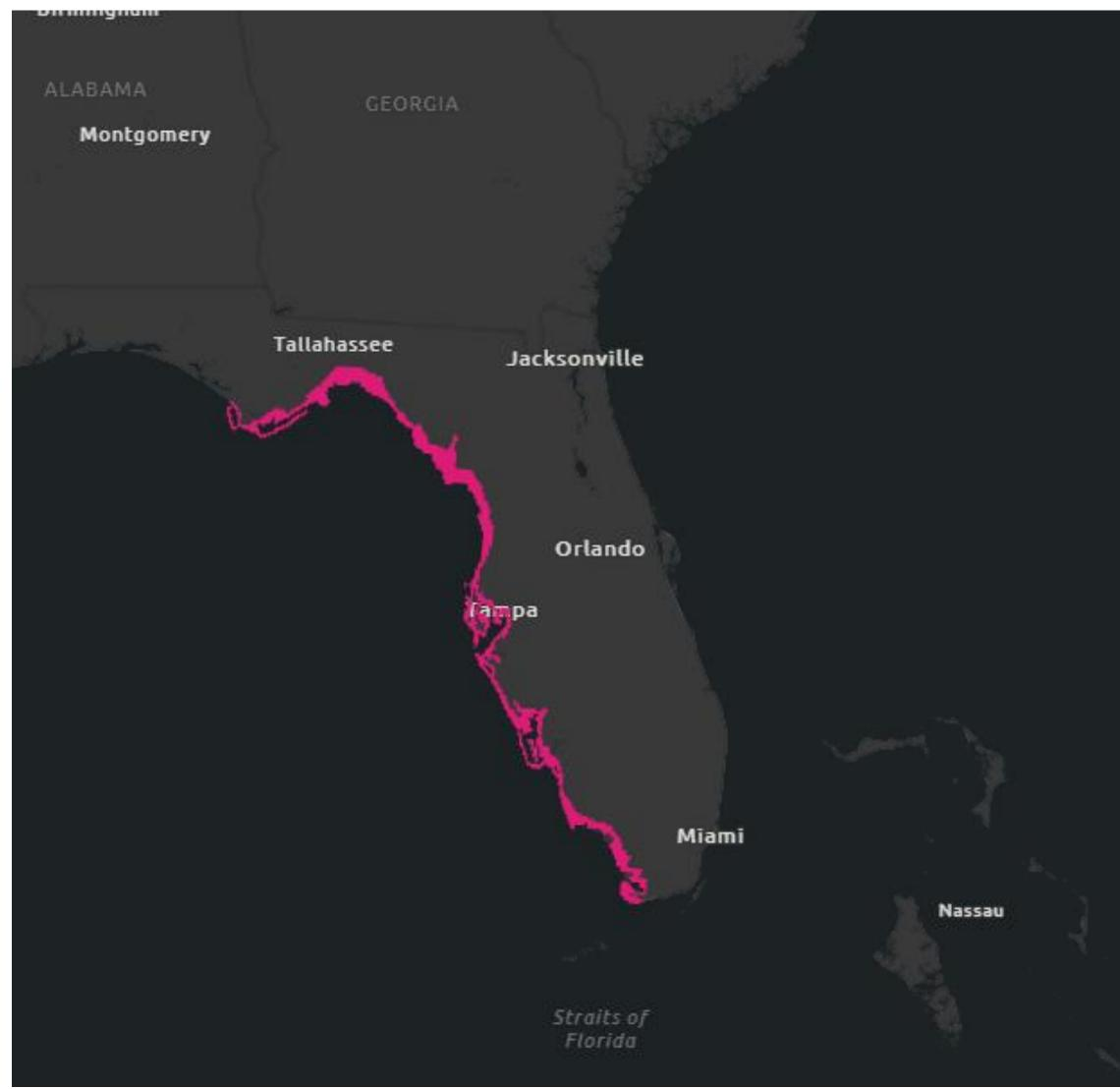
Potential Peak Storm Surge / Watches and Warnings



Tropical Analysis and Forecast Branch NWS National Hurricane Center

Hurricane Helene





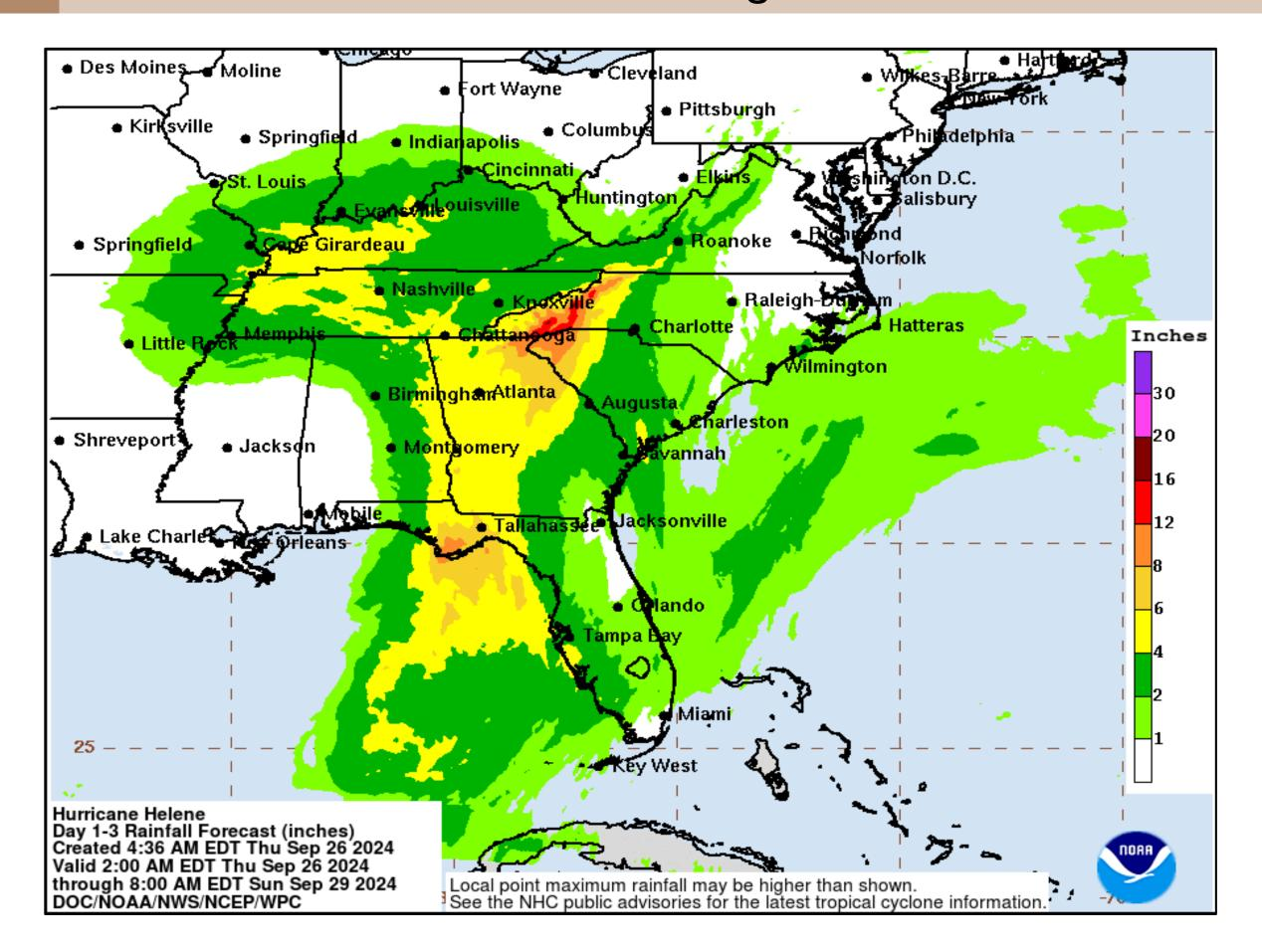
Expected Storm Total Rainfall and Chance of Rainfall Flooding

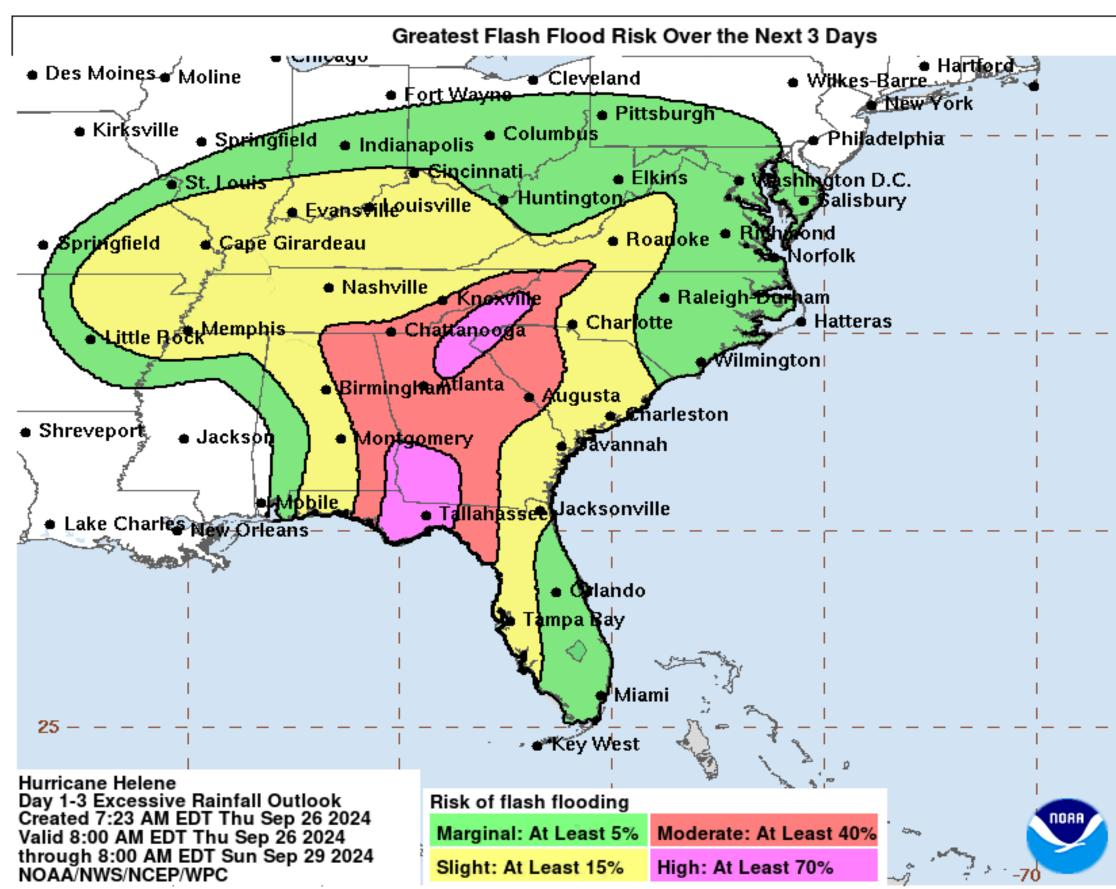
EATHER SERVICE

Tropical Analysis and Forecast Branch NWS National Hurricane Center

Hurricane Helene

Images from NWS Weather Prediction Center





Risk of rainfall exceeding flash flood guidance within 25 miles of a point

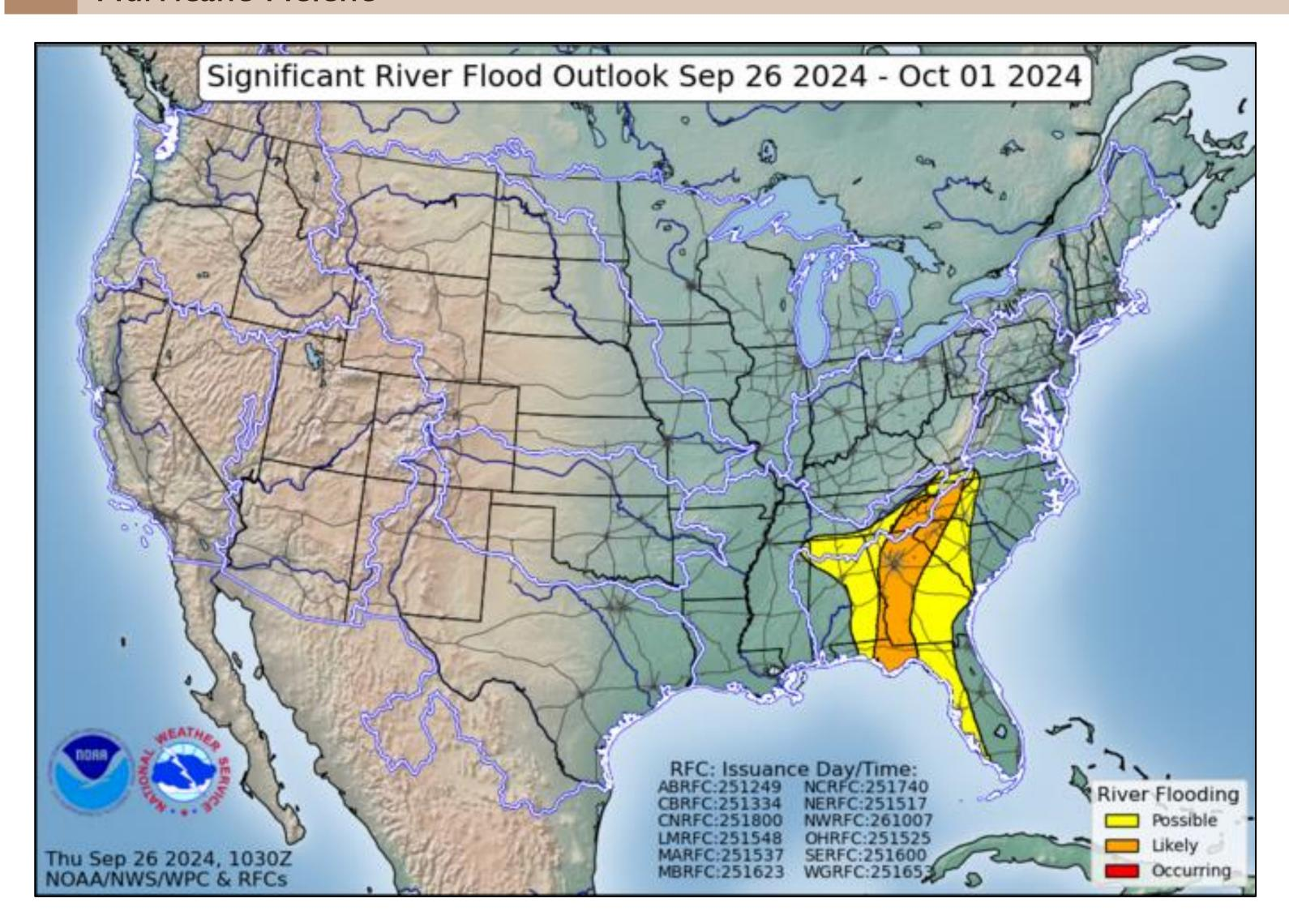
HIGH: > 50% SLGT: 10%-20%

MDT: 20%-50% MRGL: 5%-10%

Refer to map legend for Valid Time

Tropical Analysis and Forecast Branch NWS National Hurricane Center

Hurricane Helene



Possible river flooding in FL, GA, AL, and SC after Helene passes through.

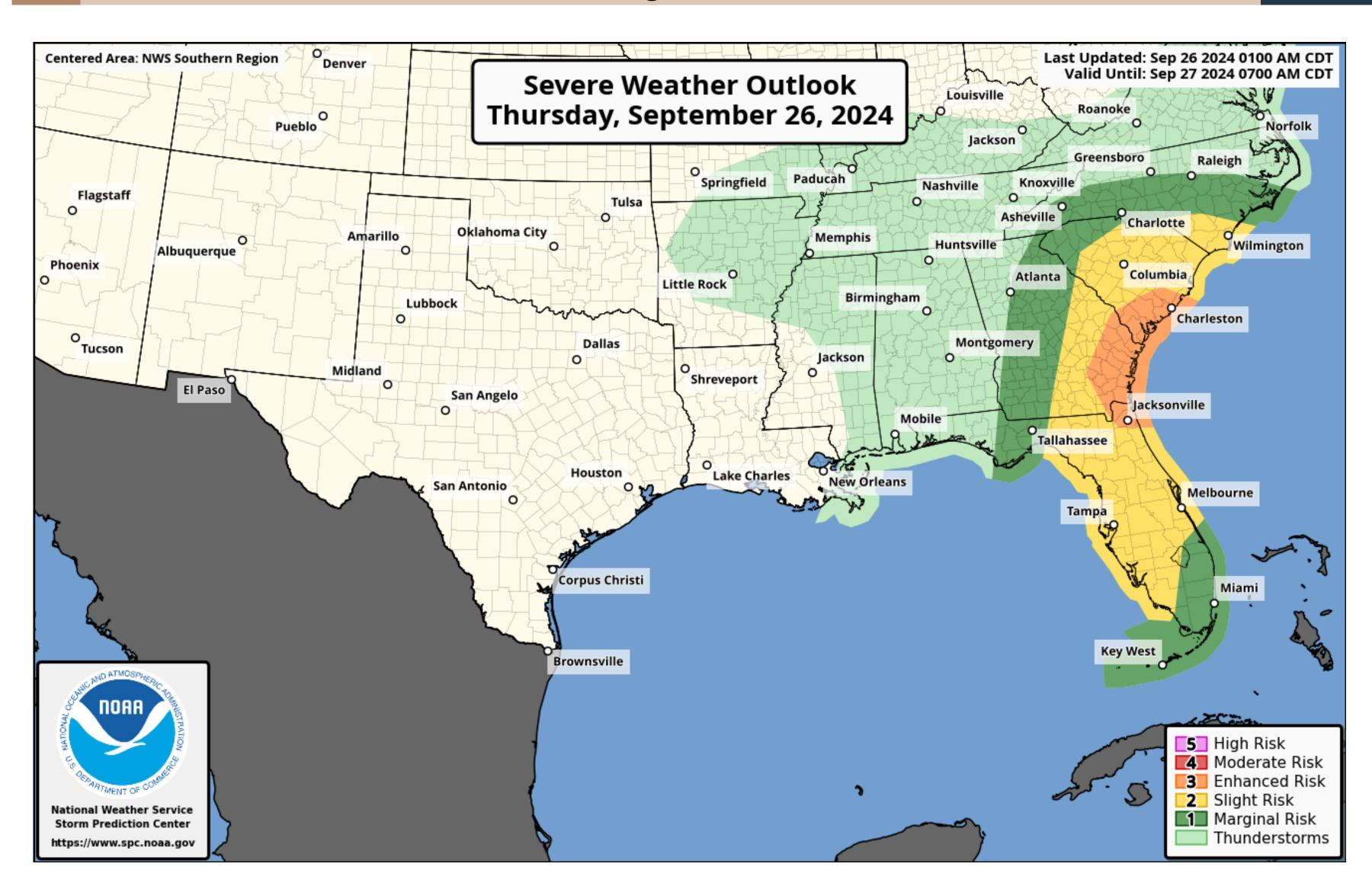
Likely river flooding for parts of the Panhandle of FL, GA, AL, and SC.

Tornado Outlook – Day I

Hurricane Helene

Image from NWS Storm Prediction Center





Today:

Marginal Risk of Tornadoes in parts of FL, GA, SC, & NC

Slight Risk of Tornadoes for parts FL, GA, & SC.

Enhanced Risk of
Tornadoes for parts of GA
& SC.

Hurricane Helene

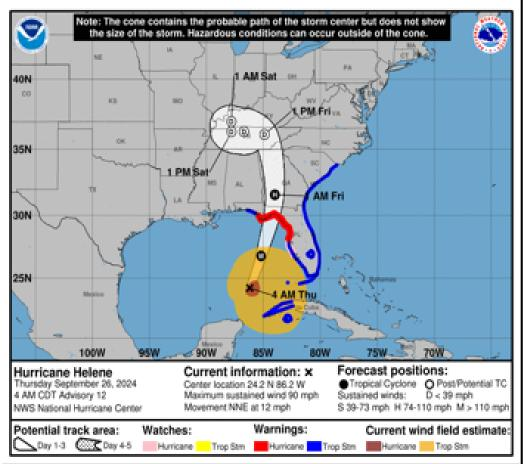


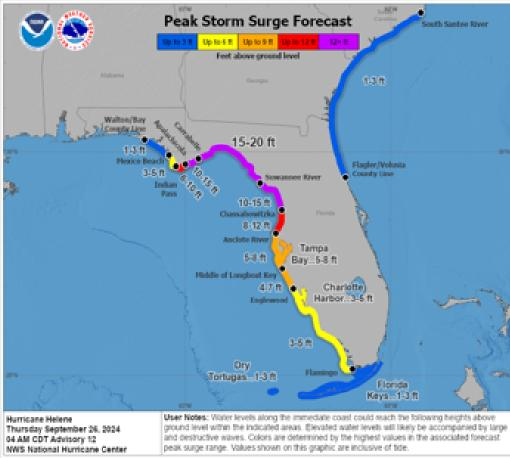
Tropical Analysis and Forecast Branch NWS National Hurricane Center



Key Messages for Hurricane Helene Advisory 12: 4:00 AM CDT Thu Sep 26, 2024

- 1. A catastrophic and deadly storm surge is likely along portions of the Florida Big Bend coast, where inundation could reach as high as 20 feet above ground level, along with destructive waves. There is also a danger of life-threatening storm surge along the remainder of the west coast of the Florida Peninsula. Residents in those areas should follow advice given by local officials and evacuate if told to do so.
- 2. Potentially catastrophic hurricane-force winds are expected within the eyewall of Helene when it makes landfall in the Florida Big Bend region later today. Preparations to protect life and property should be completed this morning before tropical storm conditions arrive. Damaging and life-threatening hurricane-force winds, especially in gusts, will penetrate well inland over portions of northern Florida and southern Georgia later today and tonight where Hurricane Warnings are in effect. Strong wind gusts are also likely farther north across portions of northern Georgia and the Carolinas, particularly over the higher terrain of the southern Appalachians.
- 3. Catastrophic and life-threatening flash and urban flooding, including numerous significant landslides, is expected across portions of the southern Appalachians through Friday. Considerable to locally catastrophic flash and urban flooding is likely for northwestern and northern Florida and the Southeast through Friday. Widespread significant river flooding and isolated major river flooding are likely.
- 4. Tropical storm conditions are expected over portions of western Cuba within the Tropical Storm Warning area. Hurricane Helene will bring heavy rain to portions of the western Caribbean with potentially significant flooding across western Cuba and the northeastern Yucatan Peninsula through this morning.





For more information go to hurricanes.gov

IMPACTS FOR D7 through next 5days

Winds/US Coast – Extreme

Winds/SRR – Extreme

Waves/US Coastal - Extreme

Waves/SRR – Extreme

US Storm Surge – Extreme

US Rainfall/Flash Flooding – Extreme

US Tornadoes – High

Key Messages:

- Conditions will continue to rapidly deteriorate in the E Gulf.
- Thursday late afternoon NE Gulf:
 - Peak winds of 110-115 kt are likely.
 - Peak seas near 38 ft are likely.
- While Gulf will quickly return to normal on Fri, the Atlantic waters off of NE Florida/Georgia will build on Fri before diminishing Sat.

You can contact the Tropical Analysis and Forecast Branch at 305-229-4424



HURRICANE HELENE BRIEFING

TIME of NEXT NHC Advisory:

15 UTC: II AM EDT

The Next Briefing Will Be: Thursday 4:00 PM EDT

You can always find get the latest graphics and information for this storm at www.hurricanes.gov

