IMPACTS FOR D7

Winds/US Coast – Extreme

Winds/SRR – Extreme

Waves/US Coastal - Extreme

Waves/SRR – Extreme

through next 5 days

US Storm Surge – Extreme

US Rainfall/Flash Flooding – High

US Tornadoes – High

HURRICANE HELENE BRIEFING



4:00 PM EDT

Wednesday, September 25, 2024 Prepared by:

Keren Rosado-Vázquez

Tropical Analysis and Forecast Branch NWS National Hurricane Center



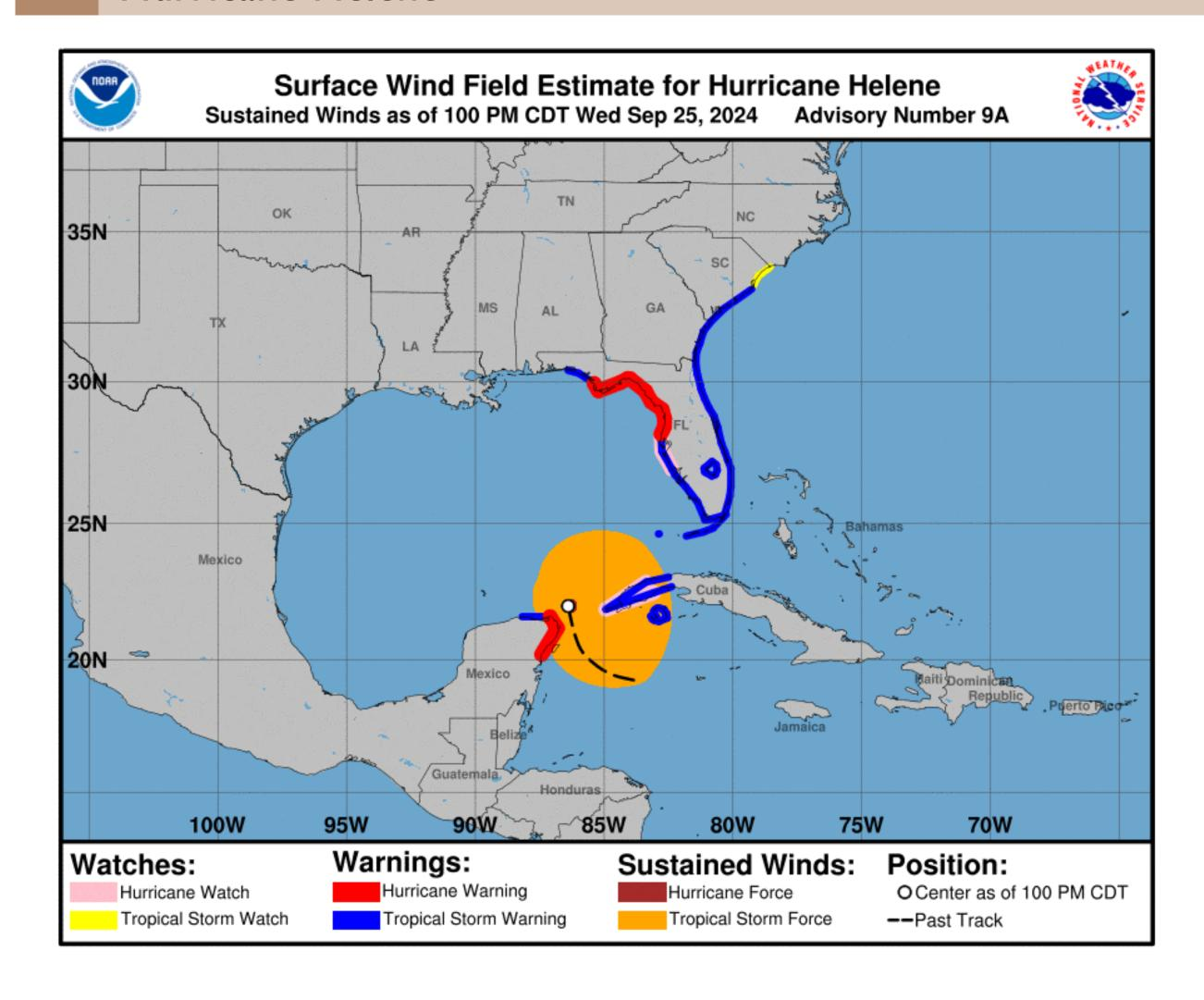


- -Helene is now a hurricane Category 1.
- -The hurricane will likely rapidly intensify and be Category 3 or 4 at the time of landfall.
- -Storm Surge peak values raised accordingly.



Situation Overview

Hurricane Helene



...HELENE MOVING INTO THE SOUTHEASTERN GULF OF MEXICO...
...PREPARATIONS TO PROTECT LIFE AND PROPERTY FROM STORM SURGE AND DAMAGING WINDS ALONG THE FLORIDA BIG BEND COAST SHOULD BE RUSHED TO

SUMMARY OF 200 PM EDT... INFORMATION

COMPLETION TODAY...

LOCATION...22.0N 86.4W
ABOUT 100 NM... NNE OF COZUMEL MEXICO
ABOUT 420 NM...SSW OF TAMPA FLORIDA
MAXIMUM SUSTAINED WINDS...70 KT
PRESENT MOVEMENT...NNW OR 345 DEGREES AT 9 KT
MINIMUM CENTRAL PRESSURE...980 MB

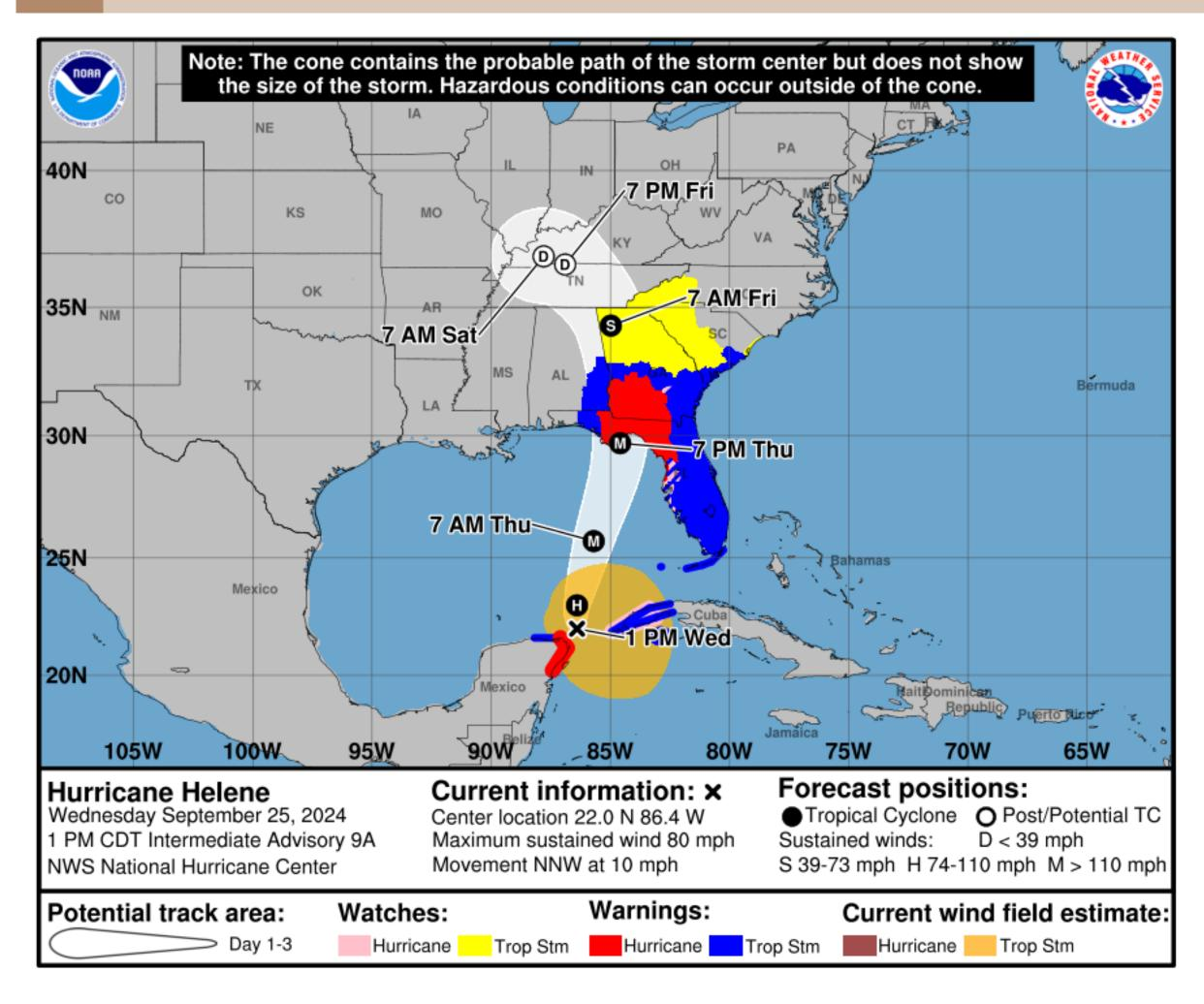
Hurricane-force winds extend outward up to 20 nm from the center and tropical-storm-force winds extend outward up to 240 nm.

12 FT SEAS.. 180NE 180SE 90SW 90NW.

Forecast Information

Hurricane Helene





NOTE: Do not focus on the exact track. Impacts can occur well outside the area enclosed by the cone.

- A turn toward the north and north-northeast with an increase in forward speed is expected later today, bringing the center of Helene across the eastern Gulf of Mexico tomorrow.
- Helene is expected to be a major hurricane
 Category 3 or 4 when it reaches the Florida Big
 Bend coast Thursday evening.
- Weakening is expected after landfall, but Helene's fast forward speed will allow strong, damaging winds, especially in gusts, to penetrate well inland across the southeastern United States.
- Current center forecast positions through the next 3 days (if applicable) illustrated by dots
- White swath of potential track error added to each side of the forecast track through day 3
- Hatched swatch of potential track error added to each side of the forecast track days 4-5

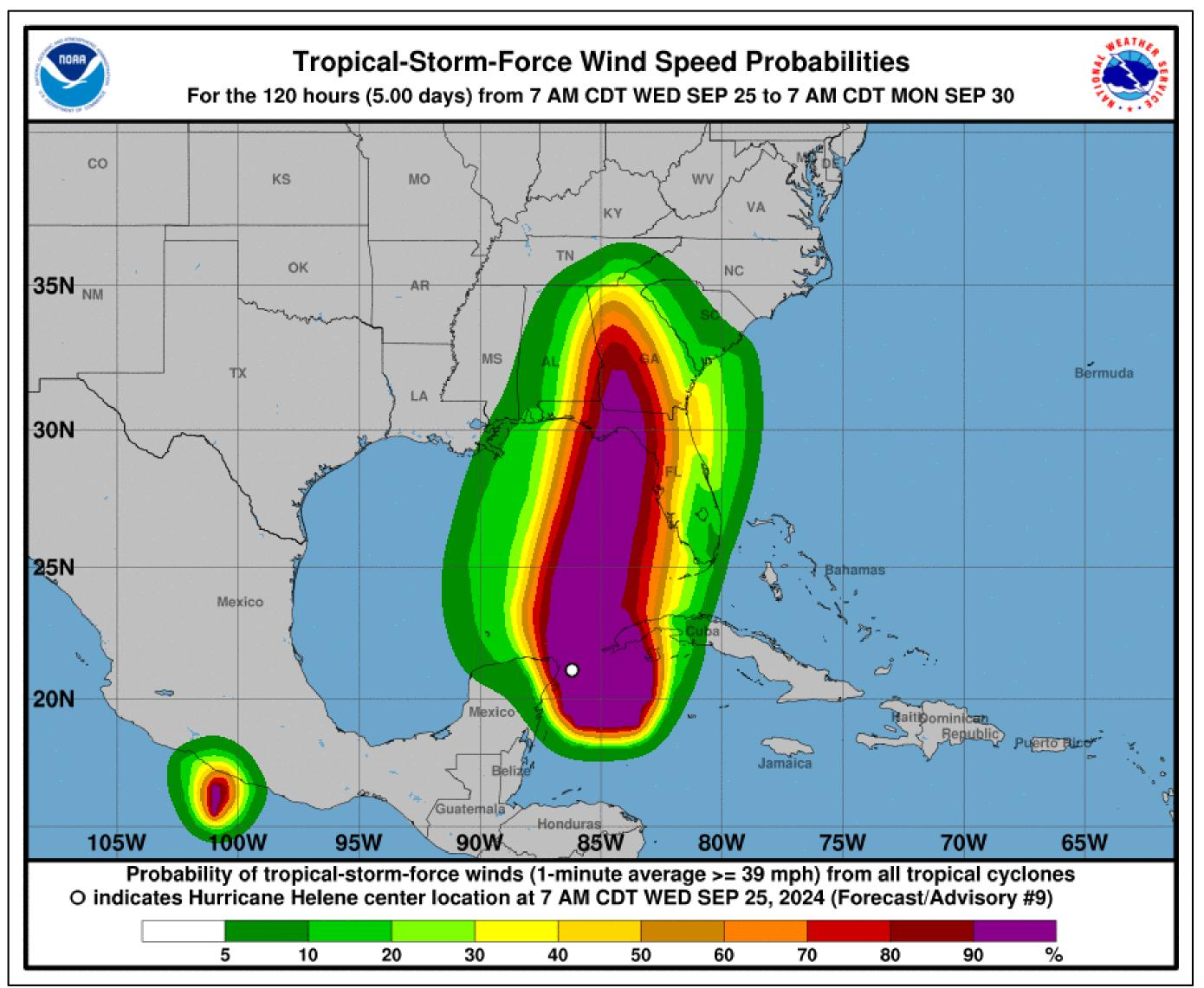
^{**} Swaths are calculated using average track errors and actual track may be well inside, or possibly outside the potential track areas indicated.

T.S. Wind Speed Probabilities

Hurricane Helene



Tropical Analysis and Forecast Branch NWS National Hurricane Center



- MARATHON 21%
- KEY WEST FL 35%
- NAPLES 45%
- FT MYERS 34%
- **VENICE 68%**
- **TAMPA FL 73%**
- **CEDAR KEY 86%**

FT LAUDERDALE 12%
W PALM BEACH 15%
FT PIERCE 21%
PATRICK AFB 31%
COCOA BEACH 30%
DAYTONA BEACH 25%
JACKSONVILLE 42%
MAYPORT 50%
KINGS BAY 51%
SAVANNAH 17%

GREEN - Probabilities
have decreased
RED - Probabilities have
gone up
BLACK - Probabilities
unchanged
Locations boldfaced &
underlined - At least 50%
chance of TS Winds

Probabilities of sustained tropical storm force winds (34 kt to 63 kt) over the next 5 days, based off this cyclone's wind radii and track.

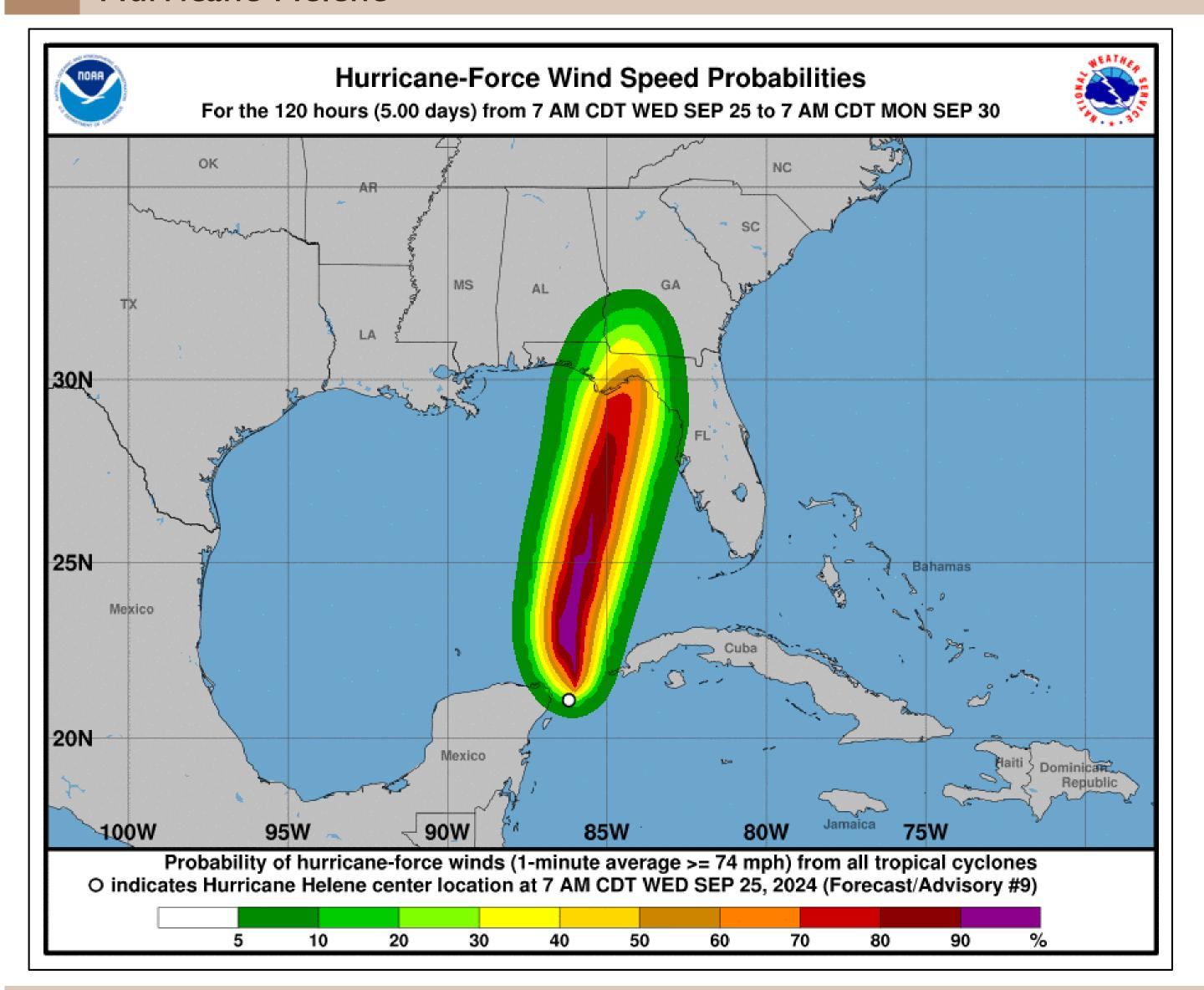
CHARLESTON 15%

Clear or dark green are the lowest chances of 0-30%. Yellow to orange is 31-70%. Red through purple are the highest probabilities of 71%-100%.

Hurricane Wind Speed Probabilities

Hurricane Helene





- CEDAR KEY FL 13%
- ST MARKS 43%
- APALACHICOLA 64%
- PANAMA CITY FL 33%

GREEN - Probabilities have decreased

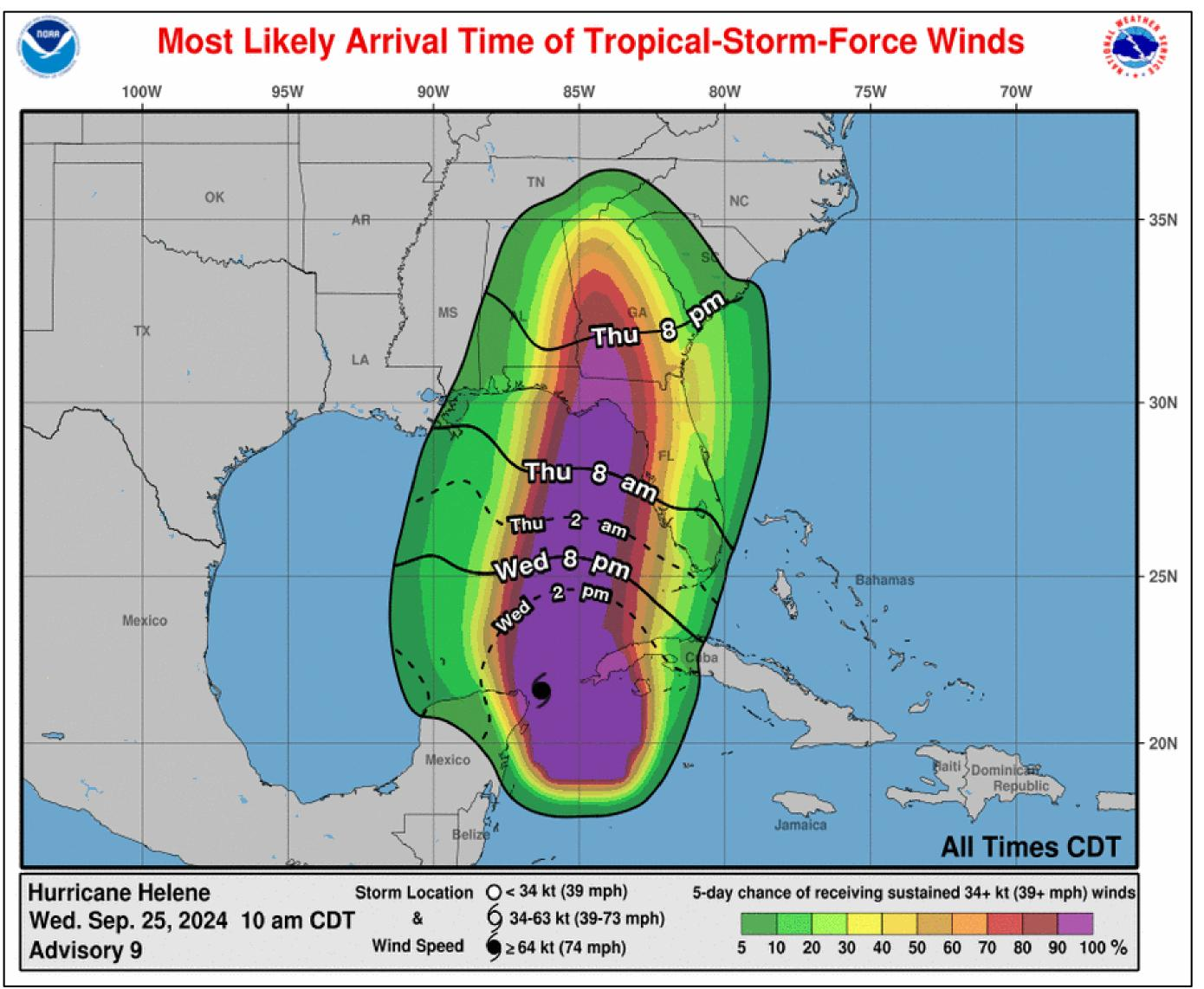
RED - Probabilities have gone up

BLACK - Probabilities unchanged

<u>Locations boldfaced</u>
<u>& underlined</u> - At least
50% chance of H Winds

- Probabilities of sustained hurricane force winds (64 kt +) over the next 5 days, based off this cyclone's wind radii and track.
- Clear or dark green are the lowest chances of 0-30%.
- Yellow to orange is 31-70%
- Red through purple are the highest probabilities of 71%-100%
- See the color bar below the image for more details.

Hurricane Helene

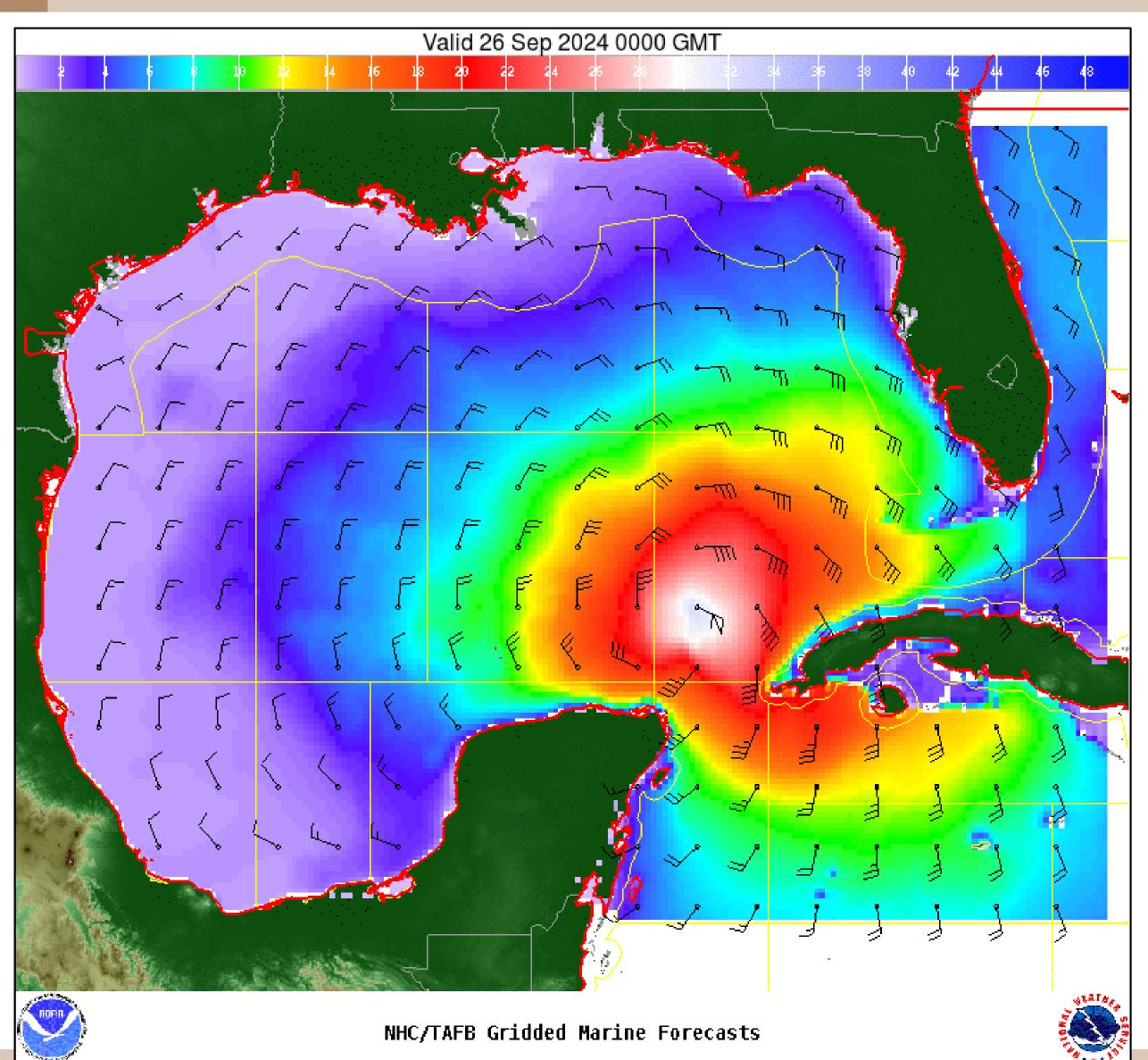


- FL Keys/SW Florida –late night tonight/early Thu morning.
- Tampa –Thu morning.
- Big Bend/FL Panhandle Thu afternoon.
- NE Florida/Georgia Thu late afternoon.
- The most likely time of arrival of Tropical Storm Force Winds (34kt to 63 kt) for this cyclone based off the current track and wind radii.
- Clear or dark green are the lowest chances of 0-30%.
- Yellow to orange is 31-70%
- Red through purple are the highest probabilities of 71%-100%
- See the color bar below the image for more details.

Hurricane Helene



Tropical Analysis and Forecast Branch NWS National Hurricane Center



Tonight

Wednesday, September 25 at 8:00 PM EDT

Peak Winds: 80 kt

Peak Seas: 32 ft

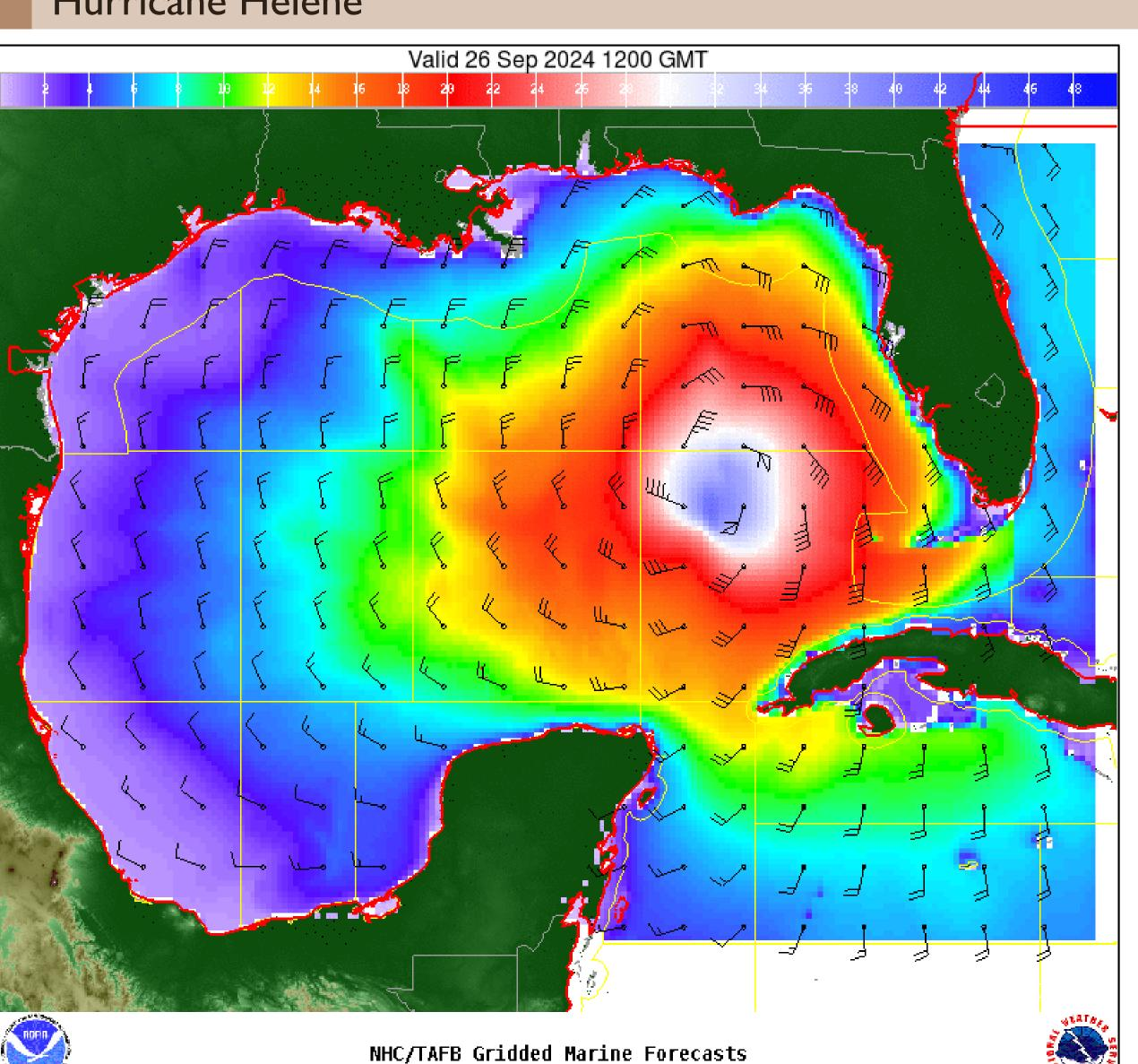
Wave heights are in feet



Hurricane Helene



Tropical Analysis and Forecast Branch NWS National Hurricane Center



12 Hour Forecast

Thursday, September 26 at 8:00 AM EDT

Peak Winds: 95 kt

Peak Seas: 40 ft

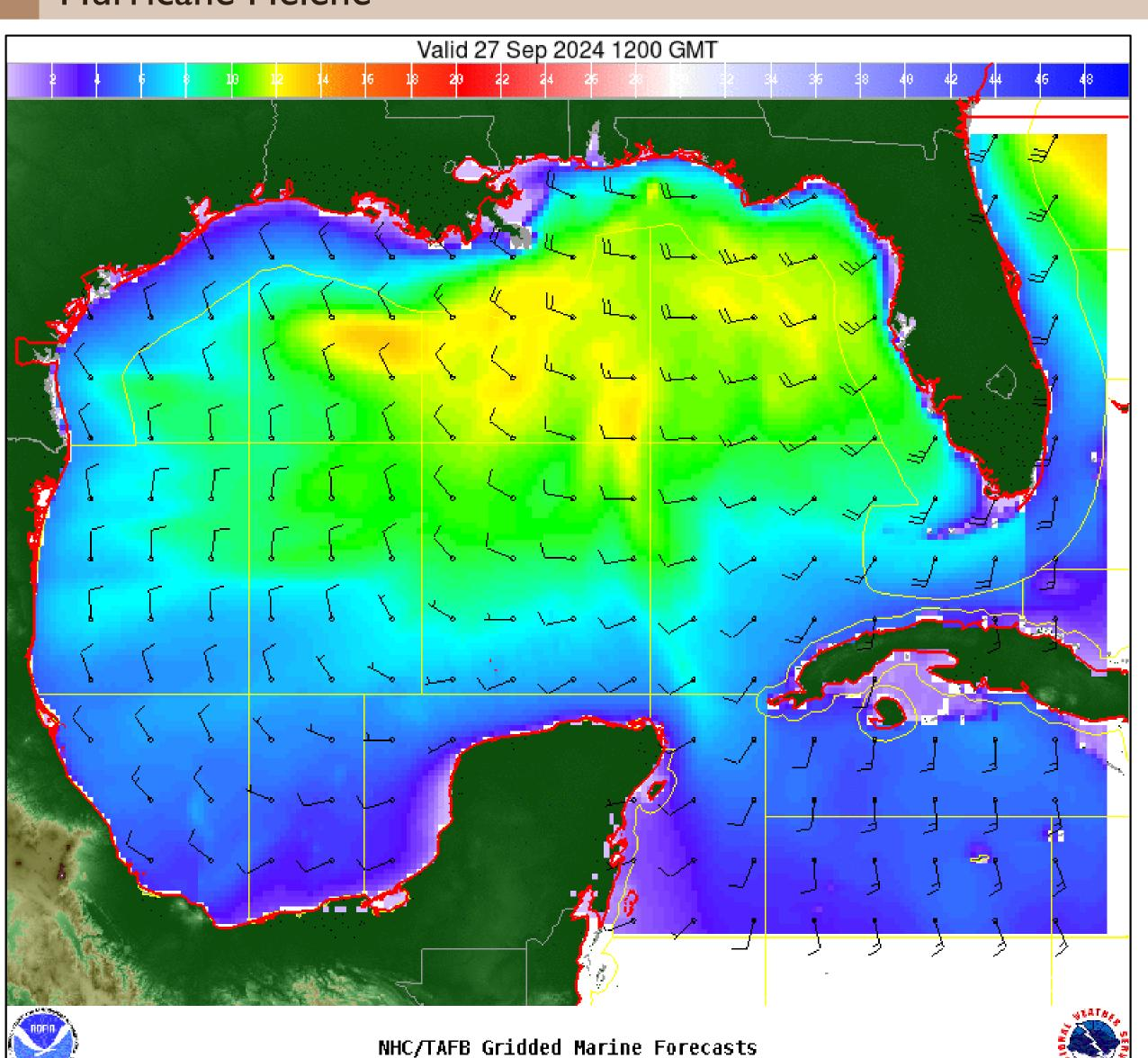
Wave heights are in feet



Hurricane Helene



Tropical Analysis and Forecast Branch NWS National Hurricane Center



36 Hour Forecast

Friday, September 27 at 8:00 AM EDT

Peak Winds: 25 kt

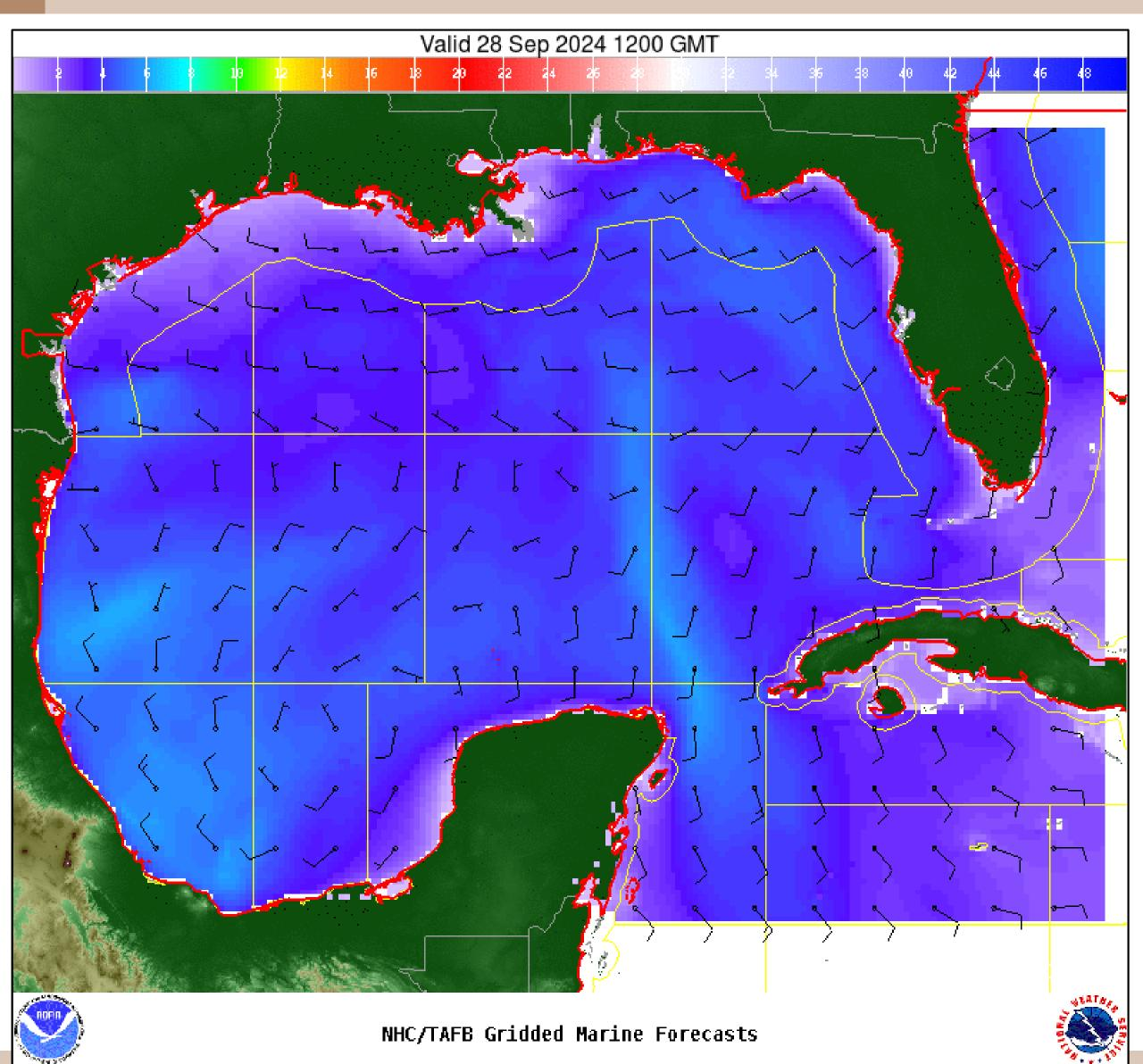
Peak Seas: 13 ft

Wave heights are in feet



Tropical Analysis and Forecast Branch NWS National Hurricane Center

Hurricane Helene



60 Hour Forecast

Saturday, September 28 at 8:00 AM EDT

Peak Winds: 15 kt

Peak Seas: 5 ft

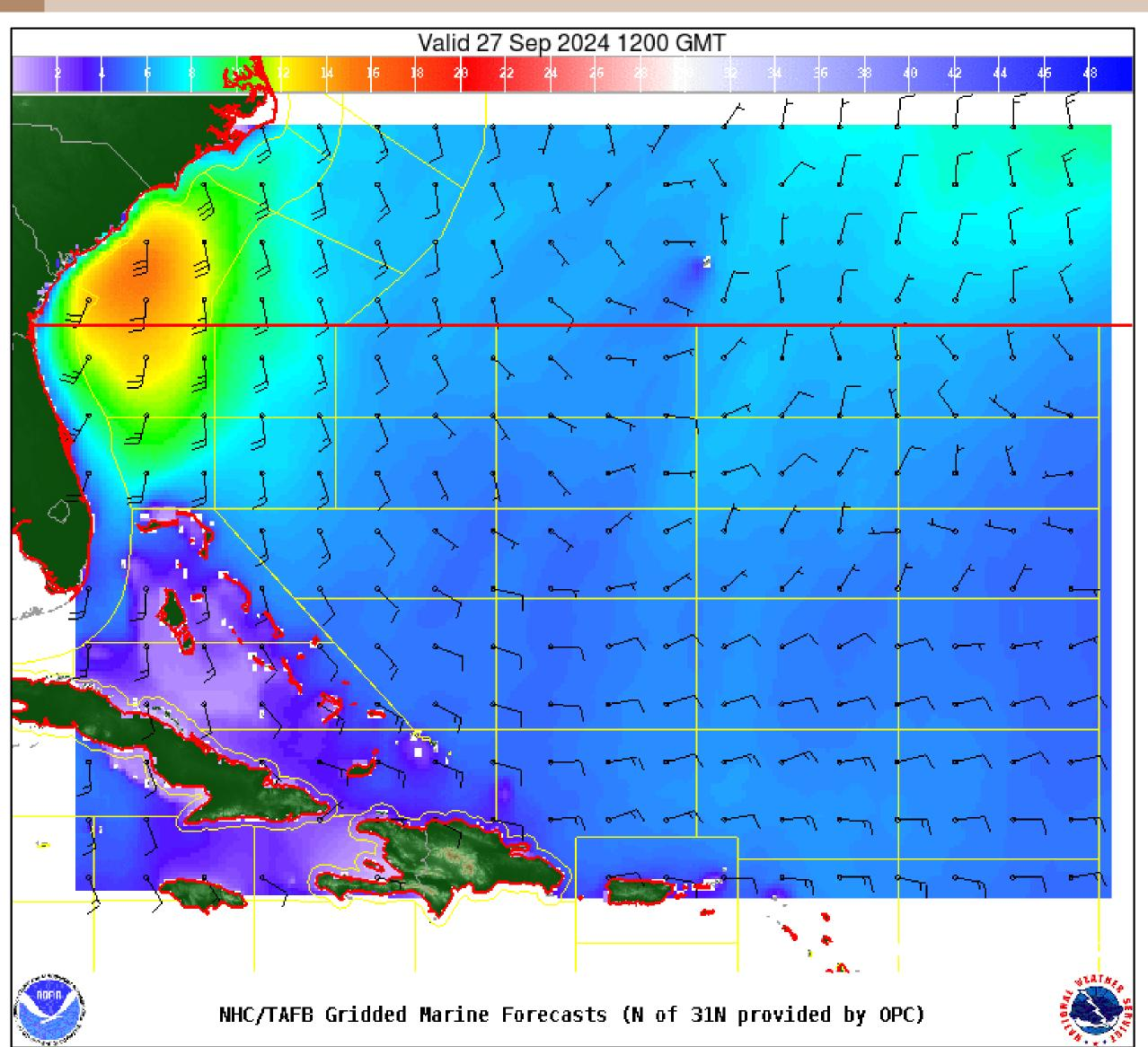
Wave heights are in feet



Significant Wave Height (ft)

Tropical Analysis and Forecast Branch NWS National Hurricane Center

Hurricane Helene



36 Hour Forecast

Friday, September 27 at 8:00 AM EDT

Peak Winds: 34 kt

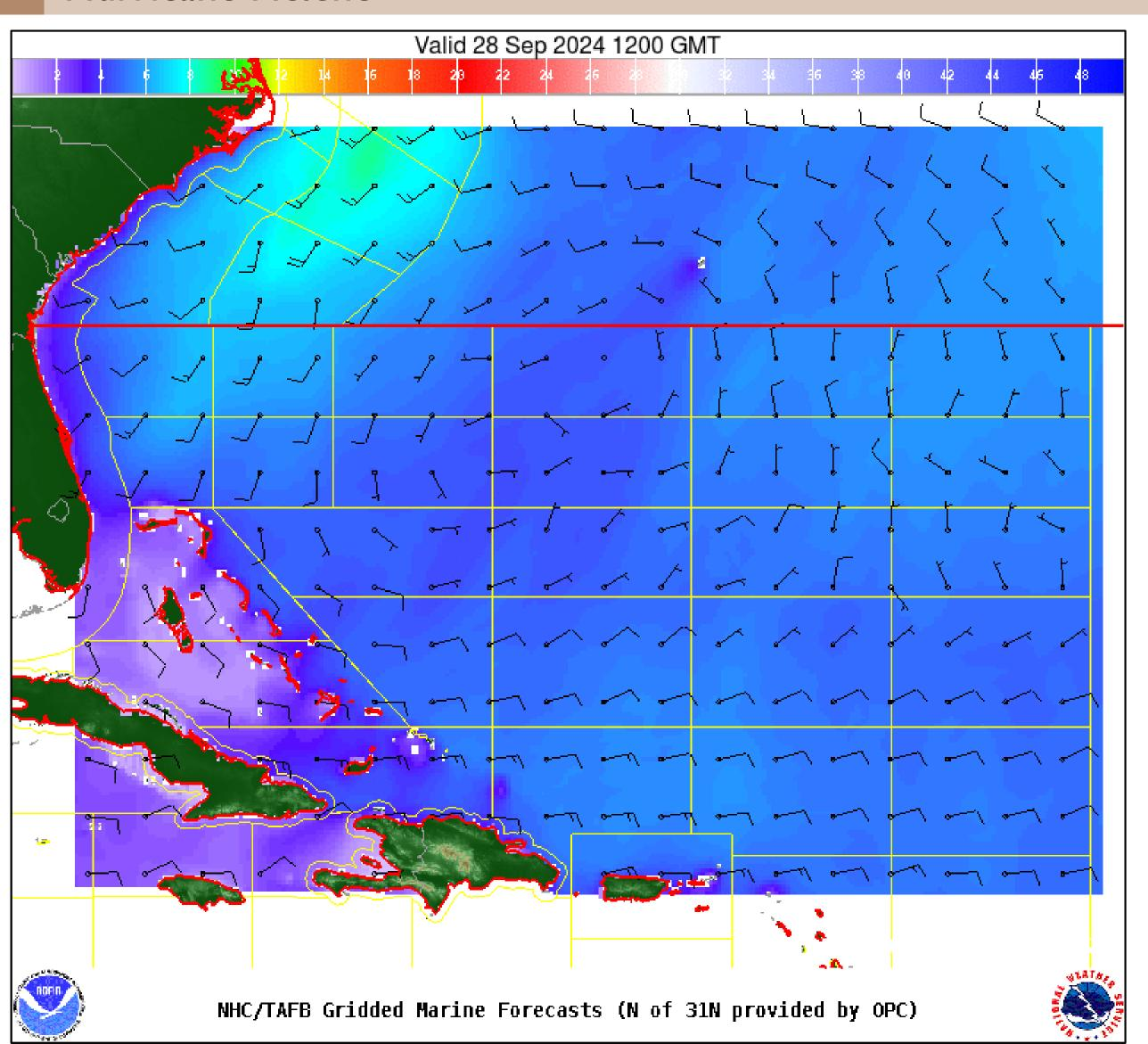
Peak Seas: 15 ft

Wave heights are in feet



Tropical Analysis and Forecast Branch NWS National Hurricane Center

Hurricane Helene



60 Hour Forecast

Saturday, September 28 at 8:00 AM EDT

Peak Winds: 20 kt

Peak Seas: 9 ft

Wave heights are in feet

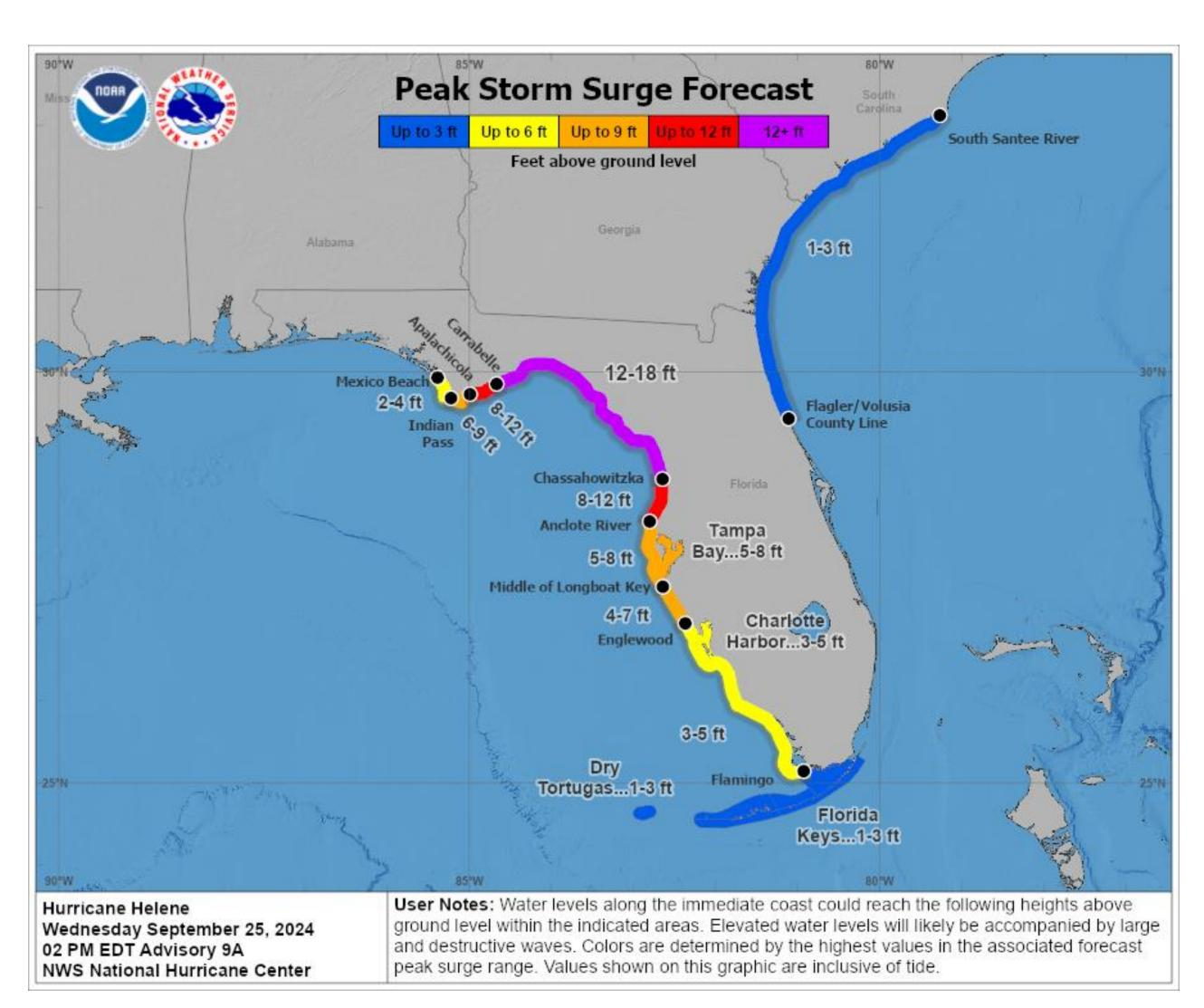


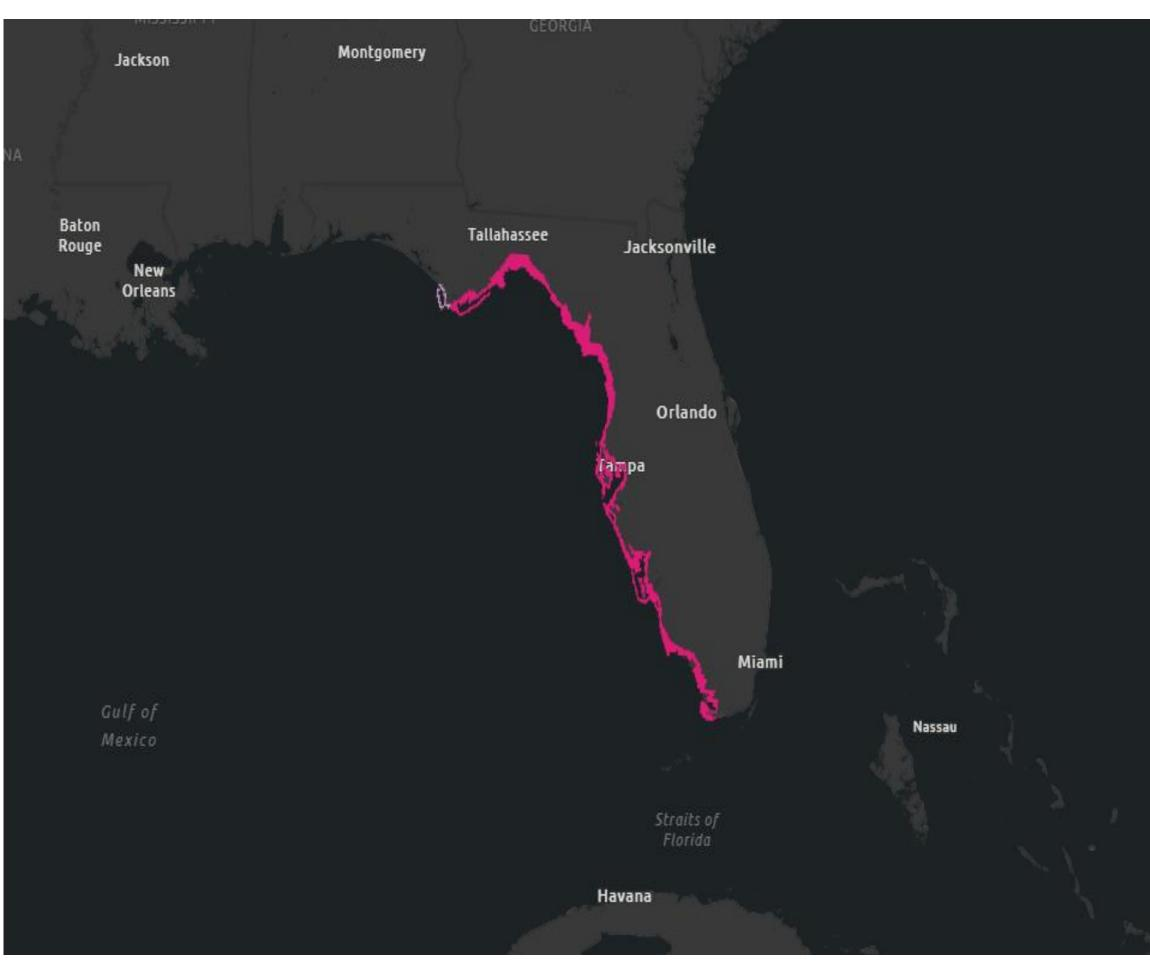
Potential Peak Storm Surge / Watches and Warnings

EATHER SERVICE

Tropical Analysis and Forecast Branch NWS National Hurricane Center

Hurricane Helene





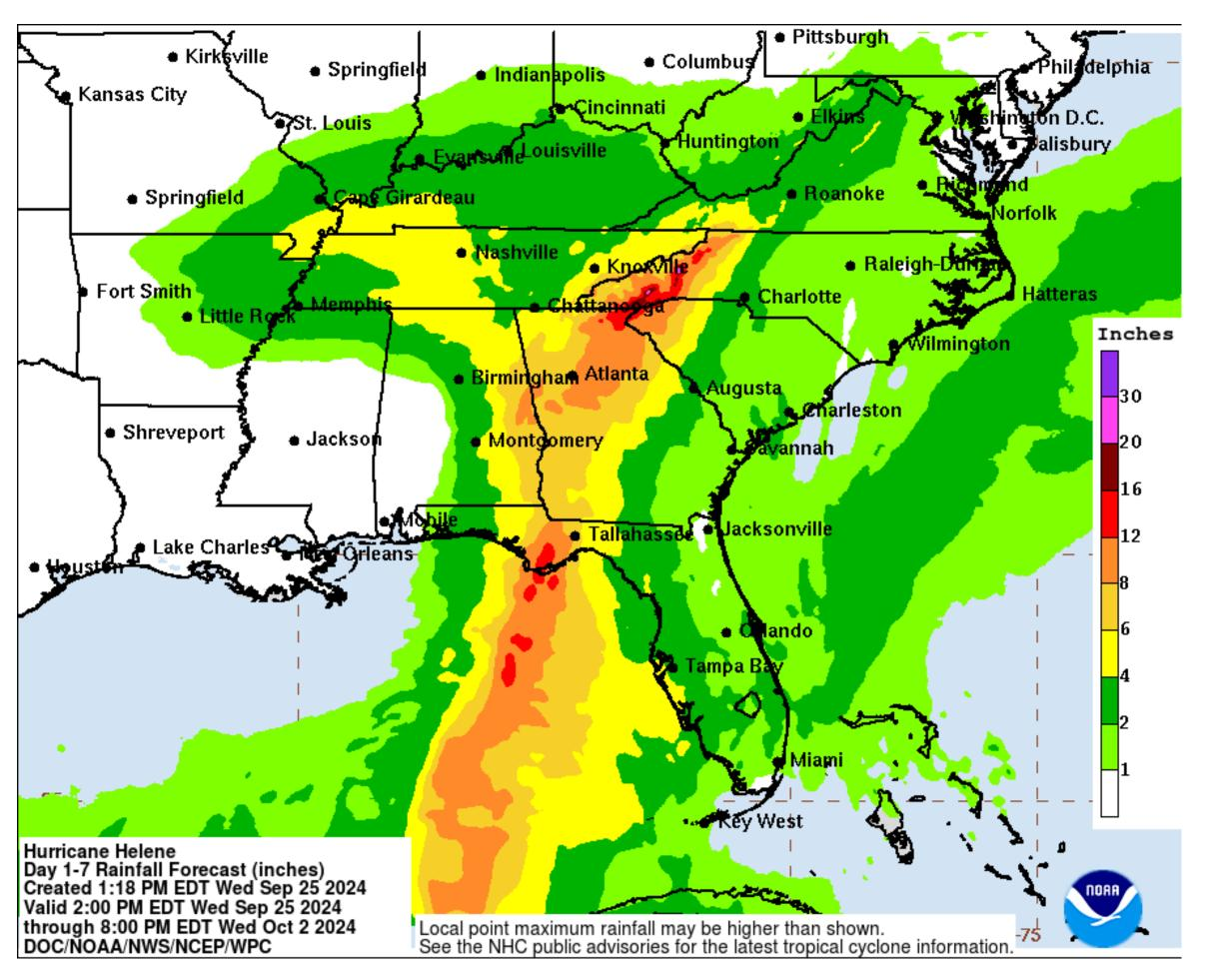
Expected Storm Total Rainfall and Chance of Rainfall Flooding

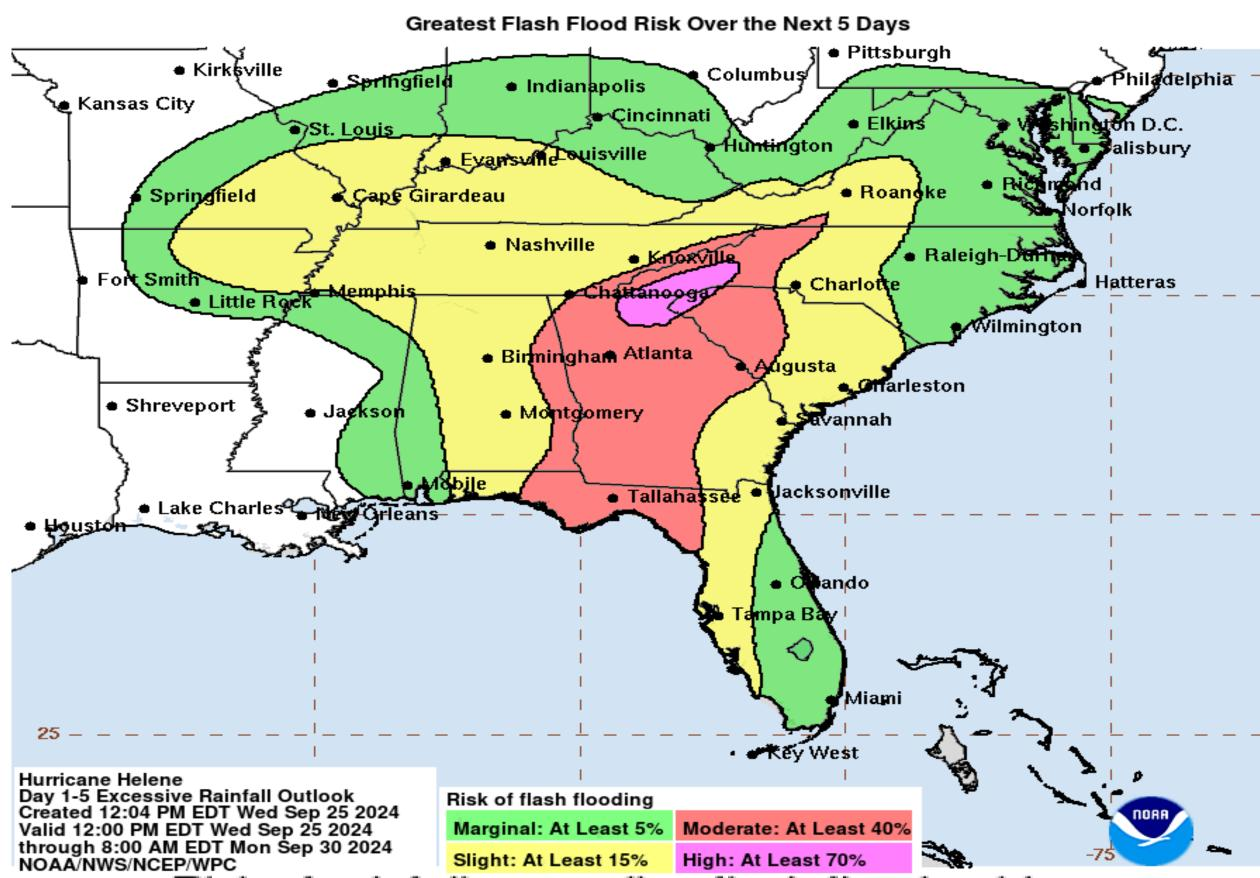
EATHER SERVICE

Tropical Analysis and Forecast Branch NWS National Hurricane Center

Hurricane Helene

Images from NWS Weather Prediction Center





Risk of rainfall exceeding flash flood guidance within 25 miles of a point

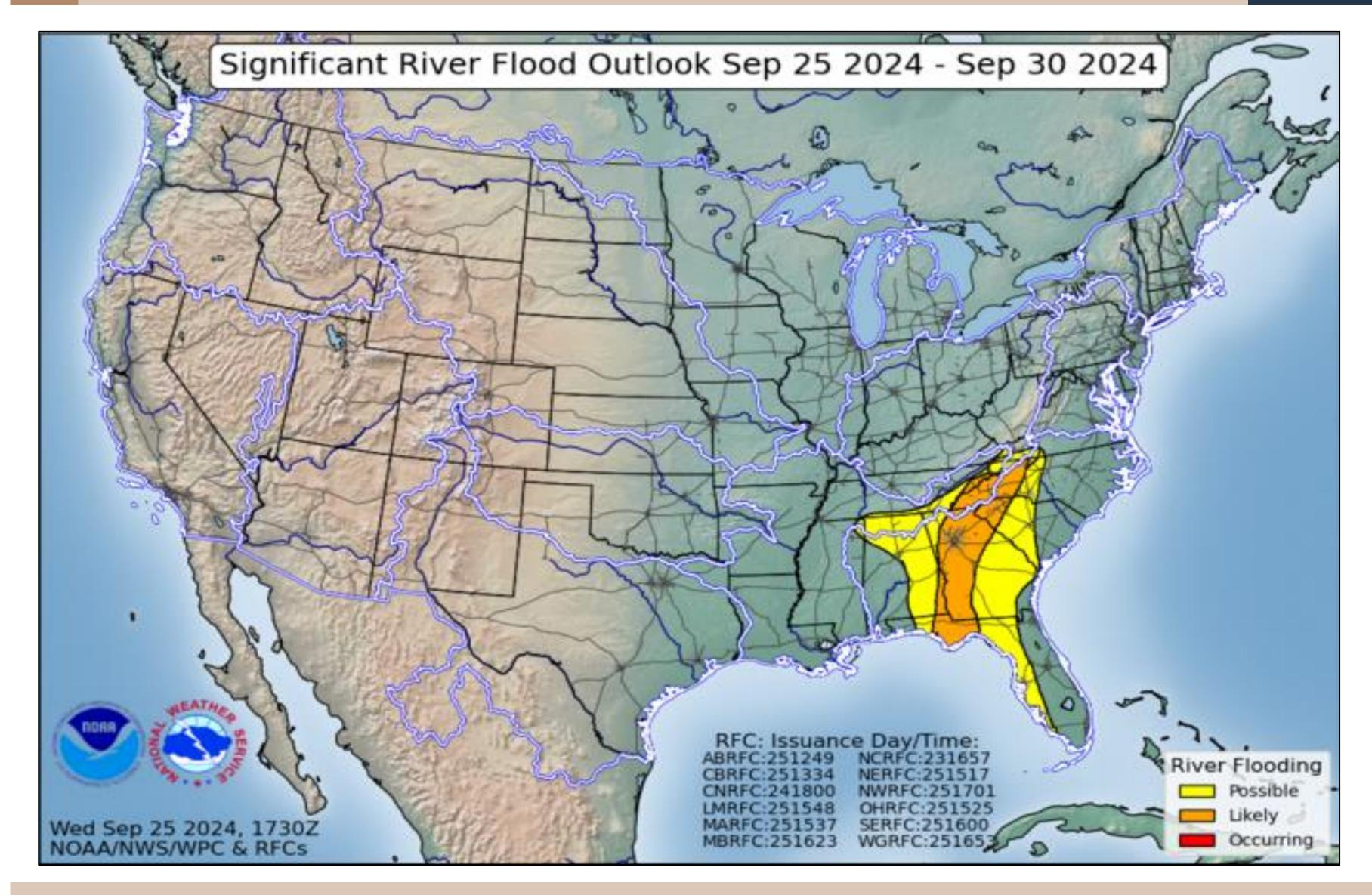
HIGH: > 50% SLGT: 10%-20%

MDT: 20%-50% MRGL: 5%-10%

Refer to map legend for Valid Time

Tropical Analysis and Forecast Branch NWS National Hurricane Center

Hurricane Helene



Possible river flooding in FL, GA, AL, and SC after Helene passes through.

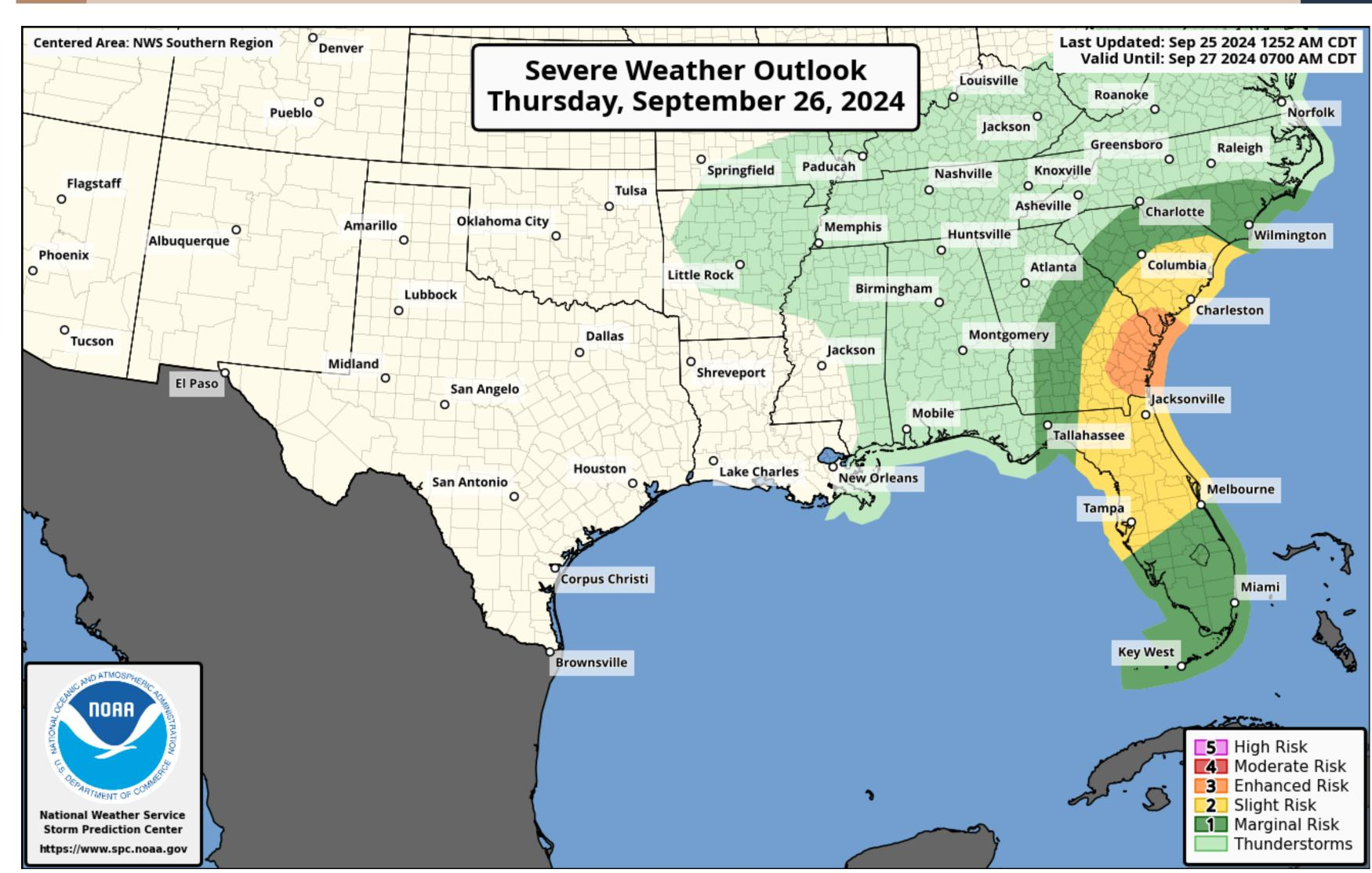
Likely river flooding for parts of the Panhandle of FL, GA, AL, and SC.

Tornado Outlook – Day 2

Hurricane Helene

Image from NWS Storm Prediction Center





Thursday:

Marginal Risk of Tornadoes in parts of FL, GA, SC, & NC

Slight Risk of Tornadoes for parts FL, GA, & SC.

Enhanced Risk of
Tornadoes for parts of GA
& SC.

Tropical Storm Helene



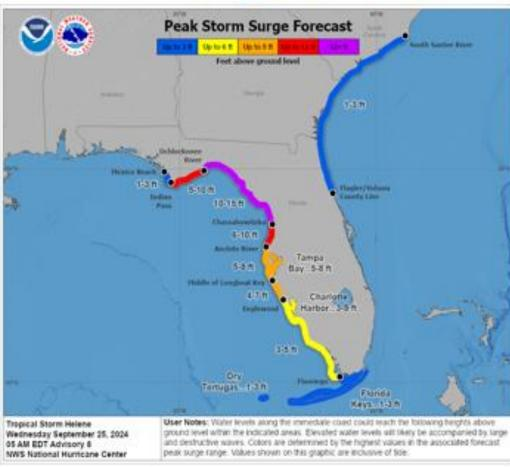
Tropical Analysis and Forecast Branch NWS National Hurricane Center



Key Messages for Tropical Storm Helene Advisory 8: 4:00 AM CDT Wed Sep 25, 2024

- Helene is forecast to intensify and be near hurricane strength when it passes near the northeastern coast of the Yucatan Peninsula during the next several hours, where a Hurricane Warning is in effect.
- 2. Helene is expected to rapidly intensify and grow in size over the eastern Gulf of Mexico. There is a danger of lifethreatening storm surge along the entire west coast of the Florida Peninsula and Florida Big Bend. The highest inundation levels are expected along the coast of the Florida Big Bend. Residents in those areas should follow advice given by local officials and evacuate if told to do so.
- 3. Damaging hurricane-force winds are expected along portions of coast of the Florida Big Bend, where a Hurricane Warning is now in effect. Preparations to protect life and property should be completed by early Thursday since tropical storm conditions are expected to begin within this area on Thursday.
- 4. Tropical Storm Helene will bring heavy rain to portions of the western Caribbean with potentially significant flooding across western Cuba and the northeastern Yucatan Peninsula. Considerable and potentially life-threatening flash and urban flooding is expected across portions of Florida, the Southeast, the Southern Appalachians, and the Tennessee Valley beginning today through Friday. This includes the risk of landslides across the southern Appalachians. Widespread minor to moderate river flooding is likely, and isolated major river flooding is possible.





For more information go to hurricanes.gov

IMPACTS FOR D7 through next 5days

Winds/US Coast – Extreme

Winds/SRR – Extreme

Waves/US Coastal – Extreme

Waves/SRR – Extreme

US Storm Surge – Extreme

US Rainfall/Flash Flooding – High

US Tornadoes – High

Key Messages:

- Conditions will continue to rapidly deteriorate in the SE Gulf.
- Thursday afternoon NE Gulf:
 - Peak winds of 110 kt are likely.
 - Peak seas near 45 ft are likely.
- While Gulf will quickly return to normal on Fri, the Atlantic waters off of NE Florida/ Georgia will build on Fri before diminishing Sat.

You can contact the Tropical Analysis and Forecast Branch at 305-229-4424



HURRICANE HELENE BRIEFING

TIME of NEXT NHC Advisory:

21 UTC: 5 PM EDT

The Next Briefing Will Be: Thursday 9:00 AM EDT

You can always find get the latest graphics and information for this storm at www.hurricanes.gov

