IMPACTS FOR District 7 (through next 5 days)

Winds - Moderate

Storm Surge – Low

Rainfall/Flash Flooding - Moderate

Tornadoes – Low

Waves - Moderate

TROPICAL STORM BRET BRIEFING



8:15 AM EDT

Wednesday, June 21, 2023

Prepared by:

Nelsie Ramos

Tropical Analysis and Forecast Branch NWS National Hurricane Center



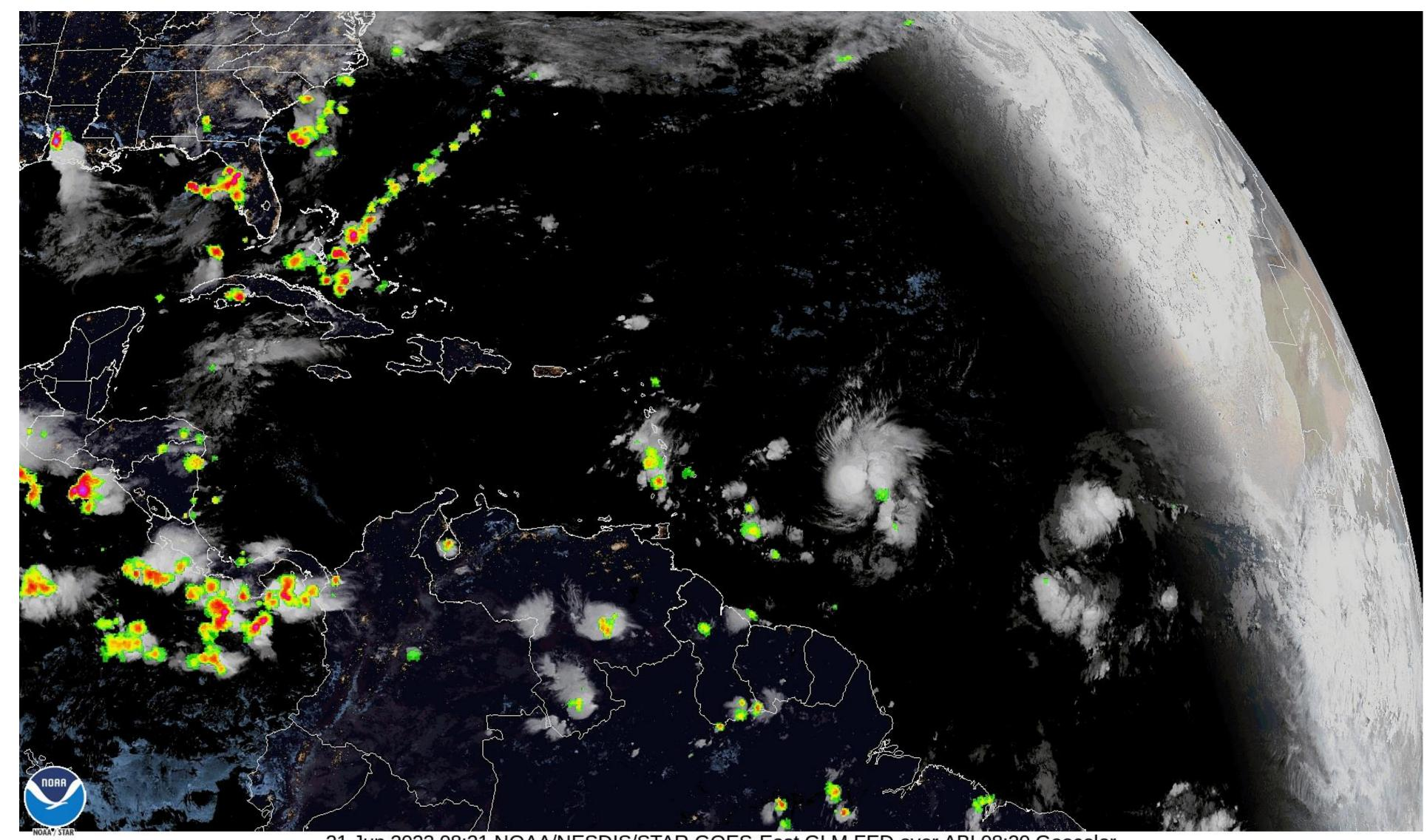
- ✓ Winds Moderate
- ✓ Rainfall/Flash Flooding Moderate
- ✓ Waves Moderate

Current Satellite View

EATHER SERVICE

Tropical Analysis and Forecast Branch NWS National Hurricane Center

Tropical Storm Bret

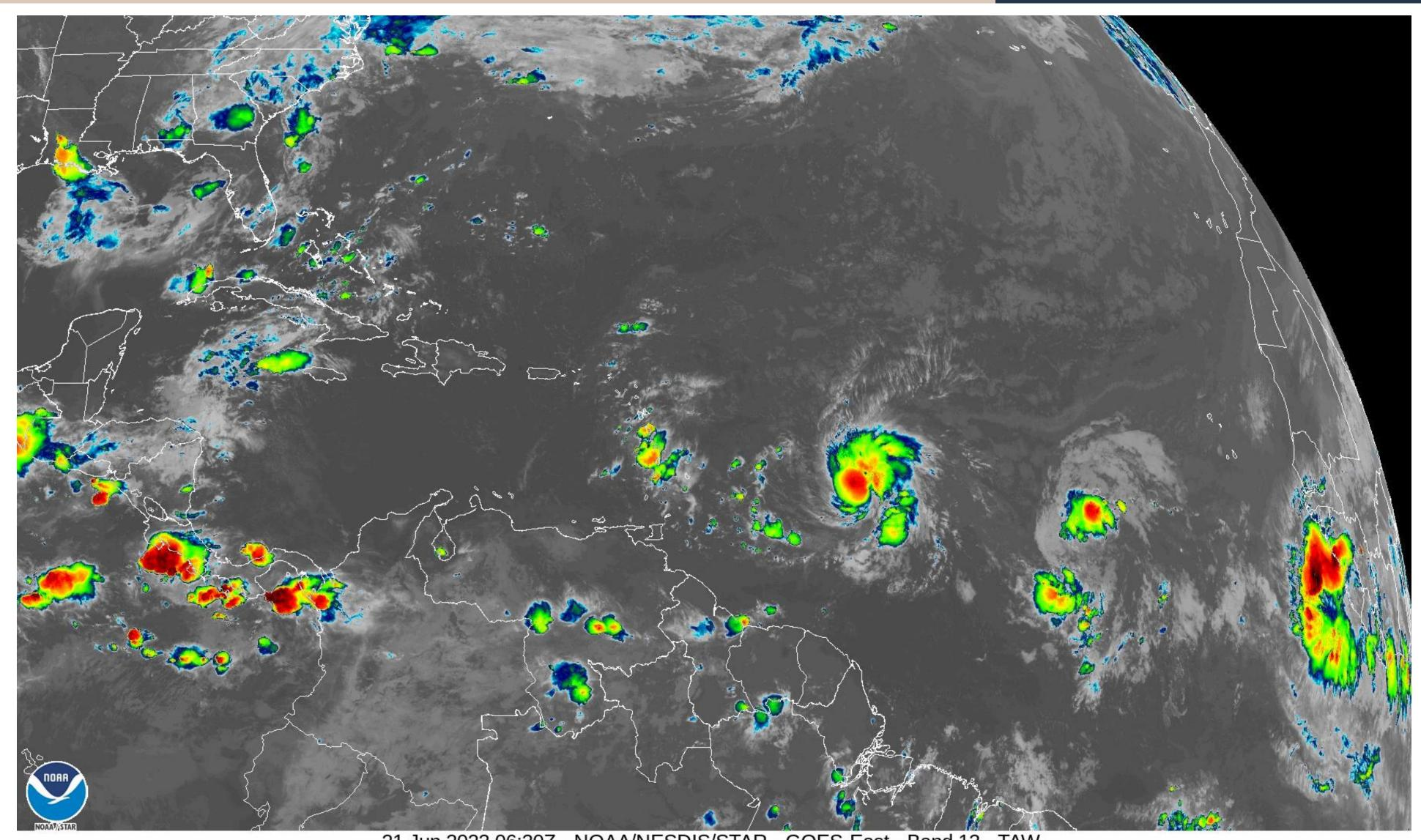


21 Jun 2023 08:21 NOAA/NESDIS/STAR GOES-East GLM FED over ABI 08:20 Geocolor

Current Satellite View

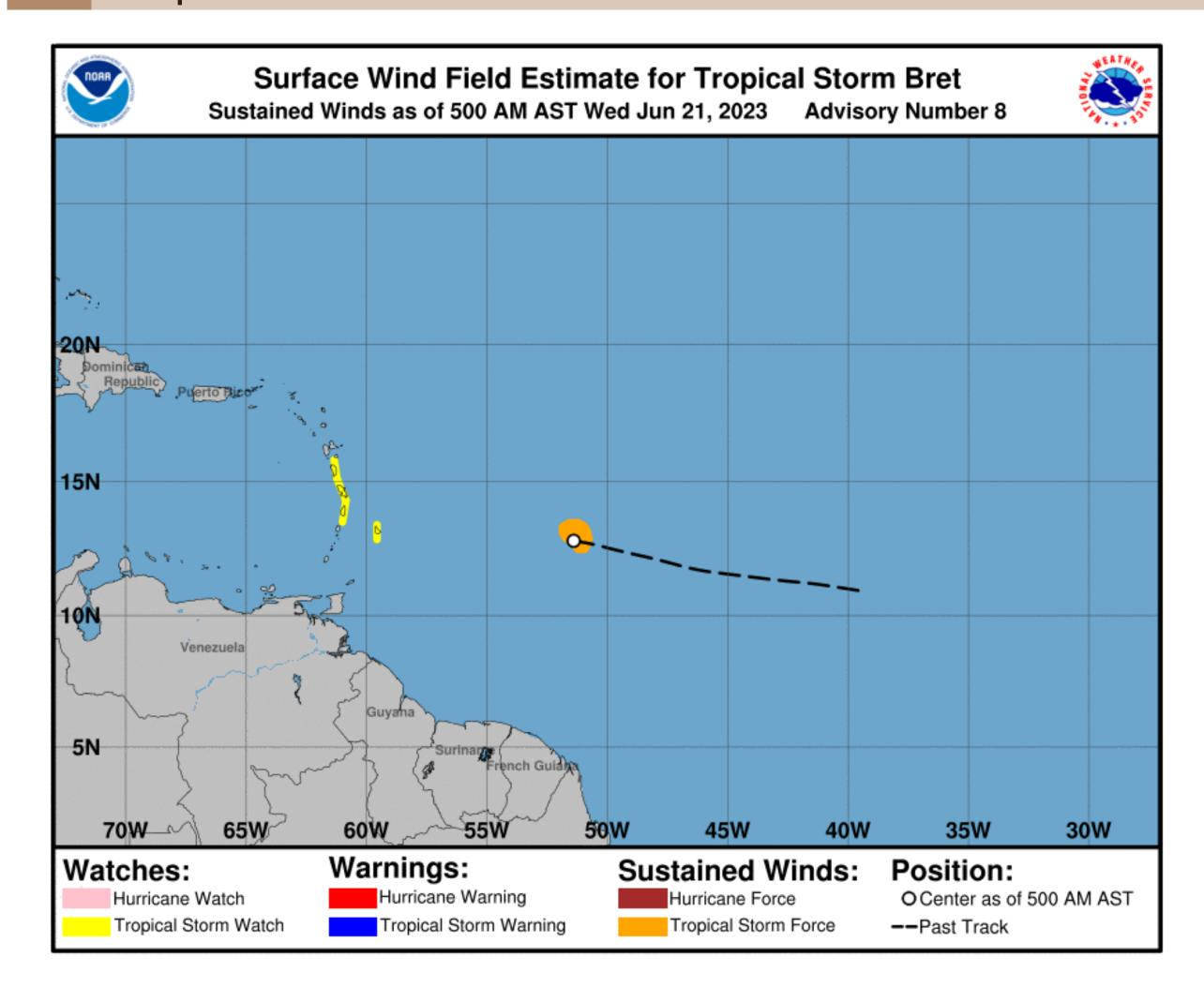
Tropical Analysis and Forecast Branch NWS National Hurricane Center

Tropical Storm Bret



Tropical Analysis and Forecast Branch NWS National Hurricane Center

Tropical Storm Bret



...BRETA LITTLE STRONGER...

SUMMARY OF 500 AM EDT...0900 UTC

LOCATION...12.8N 51.4W
ABOUT 645 MI...1040 KM E OF THE
WINDWARD ISLANDS
MAXIMUM SUSTAINED WINDS...50 KT
PRESENT MOVEMENT...W OR 280 DEGREES

AT **14 KT**

WAVES...16 FT

50 KT Wind Radii...20NE 0SE 0SW 0NW

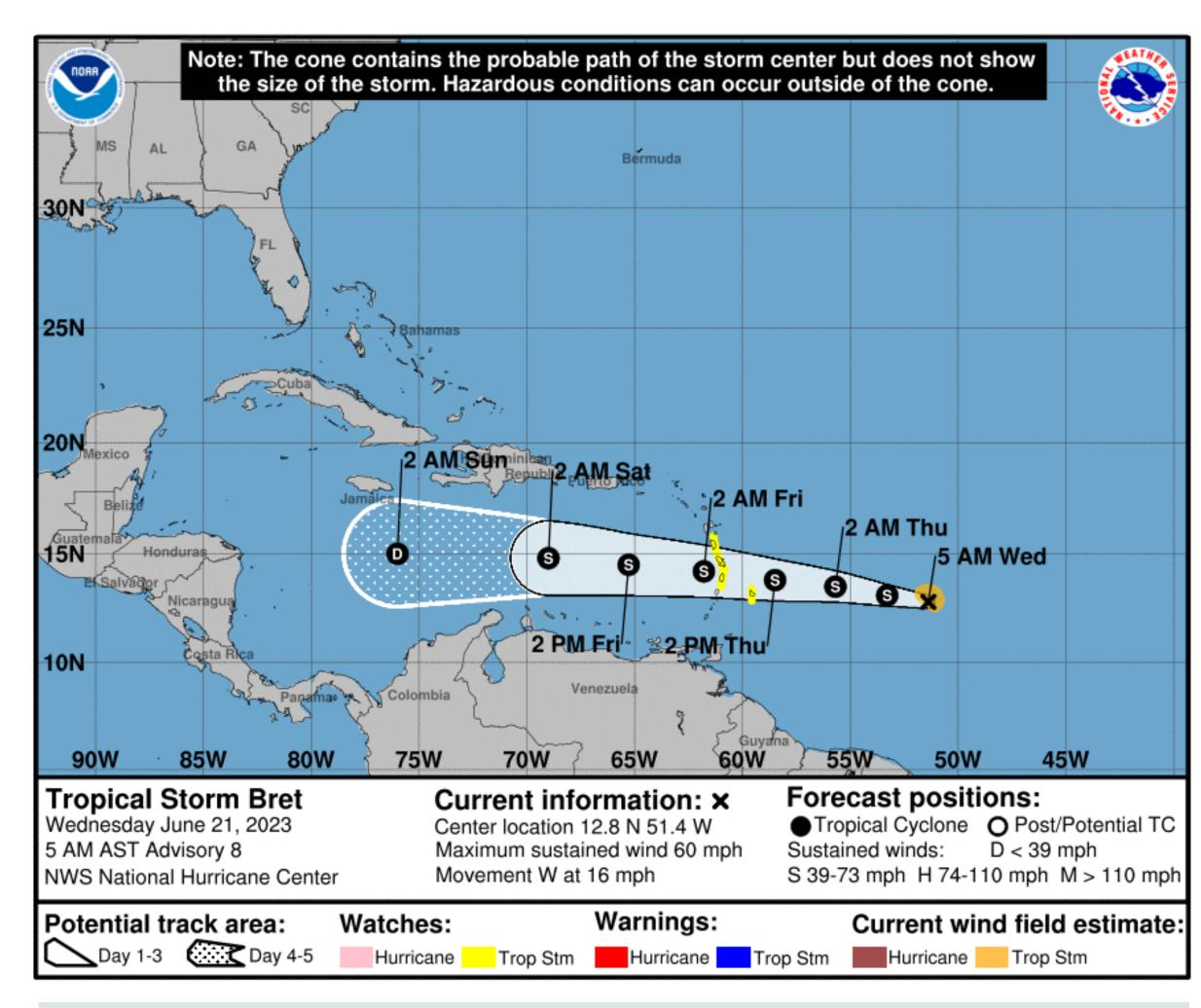
34 KT Wind Radii...50NE 40SE 0SW 50NW

12 FT Seas Radii...90NE 45SE 30SW 60NW

Forecast Information

Tropical Storm Bret





NOTE: Do not focus on the exact track. Impacts can occur well outside the area enclosed by the cone.

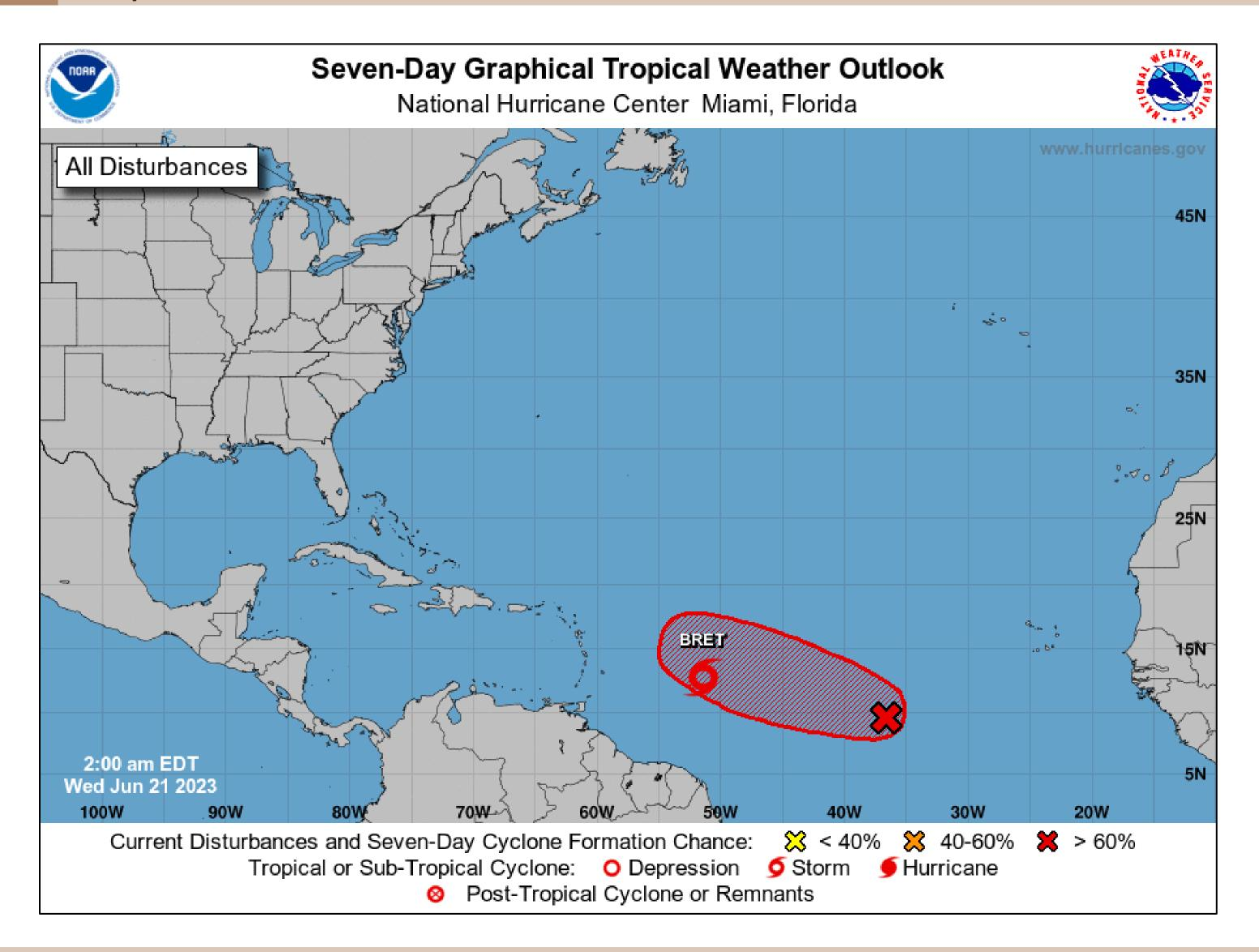
...Bret forecast to move across the Lesser Antilles Thursday afternoon and Thursday night as a strong tropical storm...

- Some uncertainty in the track and intensity forecast
- Forecast to continue a westward movement
- A slight increase in wind speed expected within the next 36 hours
- Tropical Storm Watch in effect for Barbados, Dominica, Martinique, and St. Lucia
- Additional watches and warnings likely for these and other islands in the Lesser Antilles today
- Bret forecast to weaken into a Tropical Depression Saturday night into Sunday morning

Tropical Weather Outlook

Tropical Storm Bret





- Tropical wave located in the central Atlantic between Bret and the Cabo Verde Islands
- System has a high potential of becoming a tropical depression during the next couple of days while it moves westward at 10 to 15 KT across the central Atlantic
- **Reminder:** The hatched area represents a possible development area, not the system's path after development occurs.

T.S. Wind Speed Probabilities

Tropical Storm Bret





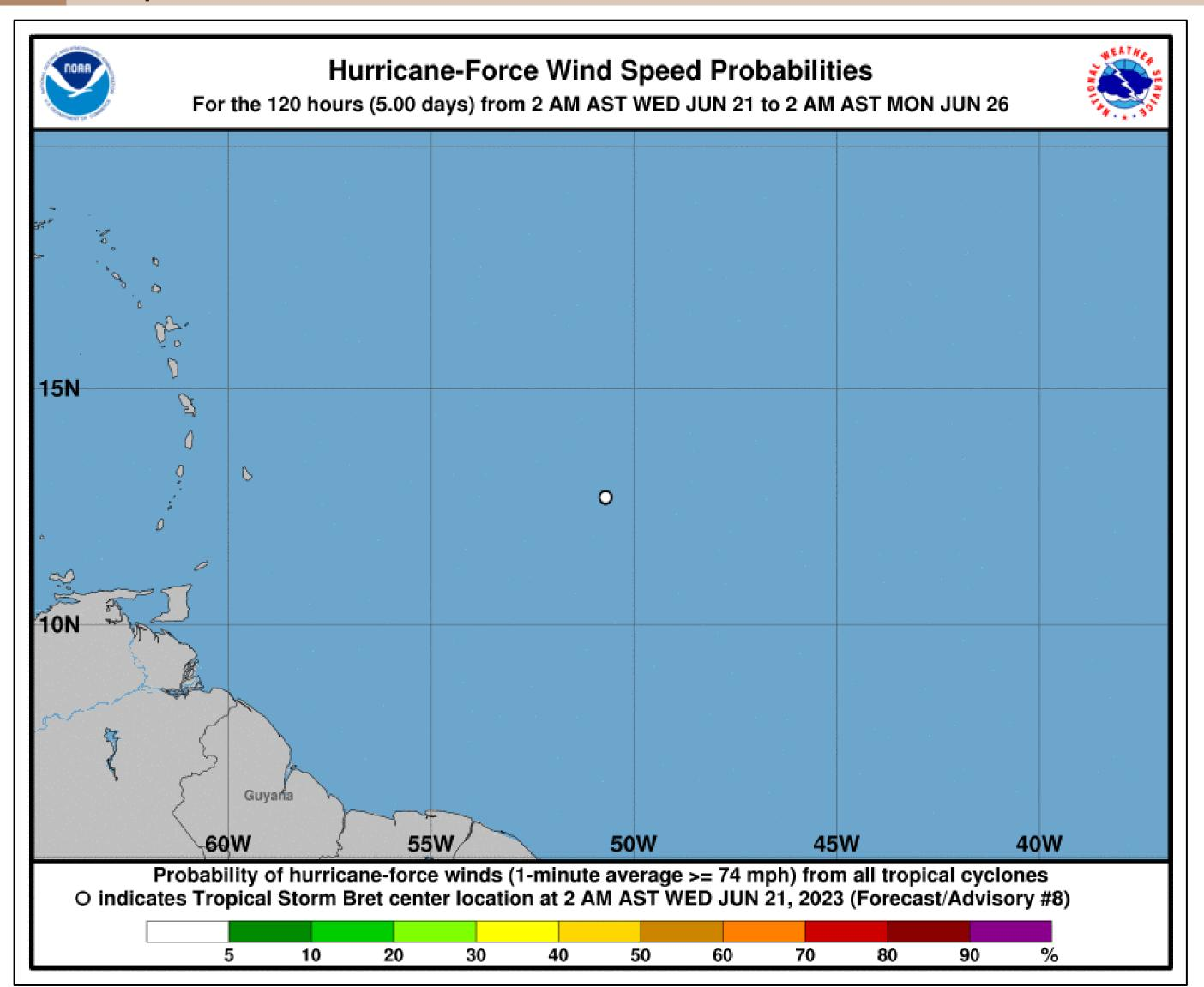
Probabilities of sustained tropical storm force winds (34 kt to 63 kt) over the next 5 days, based off this cyclone's wind radii and track:

- Ponce, PR 5%
- Vieques, PR 5%
- St Croix 5%
- St Maarten 5%
- Dominica 30%
- St Lucia 40%
- Barbados 30%
- St Vincent 20%

Hurricane Wind Speed Probabilities

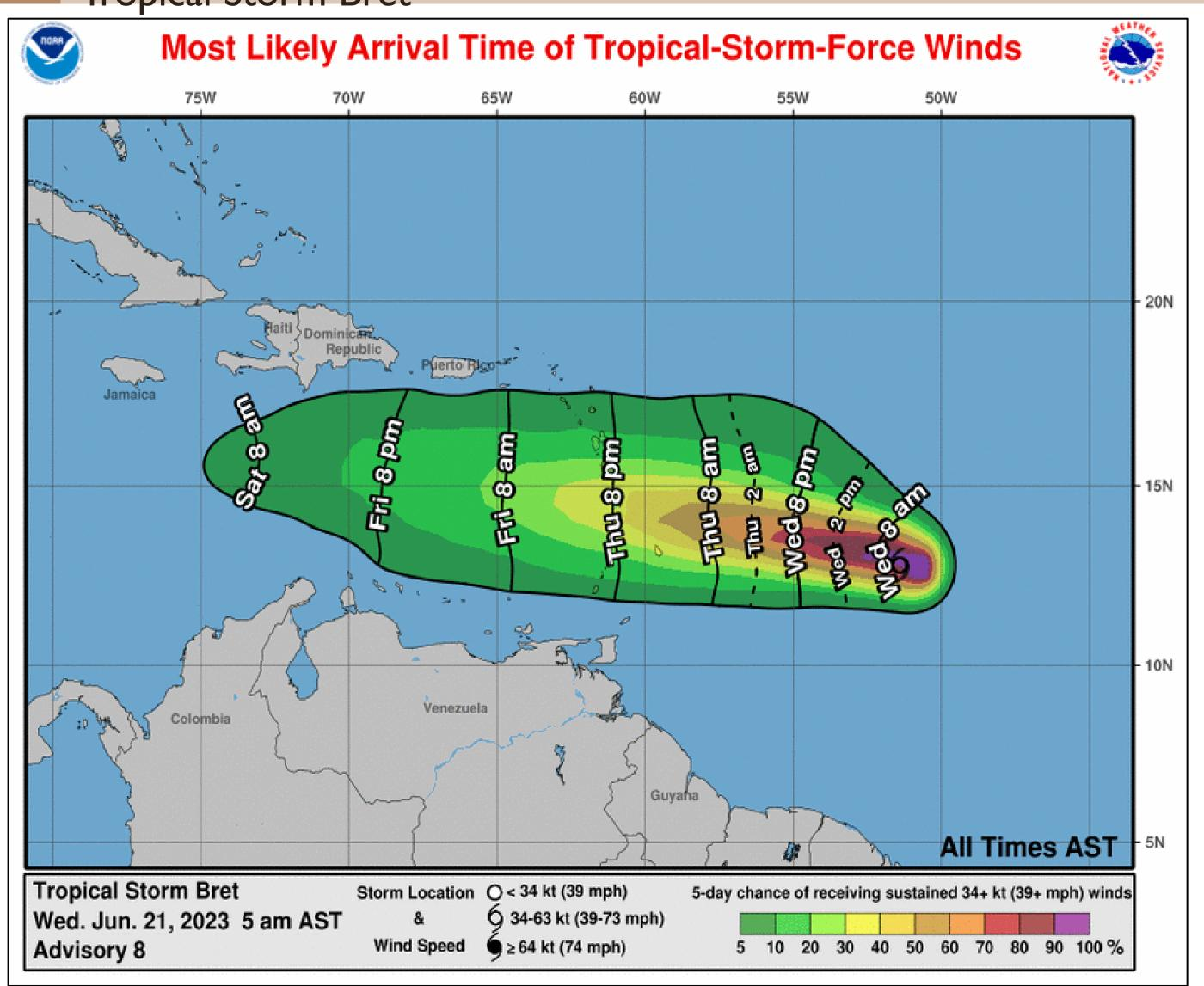
Tropical Analysis and Forecast Branch NWS National Hurricane Center

Tropical Storm Bret



■ **Zero** Probabilities of sustained hurricane force winds (64 kt +) over the next 5 days, based off this cyclone's wind radii and track

Tropical Storm Bret

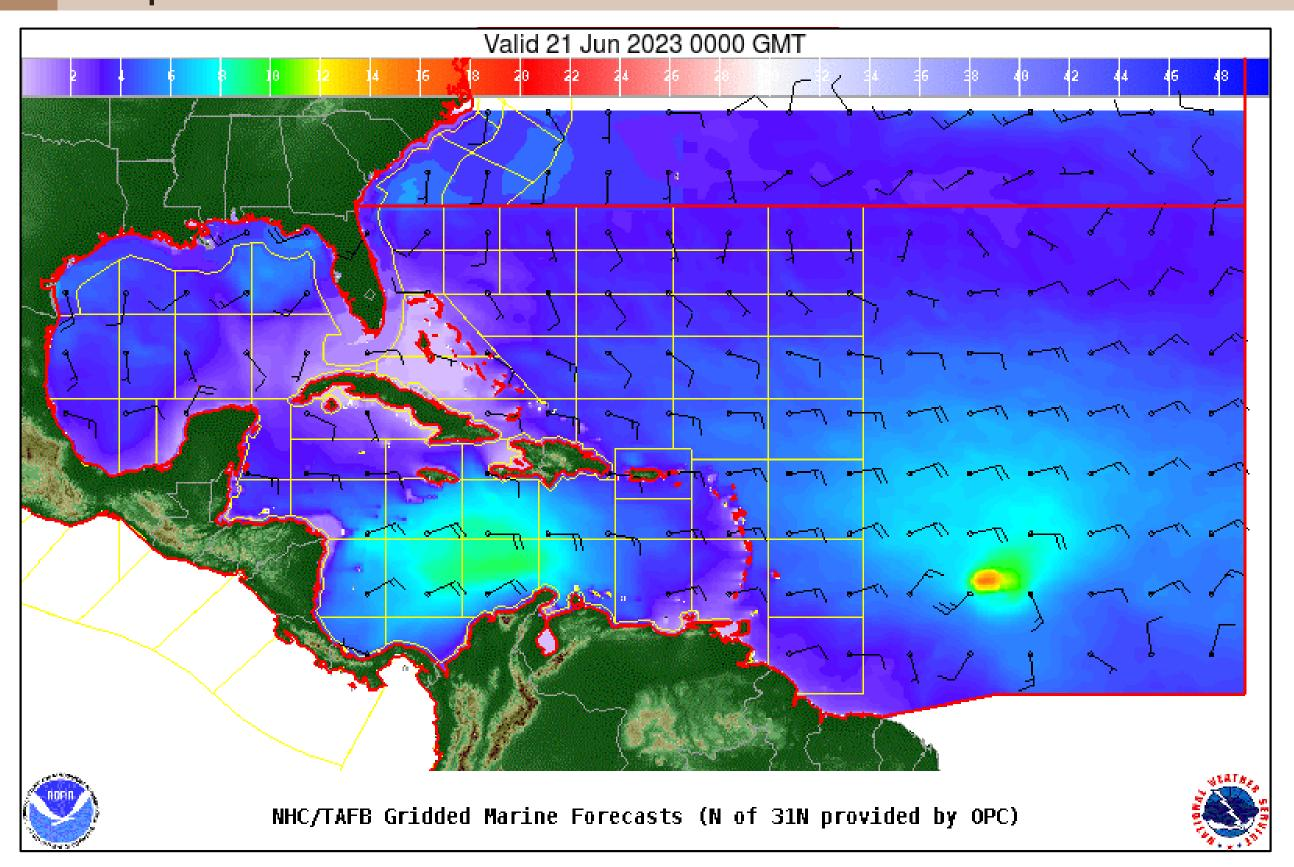


- Most likely time of arrival of Tropical Storm Force Winds (34kt to 63 kt) for this cyclone based off the current track and wind radii:
- Lesser Antilles late Thursday
- USVI Thursday night
- PR Friday morning

Tropical Ana NWS Nati

Tropical Analysis and Forecast Branch NWS National Hurricane Center

Tropical Storm Bret



Current Conditions Wednesday Morning

Peak Winds: 50 KT

Peak Seas: 16 FT

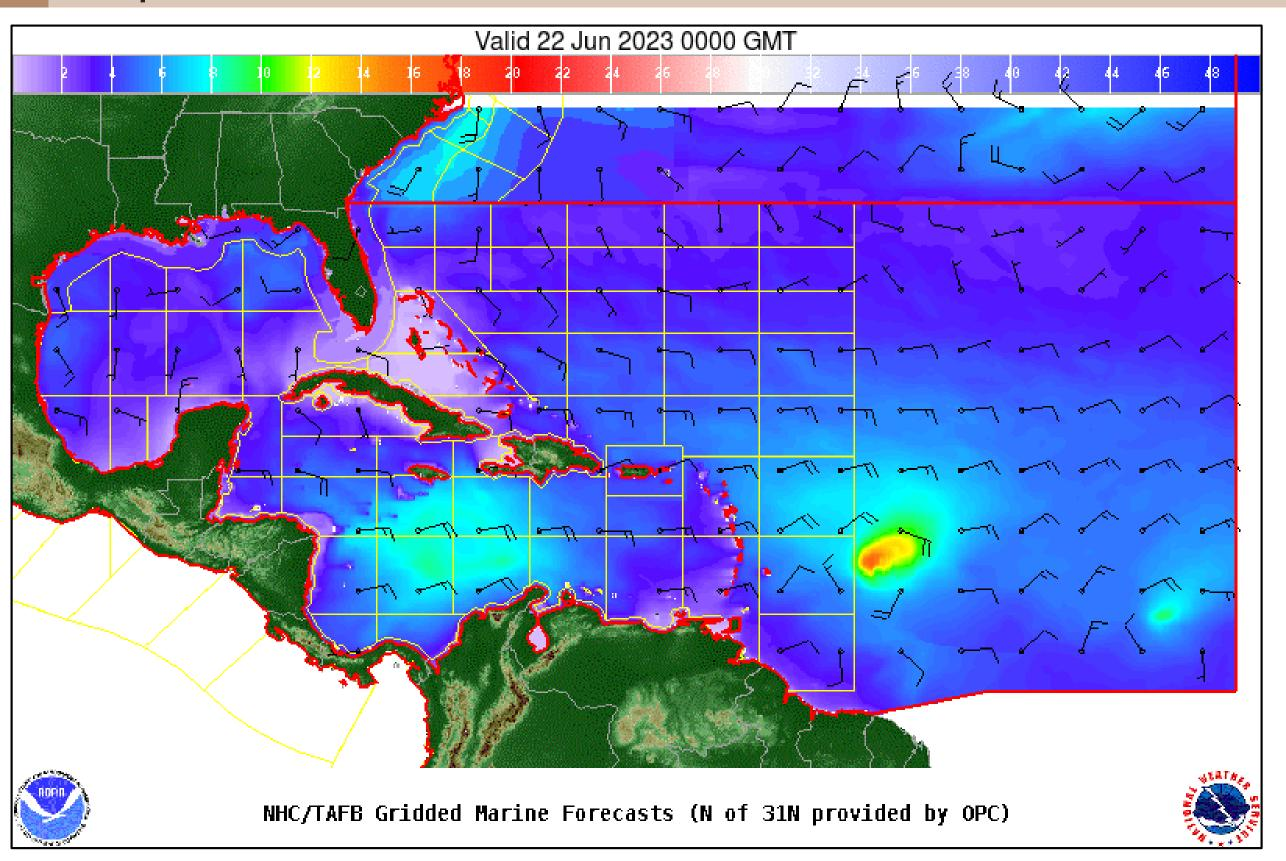
Wave heights are in feet



Significant Wave Height (ft)

Tropical Analysis and Forecast Branch NWS National Hurricane Center

Tropical Storm Bret



24 Hour Forecast Wednesday Evening

Peak Winds: 55 KT

Peak Seas: 22 FT

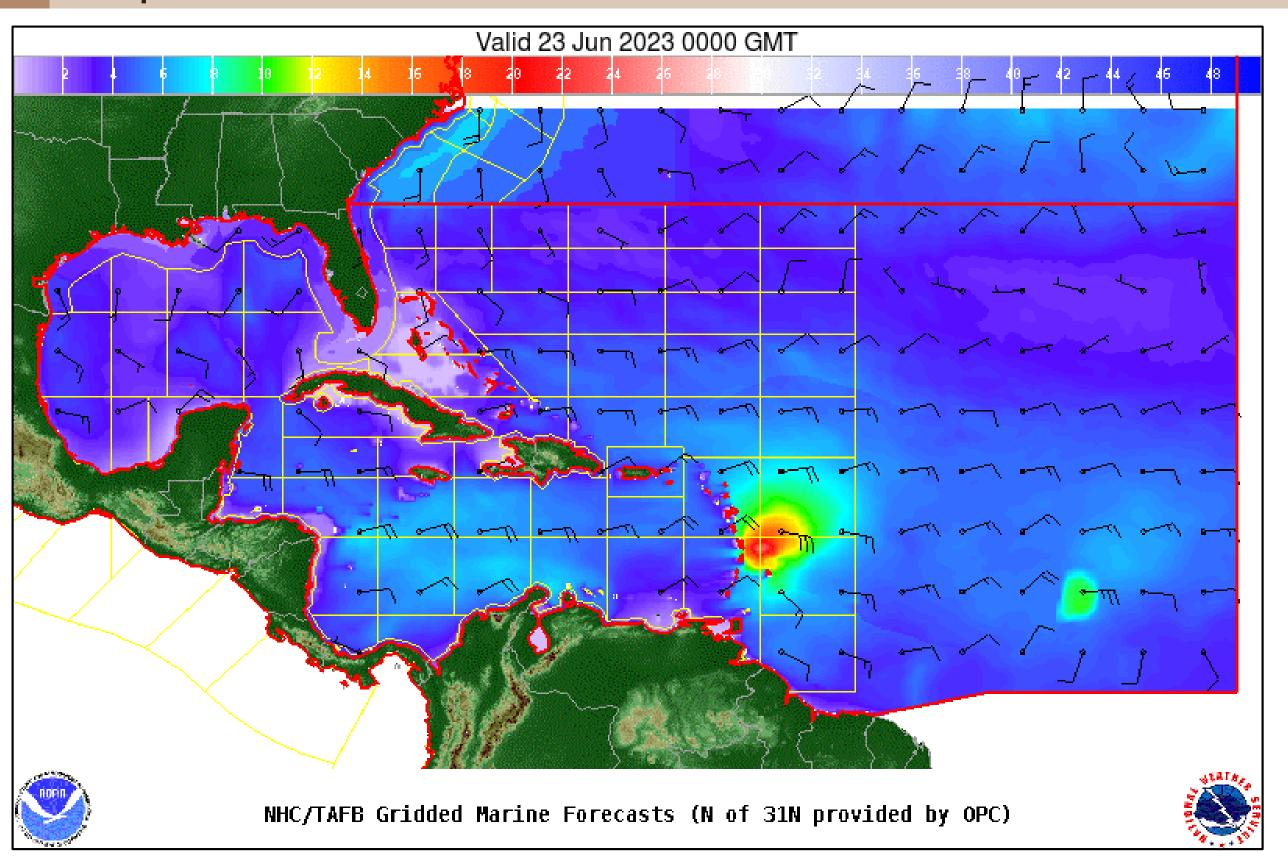
Wave heights are in feet



Significant Wave Height (ft)

Tropical Analysis and Forecast Branch NWS National Hurricane Center

Tropical Storm Bret



48 Hour Forecast Thursday Evening

Peak Winds: 50 KT

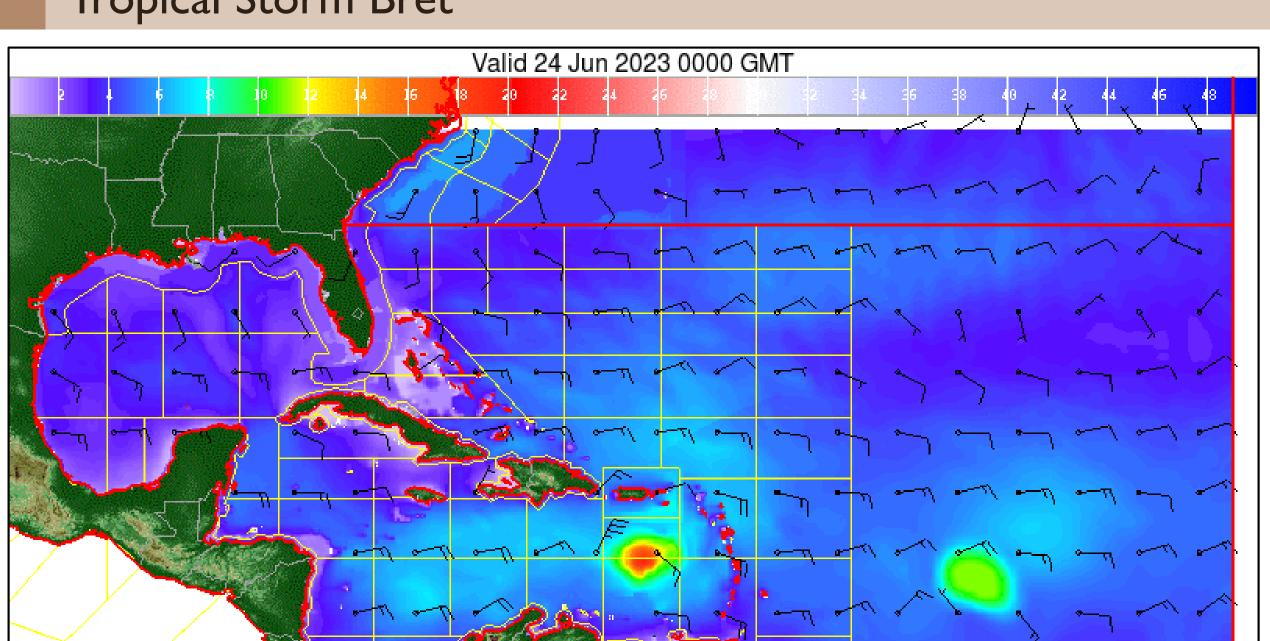
Peak Seas: 22 FT

Wave heights are in feet



Significant Wave Height (ft)

Tropical Storm Bret



NHC/TAFB Gridded Marine Forecasts (N of 31N provided by OPC)



72 Hour Forecast Friday Evening

Peak Winds: 40 KT

Peak Seas: 18

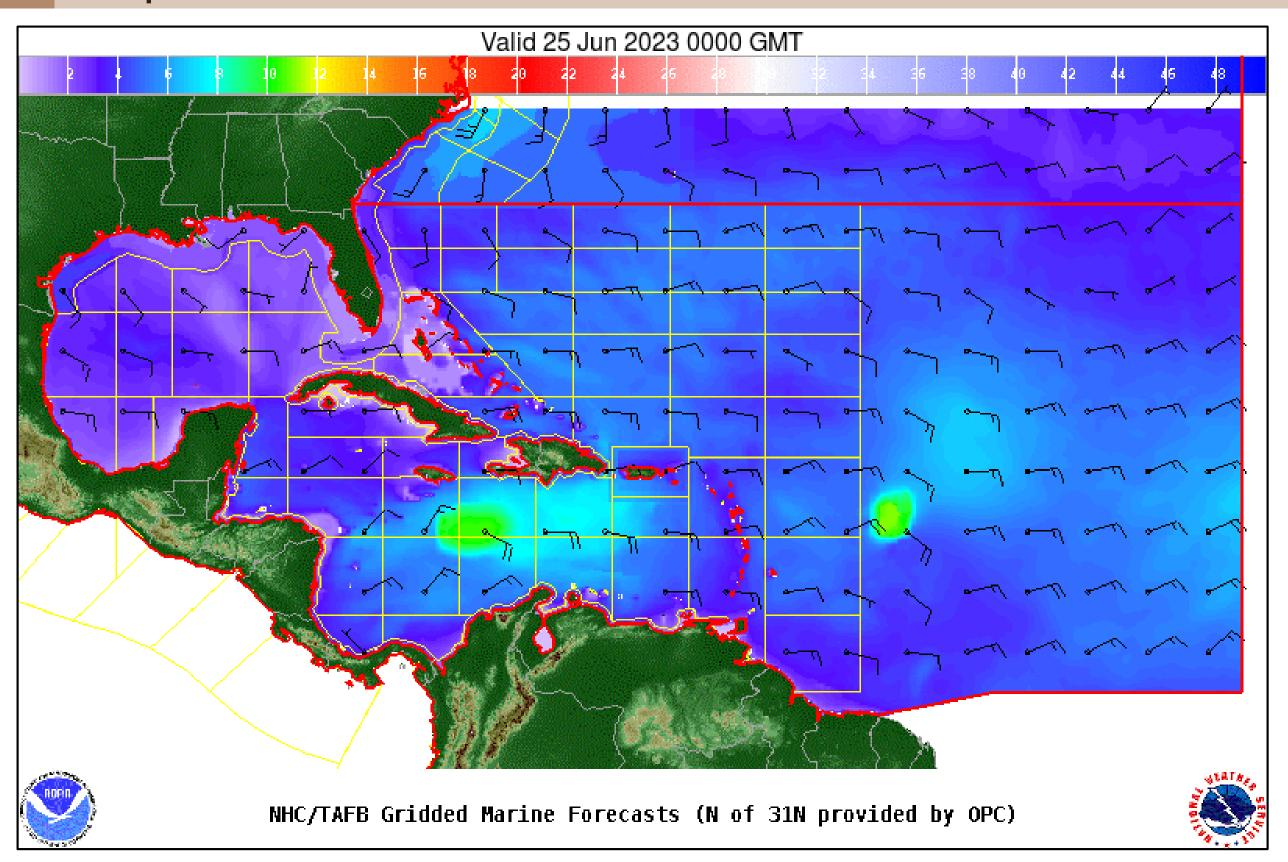
Wave heights are in feet



Significant Wave Height (ft)

Tropical Analysis and Forecast Branch NWS National Hurricane Center

Tropical Storm Bret



96 Hour Forecast Saturday Evening

Peak Winds: 35 KT

Peak Seas: 15 FT

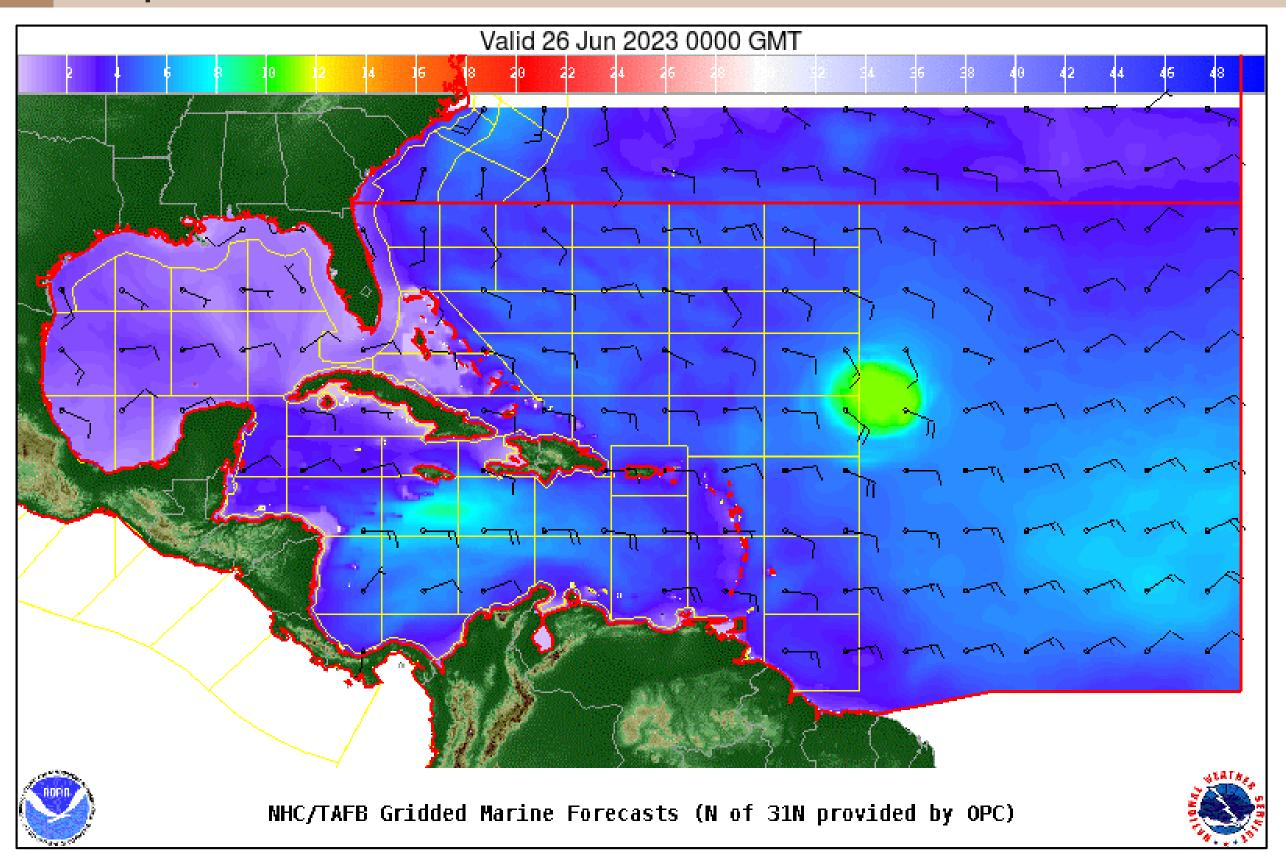
Wave heights are in feet



Significant Wave Height (ft)

Tropical Analysis and Forecast Branch NWS National Hurricane Center

Tropical Storm Bret



120 Hour Forecast Sunday Evening

Peak Winds: 30 KT

Peak Seas: 11 FT

Wave heights are in feet



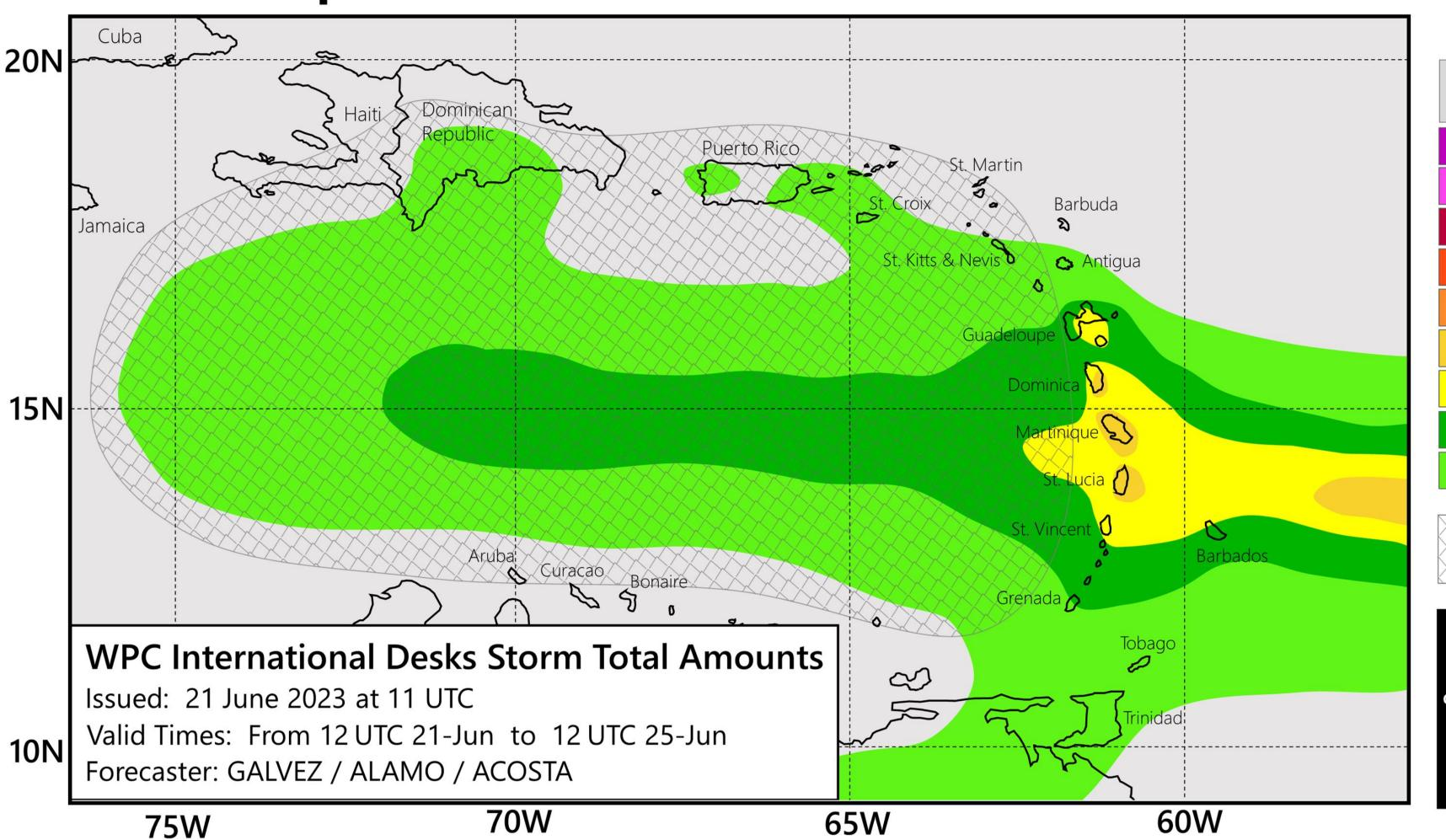
Significant Wave Height (ft)

Images from NWS Weather Prediction Center



Tropical Analysis and Forecast Branch NWS National Hurricane Center

Tropical Storm Bret Total Rainfall





| Rainfall | |
|----------|---------|
| inches | mm |
| 30+ | 750+ |
| 20-30 | 500-750 |
| 16-20 | 400-500 |
| 12-16 | 300-400 |
| 8-12 | 200-300 |
| 6-8 | 150-200 |
| 4-6 | 100-150 |
| 2-4 | 50-100 |
| 1-2 | 25-50 |



NOTE

This forecast is for planning purposes. A detailed official forecast will be issued by the respective National Hydro Meteorological Service.

Tropical Storm Bret



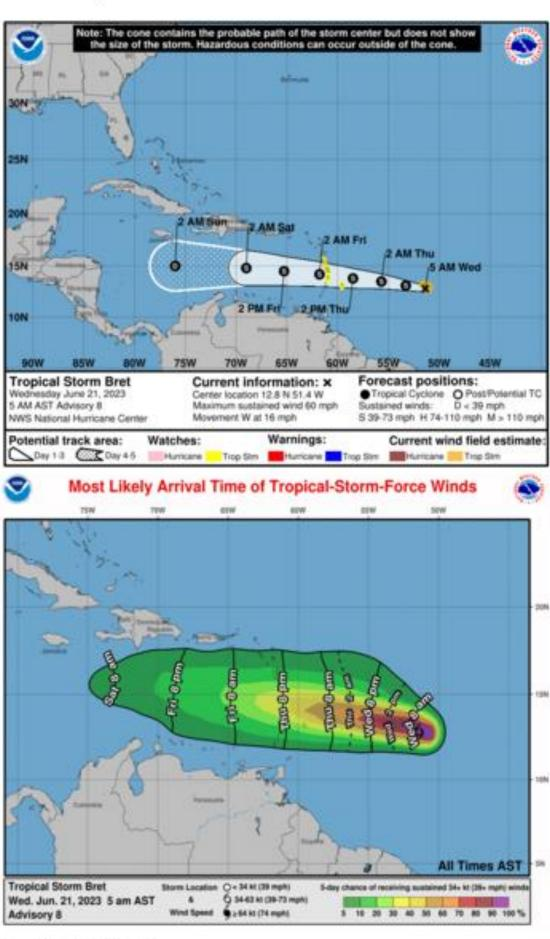
Tropical Analysis and Forecast Branch NWS National Hurricane Center



Key Messages for Tropical Storm Bret

Advisory 8: 5:00 AM AST Wed Jun 21, 2023

- 1. Bret is forecast to approach the Lesser Antilles through Thursday morning and then move across those islands Thursday afternoon and Thursday night as a strong tropical storm, bringing a risk of flooding from heavy rainfall, strong winds, and dangerous waves along the coast.
- 2. Given the uncertainty in the track and intensity forecasts, it is too early to specify the location and magnitude of where Bret's associated hazards could occur. A Tropical Storm Watch is in effect for Barbados, Dominica, Martinique, and St. Lucia, and additional watches and warnings are likely for these and other islands in the Lesser Antilles today.



For more information go to hurricanes.gov

Marine Key Messages:

- Strong Tropical Storm to affect Lesser Antilles Thu afternoon and Thu night
- Peak winds and seas expected within the next 36 to 48 hours
 - 55 KT
 - 22 FT

```
IMPACTS FOR District 7 (through next 5 days)

Winds - Moderate

Storm Surge - Low

Rainfall/Flash Flooding - Moderate

Tornadoes - Low

Waves - Moderate
```



TROPICAL STORM BRET BRIEFING

You can contact the Tropical Analysis and Forecast Branch at 305-229-4424

The Next Briefing Will Be: Thursday 8:00 AM EDT

You can always find get the latest graphics and information for this storm at www.hurricanes.gov