IMPACTS FOR District 7 (through next 5 days)

Winds - Moderate

Storm Surge - Moderate

Rainfall/Flash Flooding - Moderate

**Tornadoes – None** 

Waves - Moderate

# TROPICAL STORM BRET BRIEFING



7:45 AM EDT

Tuesday, June 20, 2023

Prepared by:

Stephen Konarik

Tropical Analysis and Forecast Branch NWS National Hurricane Center

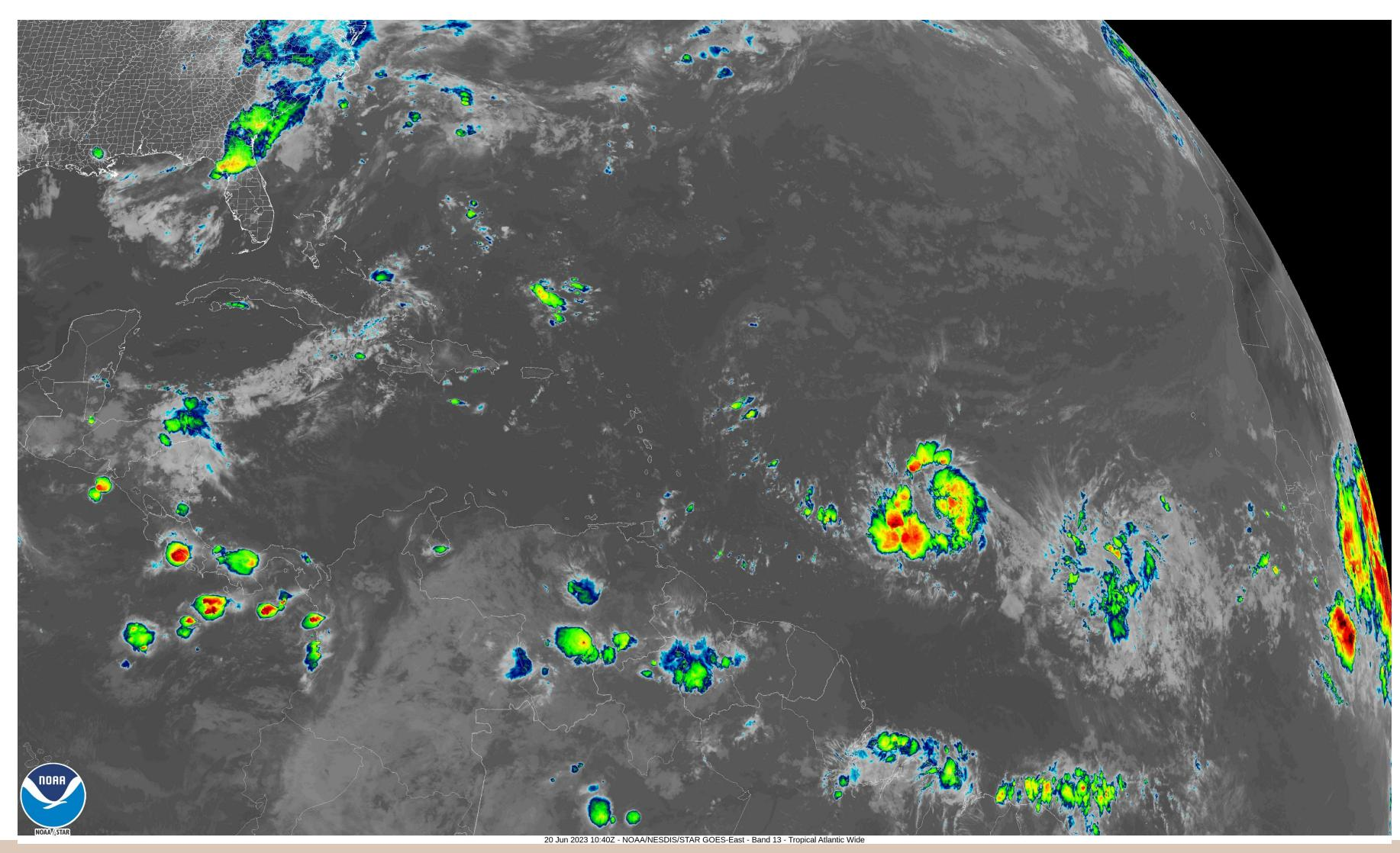




Winds - Moderate
Storm Surge - Moderate
Rainfall/Flash Flooding - Moderate
Waves - Moderate

## Current Satellite View

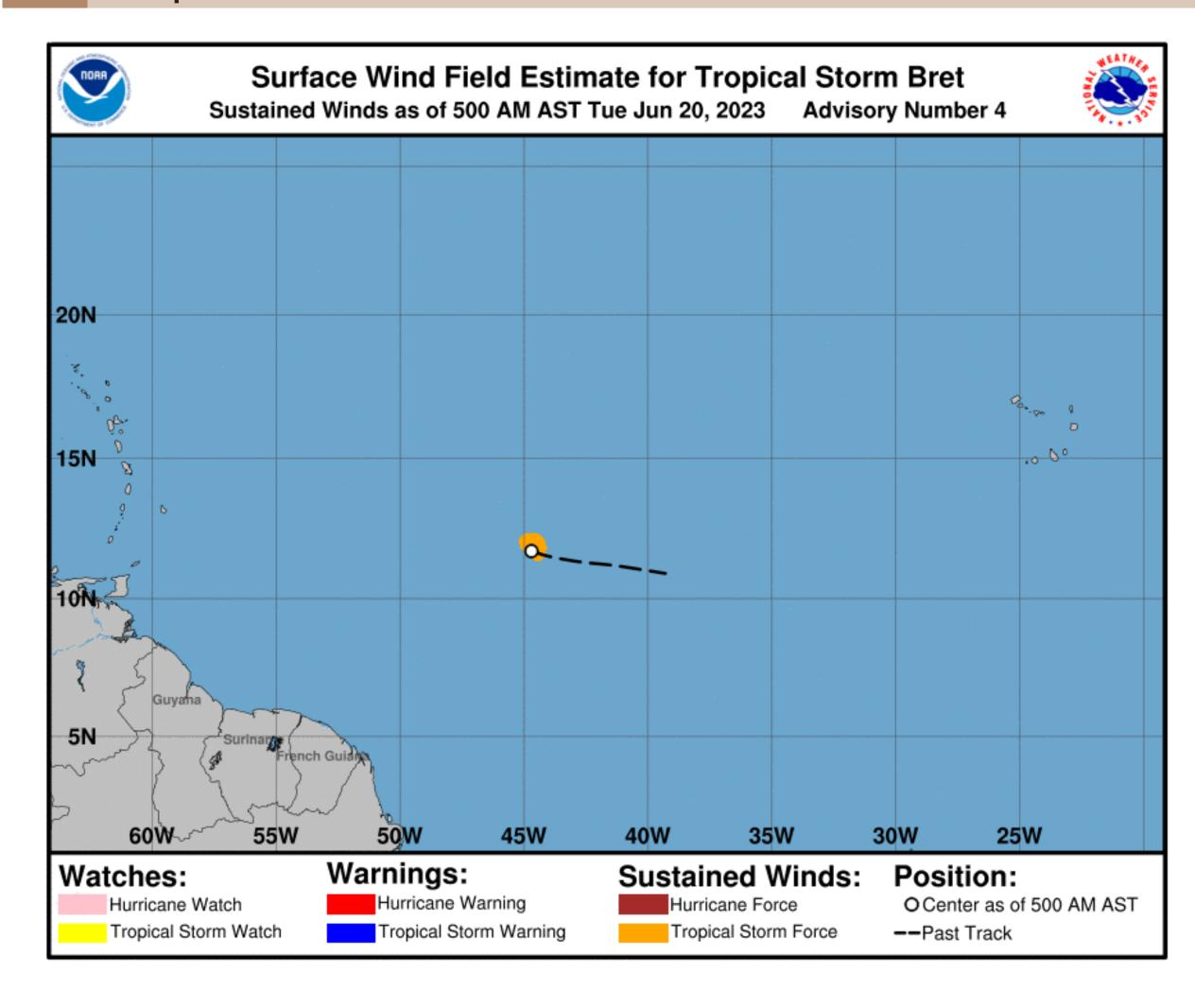
#### Tropical Storm Bret



### Situation Overview

#### Tropical Storm Bret





## ...BRET CONTINUES WESTWARD AND EXPECTED TO STRENGTHEN...

SUMMARY OF 500 AM EDT...0900 UTC...

\_\_\_\_\_

LOCATION... I 1.7N 44.7W

ABOUT 1130 MI...1815 KM E OF THE SOUTHERN WINDWARD ISLANDS

MAXIMUM SUSTAINED WINDS...35 KT

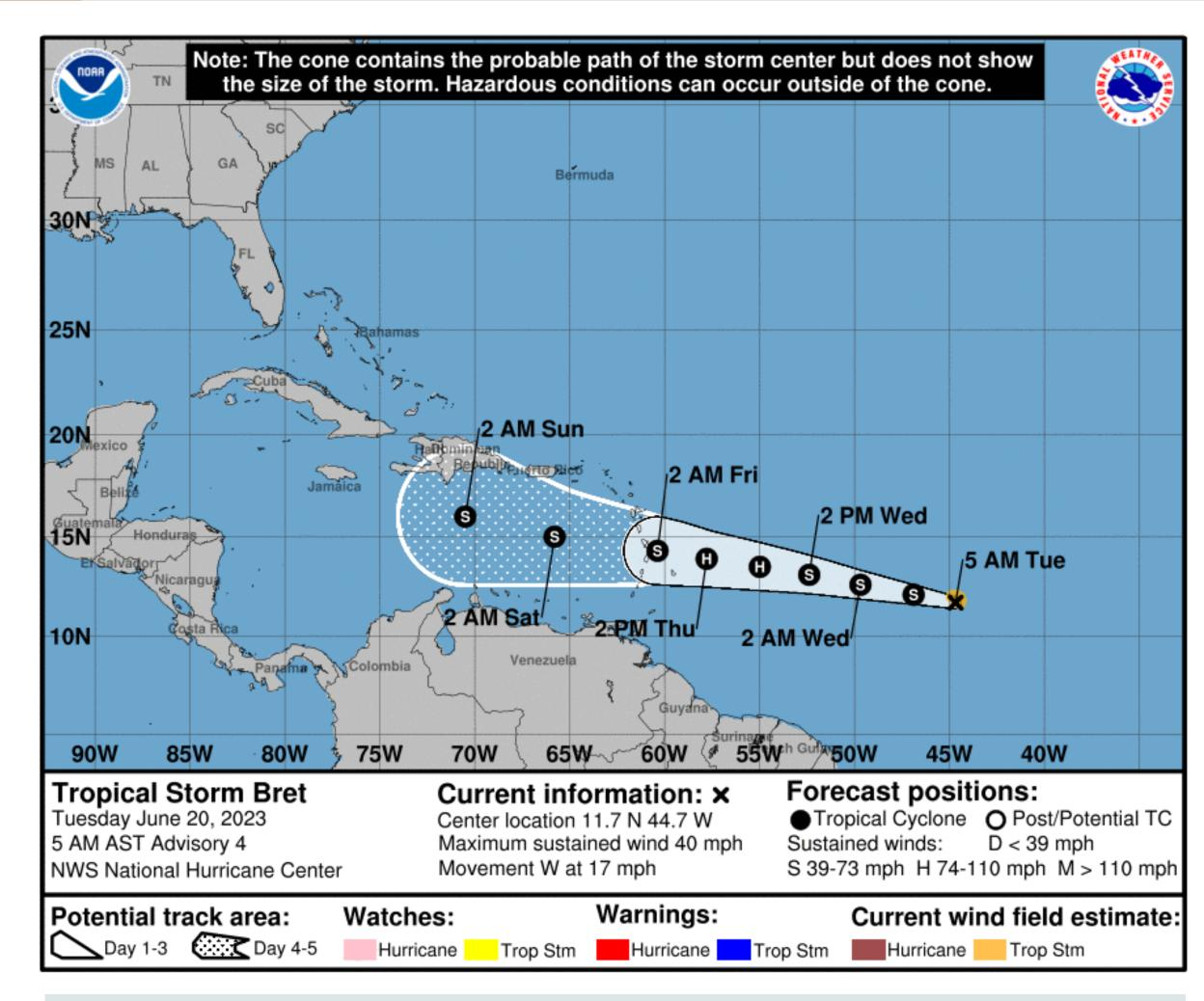
PRESENT MOVEMENT...W OR 280 DEGREES AT 15 KT

**WAVES...13 FT** 

34 kt wind radii: 40 NM NE 30 NM SE 0 NM SW 40 NM NW I2 ft sea radii: 60 NM NE 0 NM SE 0 NM SW 60 NM NW

## Tropical Analysis and Forecast Branch NWS National Hurricane Center

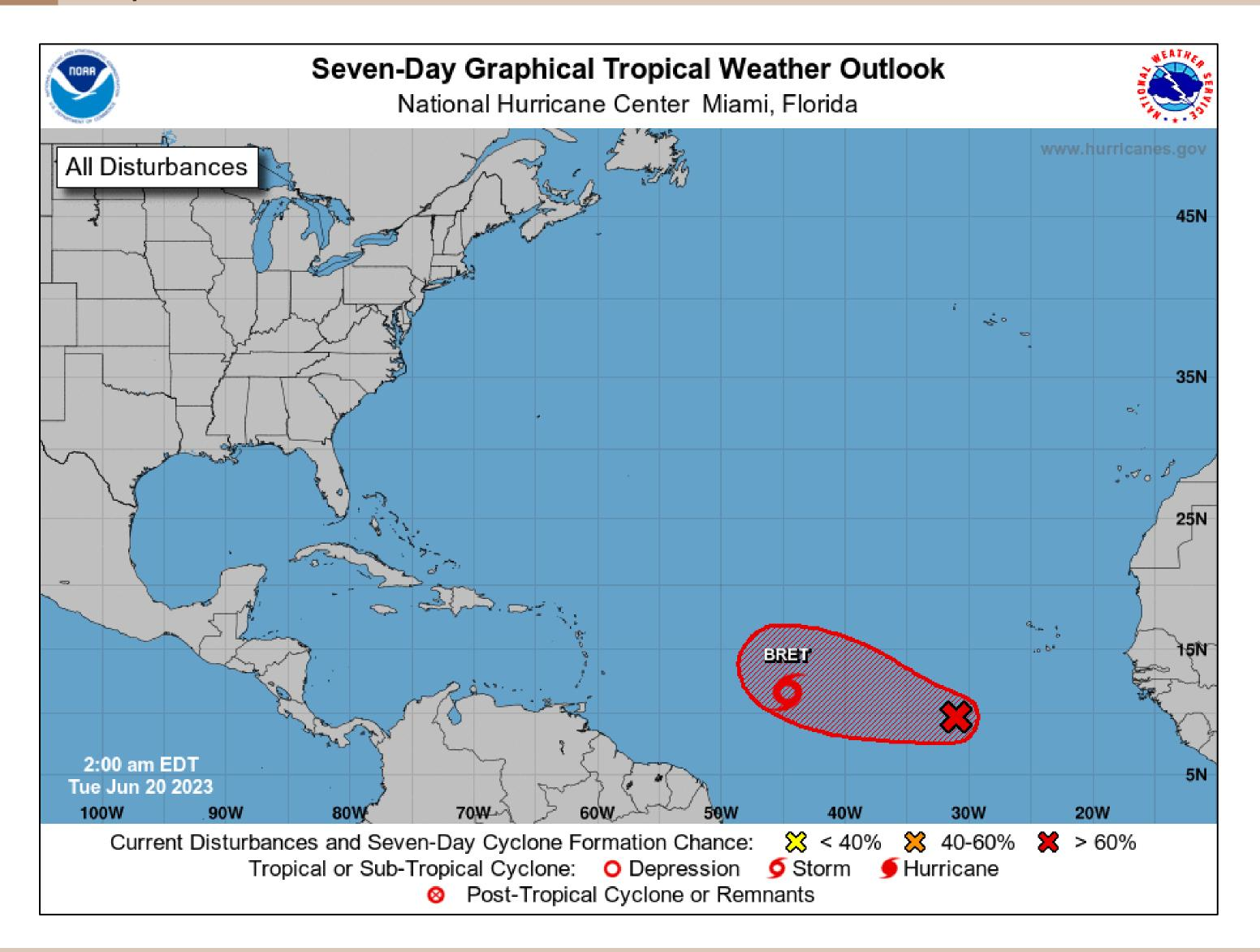
#### Tropical Storm Bret



**NOTE:** Do not focus on the exact track. Impacts can occur well outside the area enclosed by the cone.

## ...INTERESTS IN THE LESSER ANTILLES SHOULD MONITOR BRET'S PROGRESS...

- LARGER than usual uncertainty in strengthen and track
- Strengthening forecast into late week
- Forecast to become a hurricane Wed
- Unfavorable conditions may lead to slight weakening as Bret approaches Caribbean.



- Another disturbance behind
   Bret likely to develop
- This system has a better chance of curving north before reaching the Lesser Antilles

■ **Reminder:** The hatched area represents a possible development area, not the system's path after development occurs.

## T.S. Wind Speed Probabilities

#### Tropical Storm Bret

70W ~

20

10

65W

30

5N



55W

60

Probability of tropical-storm-force winds (1-minute average >= 39 mph) from all tropical cyclones

50

O indicates Tropical Storm Bret center location at 2 AM AST TUE JUN 20, 2023 (Forecast/Advisory #4)

40



- Santo Domingo, DR 10%
- Ponce, PR 10%
- Aguadilla, PR 10%
- San Juan, PR 5%
- Vieques, PR 10%
- St Thomas, USVI 10%
- St Croix, USVI 10%
- St Marteen 10%
- St Kitts 20%
- Guadeloupe 30%

6/20/2023 7:29 AM www.nhc.noaa.gov

40W

45W

80

90

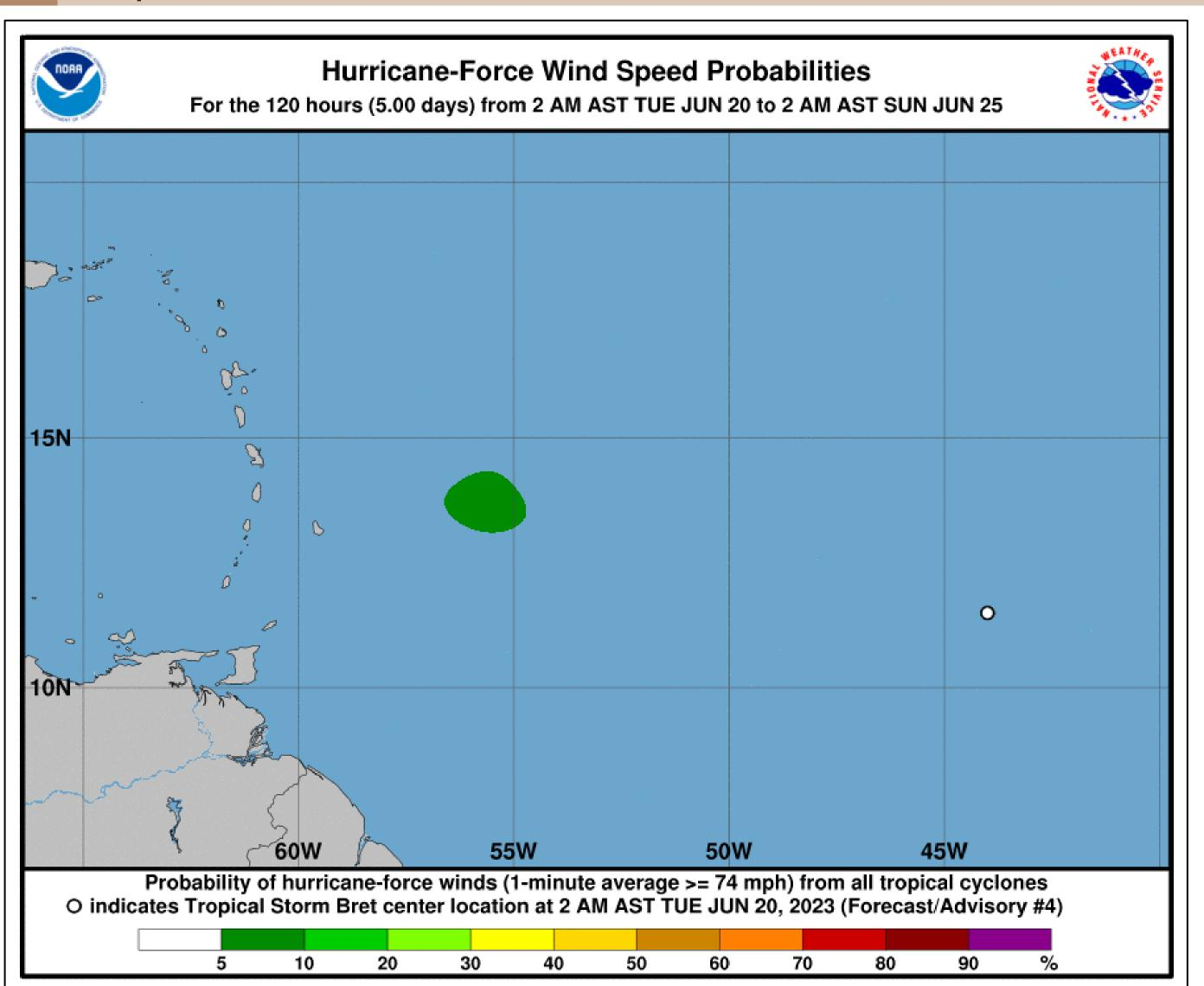
50W

70

## Hurricane Wind Speed Probabilities

## Tropical Analysis and Forecast Branch NWS National Hurricane Center

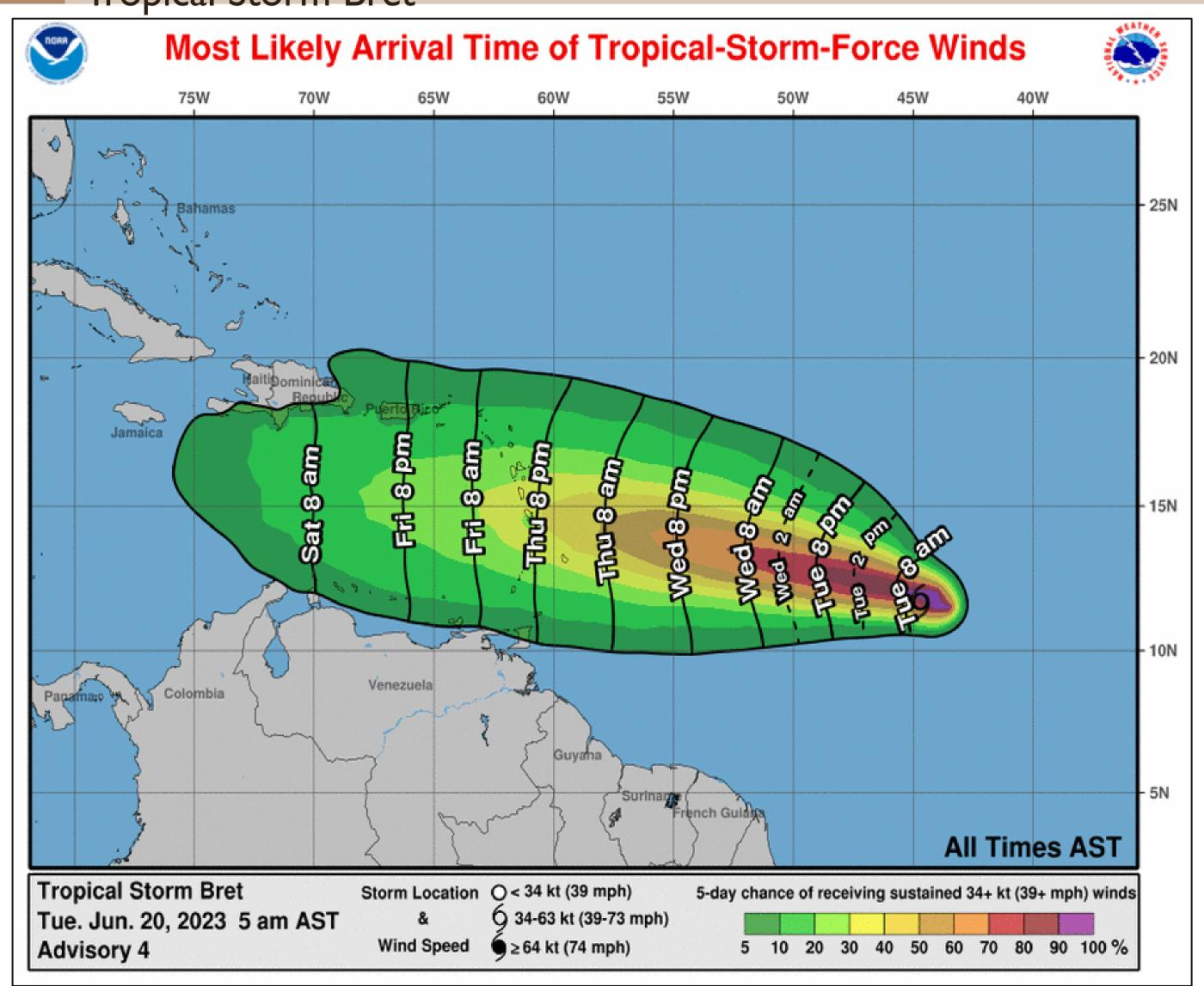
#### Tropical Storm Bret



St Lucia: less than 5%

Barbados: less than 5%

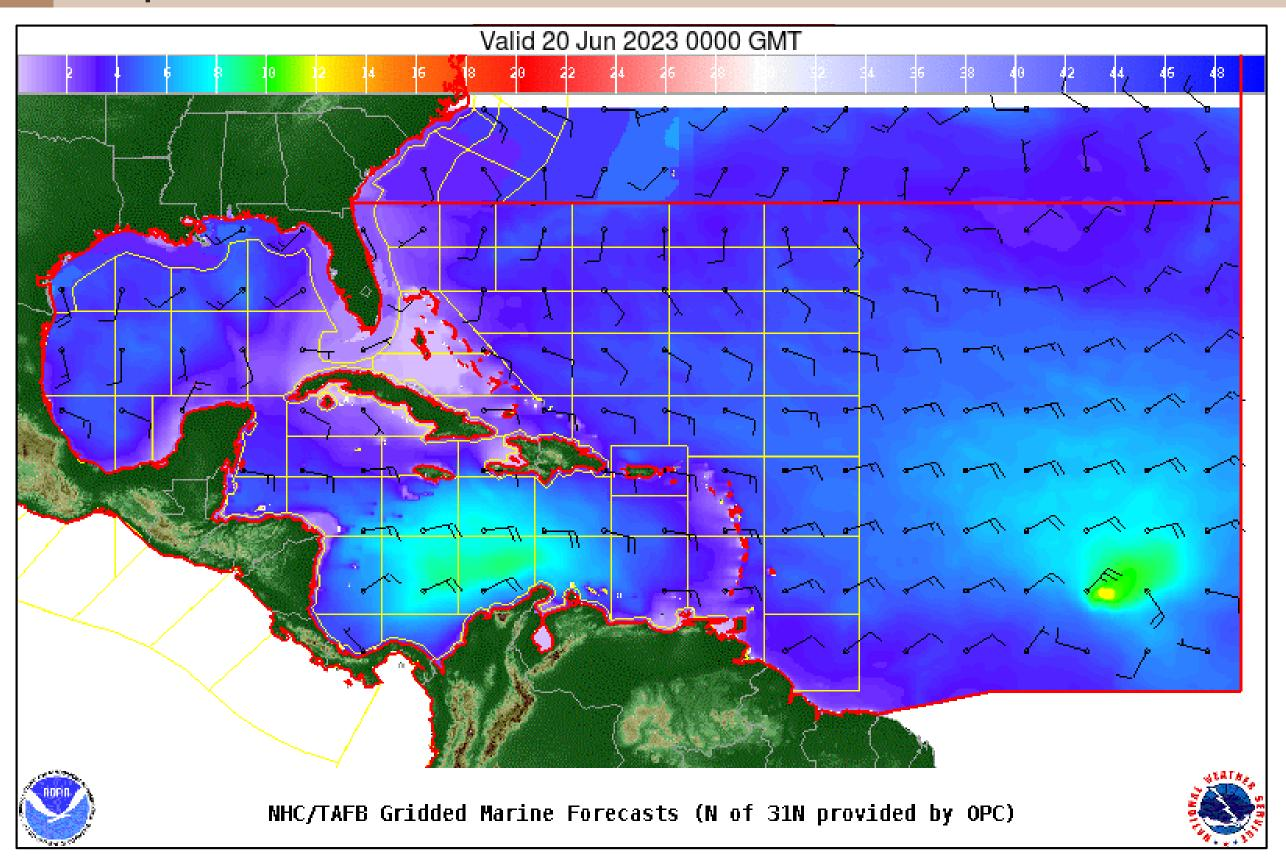
#### Tropical Storm Bret



- Barbados: Thursday
- Windward Islands: late Thursday
- Leeward Islands: late Thursday
- Virgin Islands: Thursday night
- Puerto Rico: Friday

## Tropical Analysis and Forecast Branch NWS National Hurricane Center

#### Tropical Storm Bret



Current Conditions Tuesday Morning

Peak Winds: 35 kt

Peak Seas: 13 ft

Wave heights are in feet

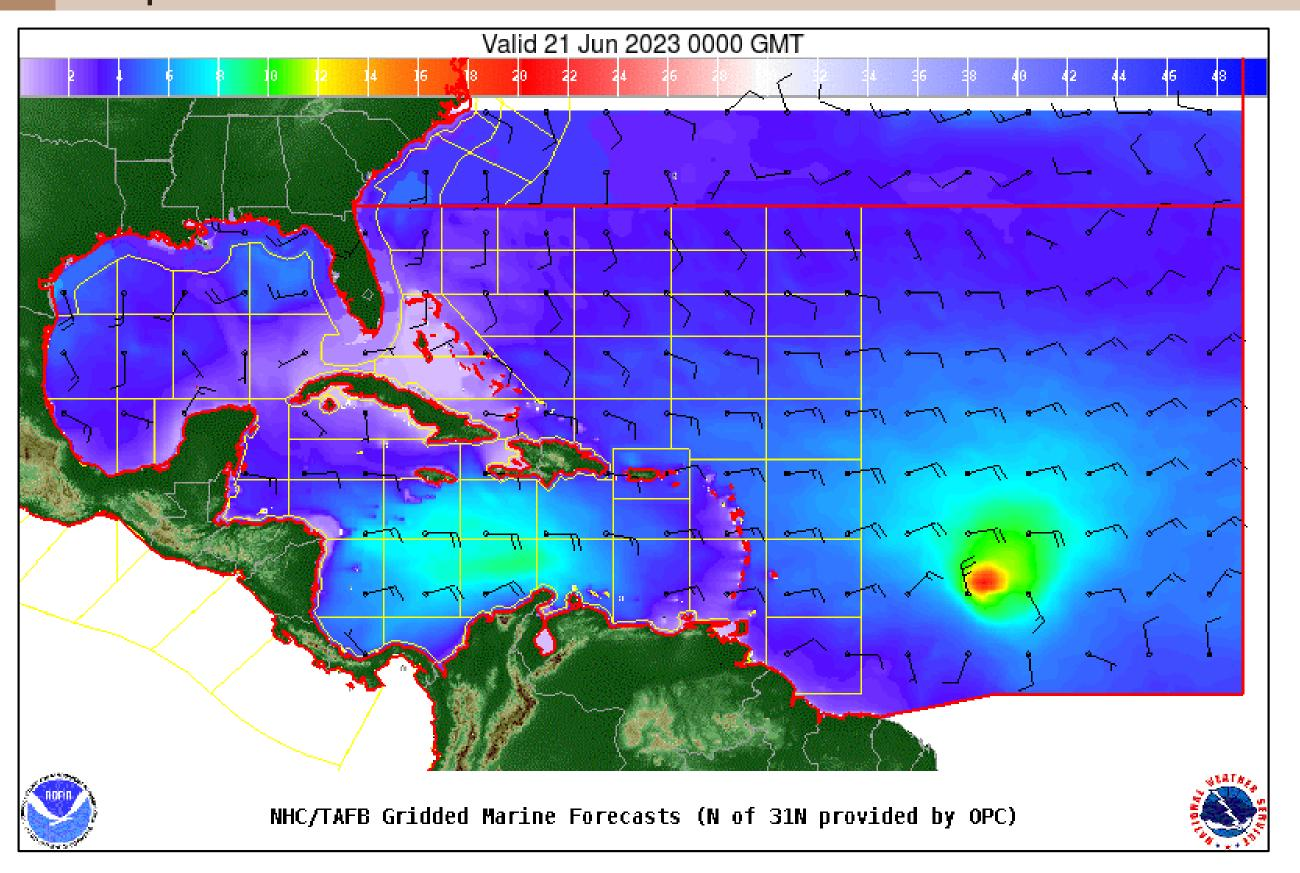


Significant Wave Height (ft)

## SER WINDS

### Tropical Analysis and Forecast Branch NWS National Hurricane Center

#### Tropical Storm Bret

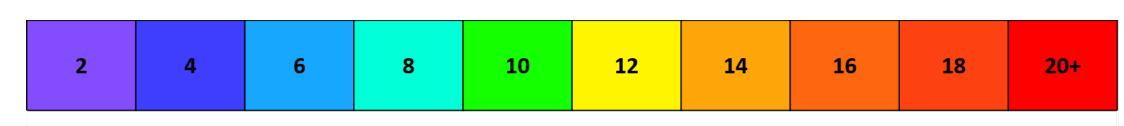


24 Hour Forecast Tuesday Evening

Peak Winds: 50 kt

Peak Seas: 18 ft

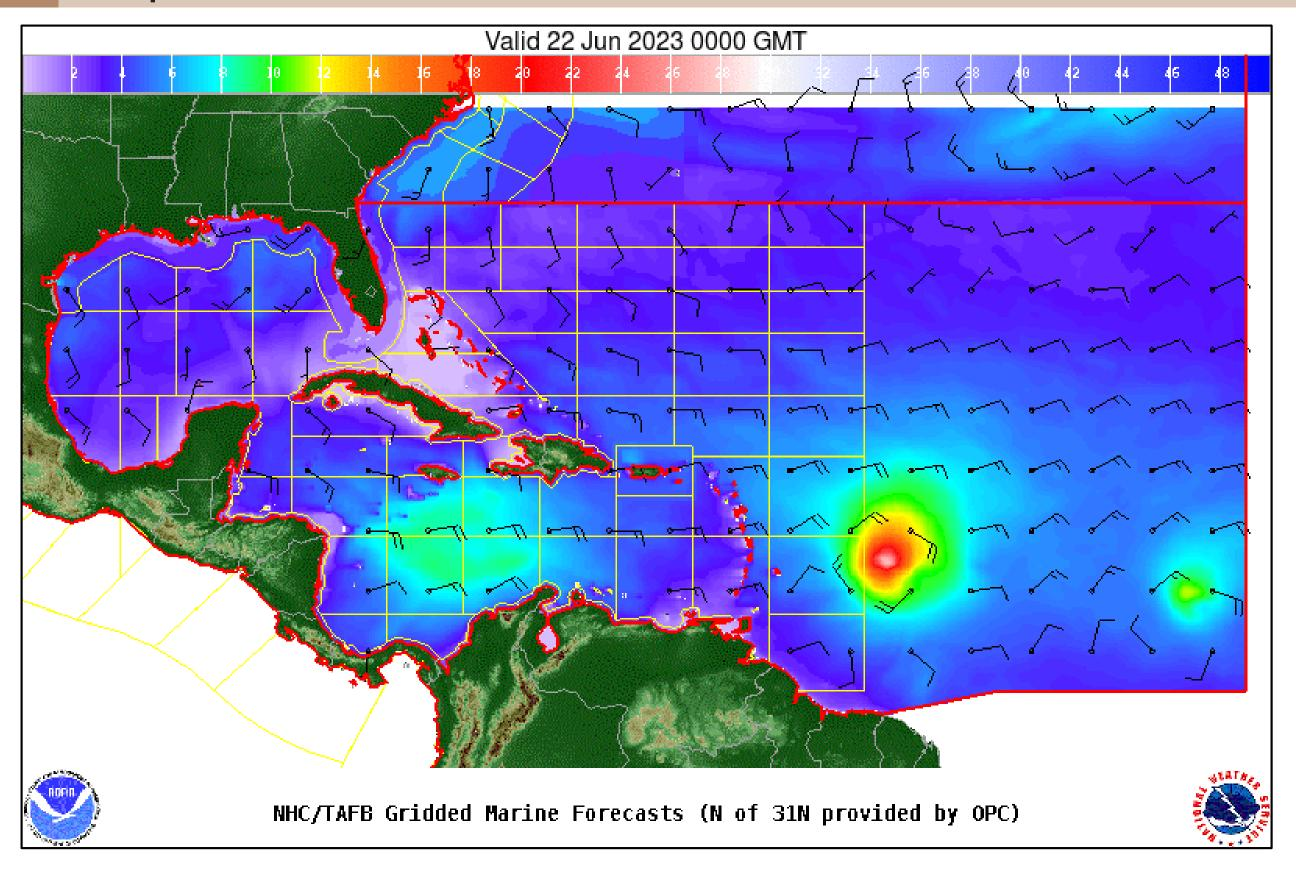
Wave heights are in feet



Significant Wave Height (ft)

## Tropical Analysis and Forecast Branch NWS National Hurricane Center

#### Tropical Storm Bret



48 Hour Forecast

Wednesday Evening

Peak Winds: 60 kt

Peak Seas: 21 ft

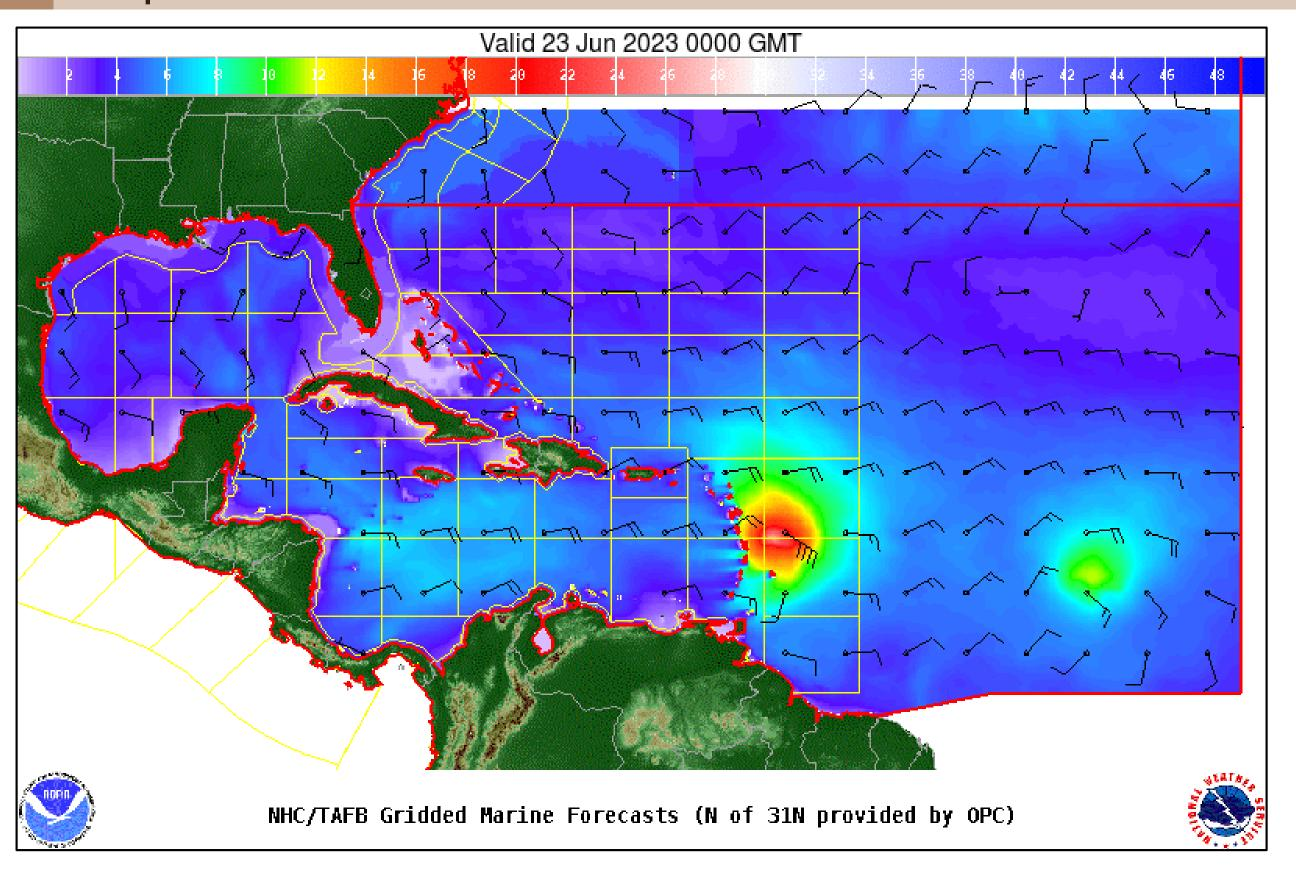
Wave heights are in feet



Significant Wave Height (ft)

## Tropical Analysis and Forecast Branch NWS National Hurricane Center

#### Tropical Storm Bret



72 Hour Forecast

Thursday Evening

Peak Winds: 60 kt

Peak Seas: 21 ft

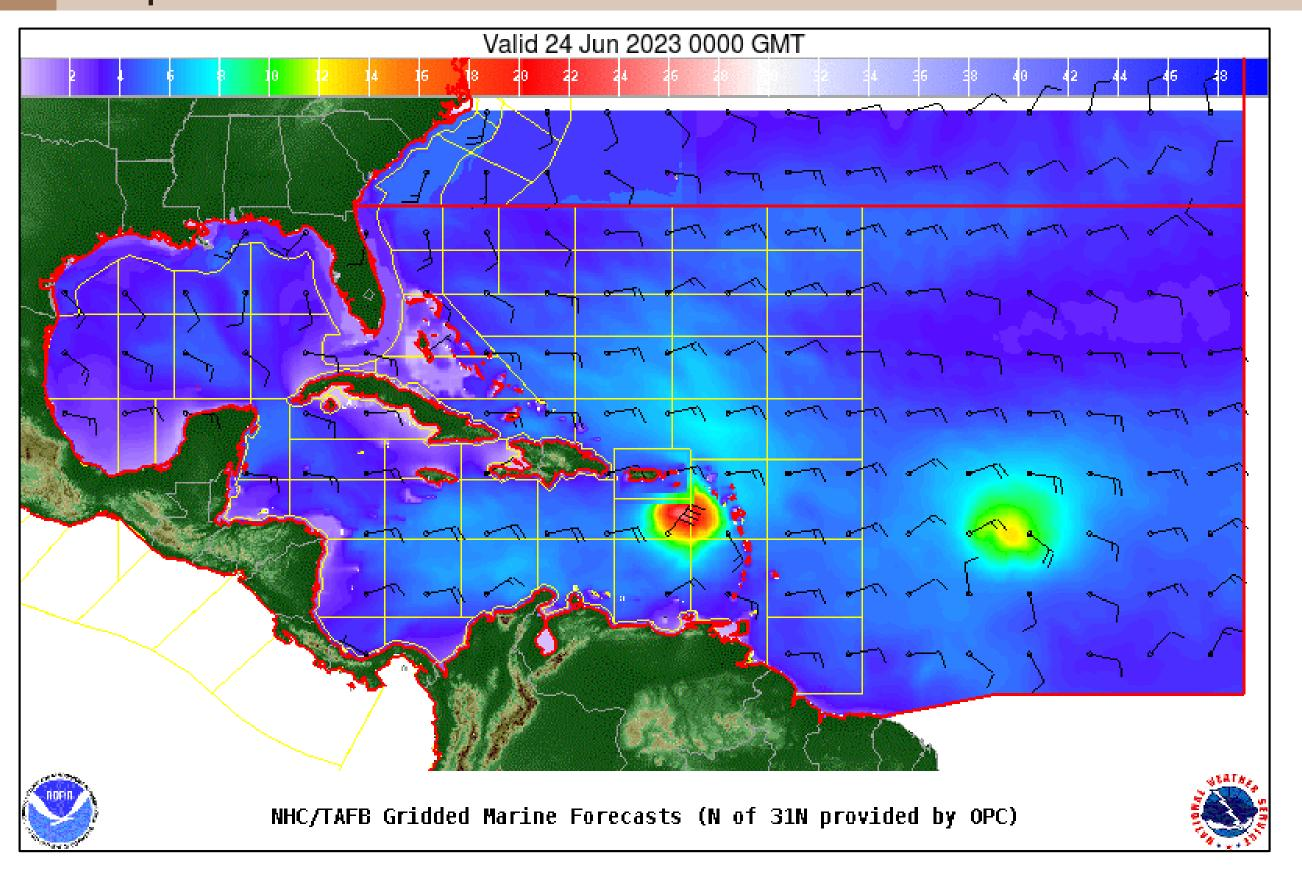
Wave heights are in feet



Significant Wave Height (ft)

## Tropical Analysis and Forecast Branch NWS National Hurricane Center

#### Tropical Storm Bret



96 Hour Forecast

Friday Evening

Peak Winds: 60 kt

Peak Seas: 21 ft

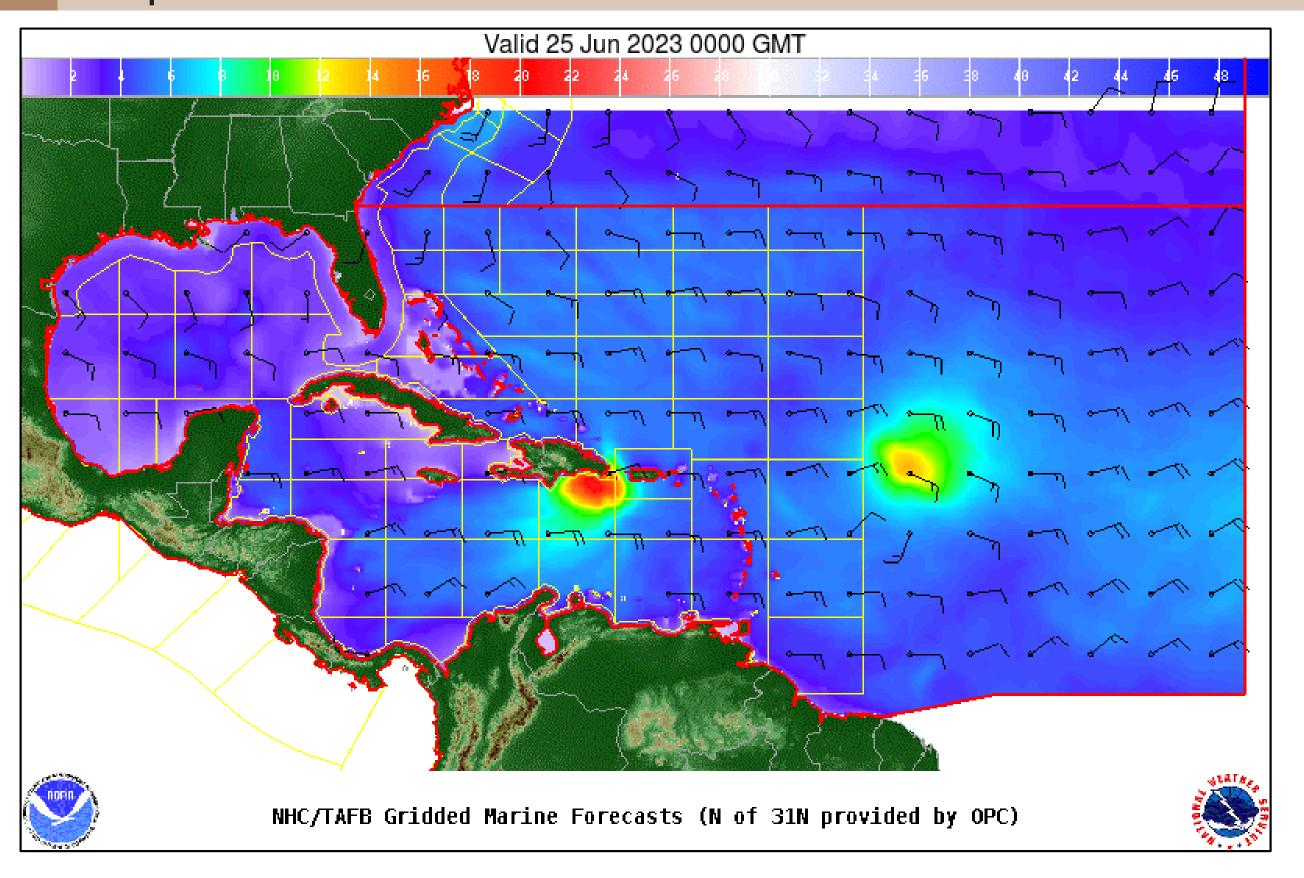
Wave heights are in feet



Significant Wave Height (ft)

## Tropical Analysis and Forecast Branch NWS National Hurricane Center

#### Tropical Storm Bret



120 Hour Forecast

Saturday Evening

Peak Winds: 55 kt

Peak Seas: 20 ft

Wave heights are in feet

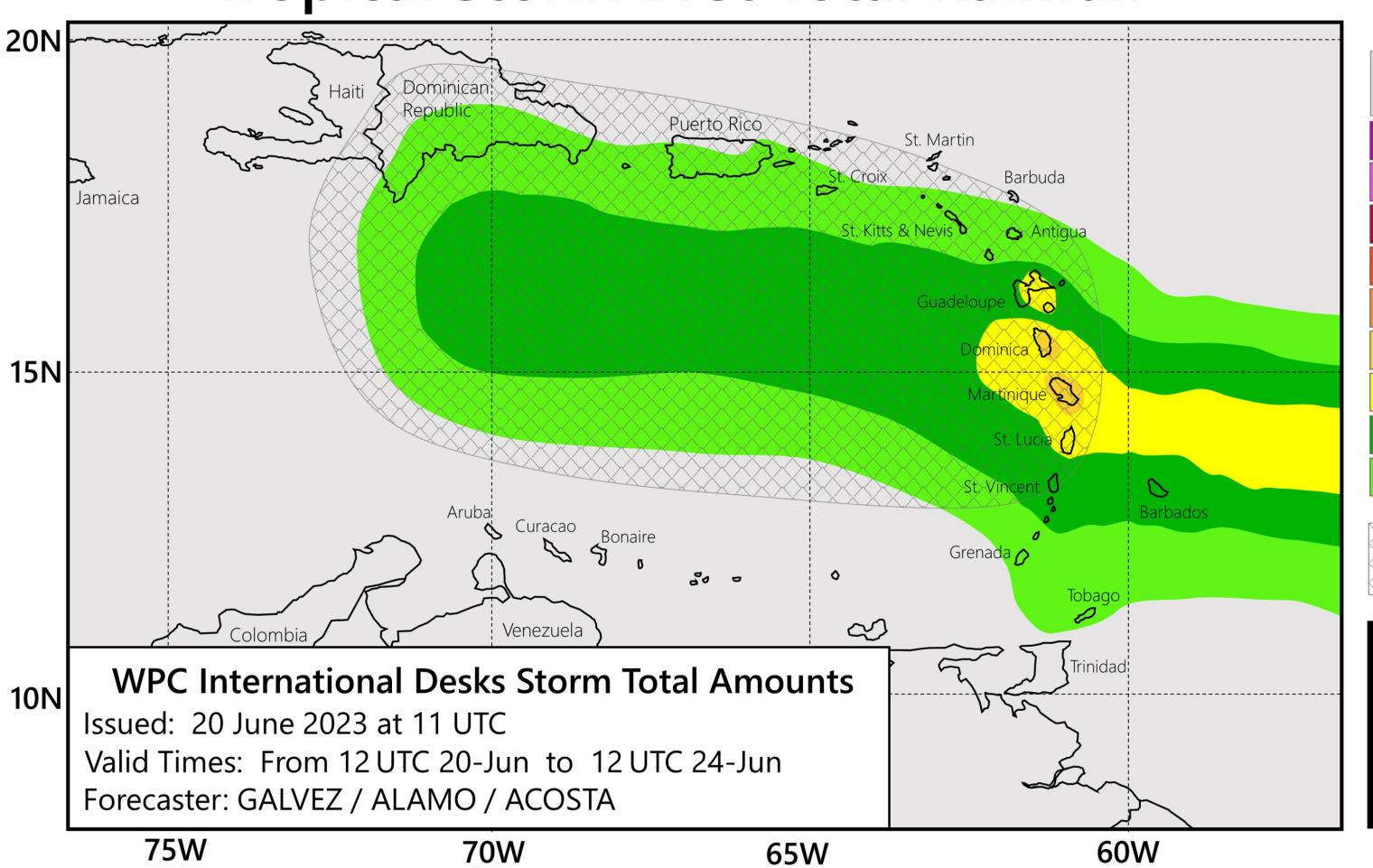


Significant Wave Height (ft)



Tropical Analysis and Forecast Branch NWS National Hurricane Center

### **Tropical Storm Bret Total Rainfall**





Rainfall	
inches	mm
30+	750+
20-30	500-750
16-20	400-500
12-16	300-400
8-12	200-300
6-8	150-200
4-6	100-150
2-4	50-100
1-2	25-50



NOTE
This forecast is for planning purposes. A detailed official forecast will be issued by the respective National Hydro Meteorological Service.

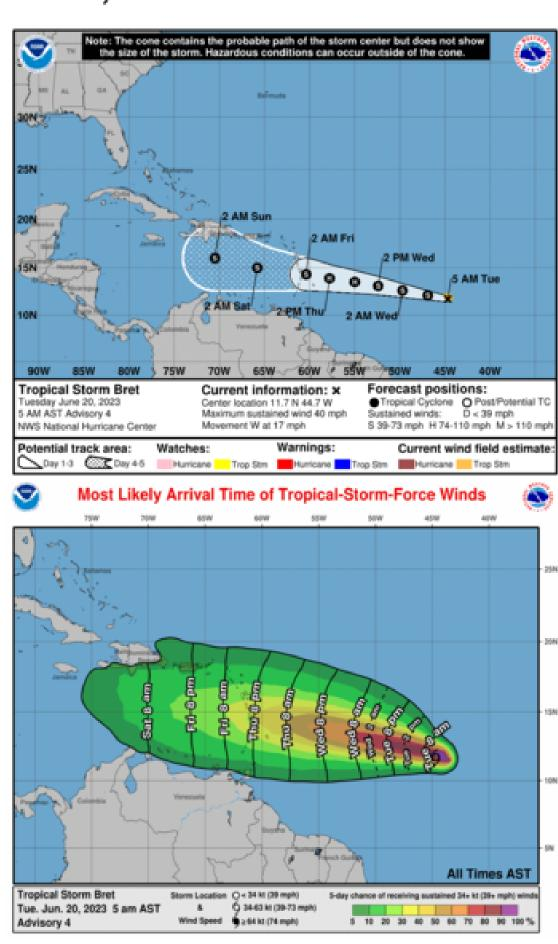




### Key Messages for Tropical Storm Bret

Advisory 4: 5:00 AM AST Tue Jun 20, 2023

- 1. Bret is forecast to initially strengthen and then move across the Lesser Antilles near hurricane intensity on Thursday and Friday, bringing a risk of flooding from heavy rainfall, strong winds, and dangerous storm surge and waves.
- 2. Given the larger than usual uncertainty in the track forecast, it is too early to specify the location and magnitude of where these hazards could occur. However, everyone in the Lesser Antilles, Puerto Rico, and the Virgin Islands should closely monitor updates to the forecast for Bret and have their hurricane plan in place.



For more information go to hurricanes.gov

#### Marine Key Messages:

- Waves of 20 ft within 100 nm of the center of Bret developing by tonight
- These winds approaching the Lesser
   Antilles Thursday into Friday



# TROPICAL STORM BRET BRIEFING

You can contact the Tropical Analysis and Forecast Branch at 305-229-4424

The Next Briefing Will Be: Wednesday7:45 AM EDT

You can always find get the latest graphics and information for this storm at www.hurricanes.gov