IMPACTS FOR D7 through the next 2 days)

Winds – Low-Medium

Storm Surge – Low

Rainfall/Flash Flooding – Low

Tornadoes – None

Waves - Low

INVESTAL96 BRIEFING



8:15 AM EDT
Monday, June 28, 2021
Prepared by:

Chris Landsea/Jorge Aguirre

Tropical Analysis and Forecast Branch

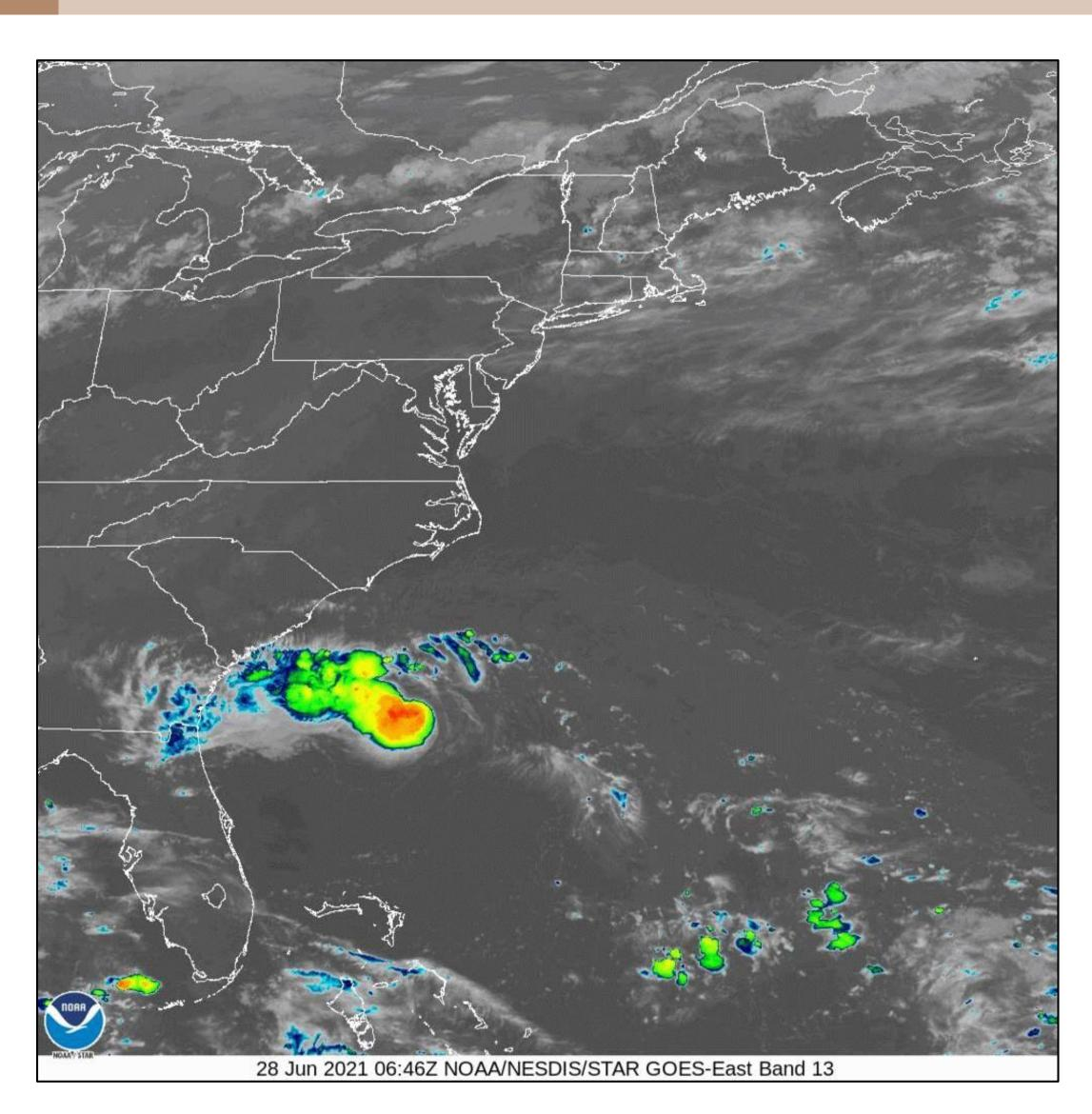
NWS National Hurricane Center



Current Satellite View

Invest AL96





Summary of 800 AM EDT Information

Location... 31N 77W
About 160 nm...ESE of Hilton Head, SC

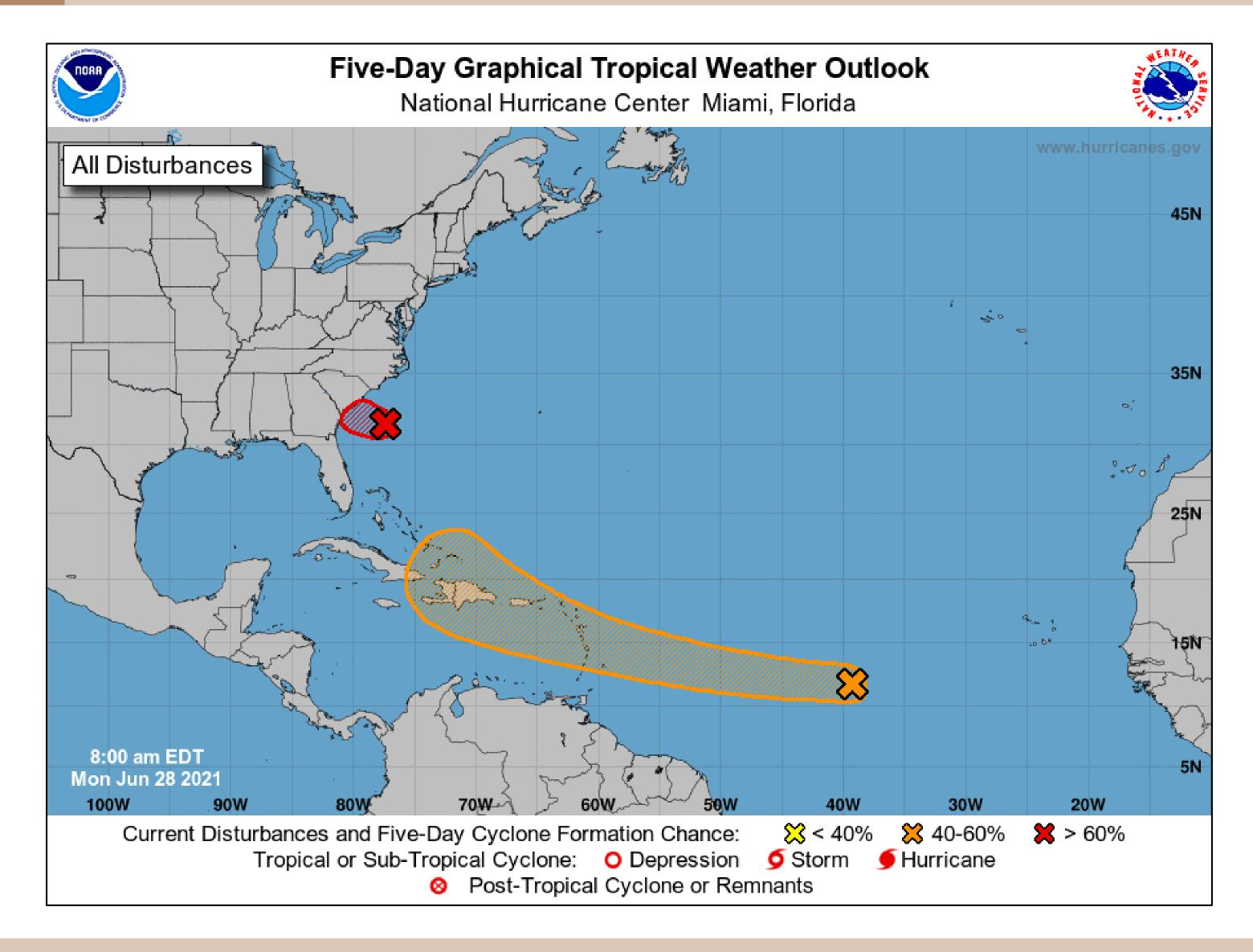
Maximum Sustained Winds...30 kt Present Movement...WNW at 15 kt Peak Seas: 12 FT

Tropical Weather Outlook

Invest AL96



Tropical Analysis and Forecast Branch NWS National Hurricane Center



- A well-defined low pressure system located about 160 nm east-southeast of Hilton Head Island, South Carolina, is producing a large area of showers and thunderstorms mainly west of the center.
- However, any additional increase in organization of the thunderstorm activity would result in the issuance of advisories for a tropical depression or tropical storm later this morning or afternoon.
- The low is forecast to move westnorthwestward at 15 kt, and the system should reach the coast of southern South Carolina or Georgia by this evening.
- If advisories are initiated, then tropical storm warnings could be required for a portion of the Georgia and South Carolina coasts with short notice.
- Regardless of development, a few inches of rain are possible along the immediate coasts of Georgia and southern South Carolina through Tuesday.
- * Formation chance through 48 hours...high...70 percent.
- **Reminder:** The hatched area represents a possible development area, not the system's path after development occurs.



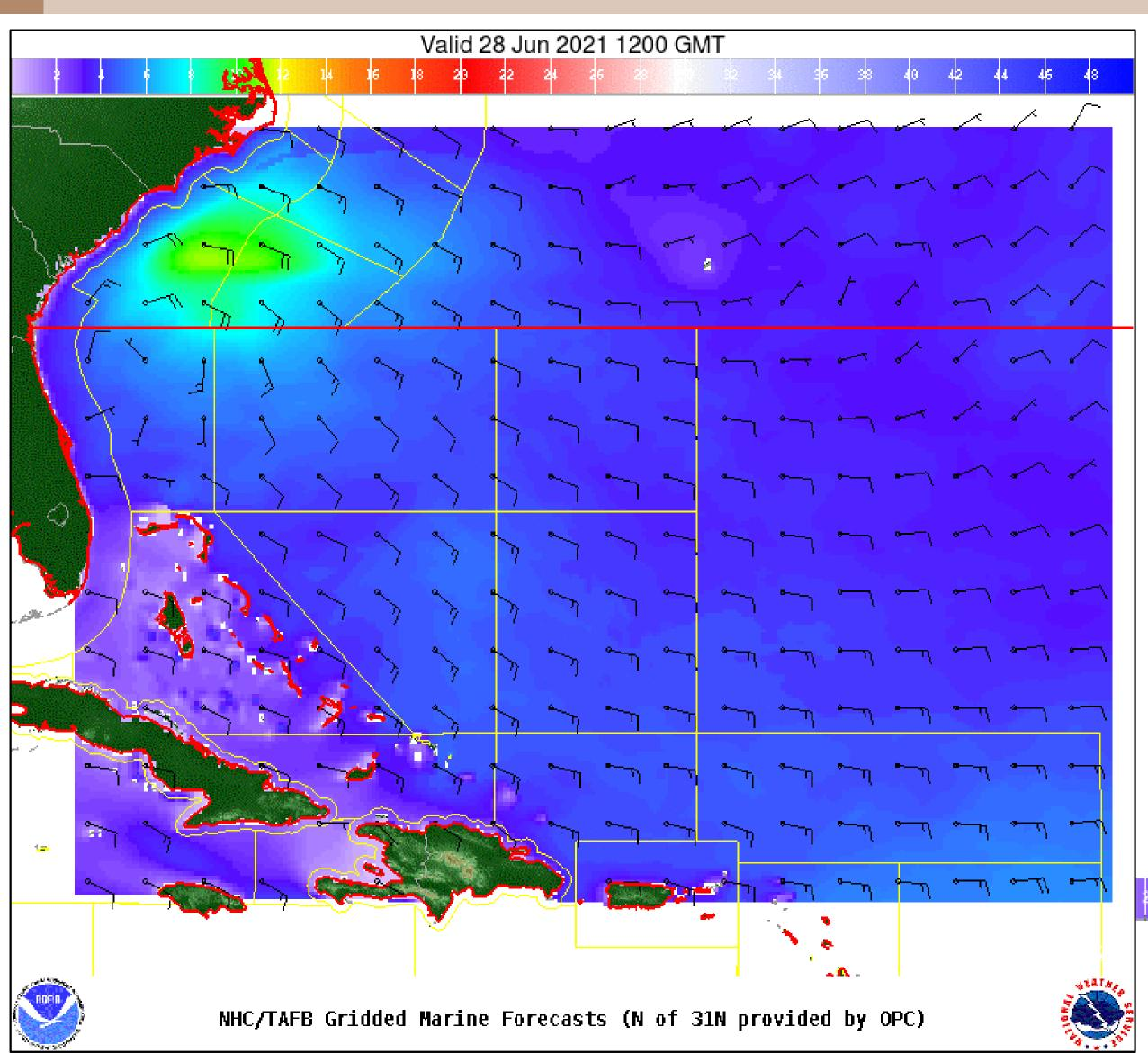
Small Craft Advisory

https://nowcoast.noaa.gov/

Wind And Waves

Invest AL96





Current Conditions

7am EDT, Monday, June 28th, 2021

Peak Winds: 30 kt

Peak Seas: 12 ft



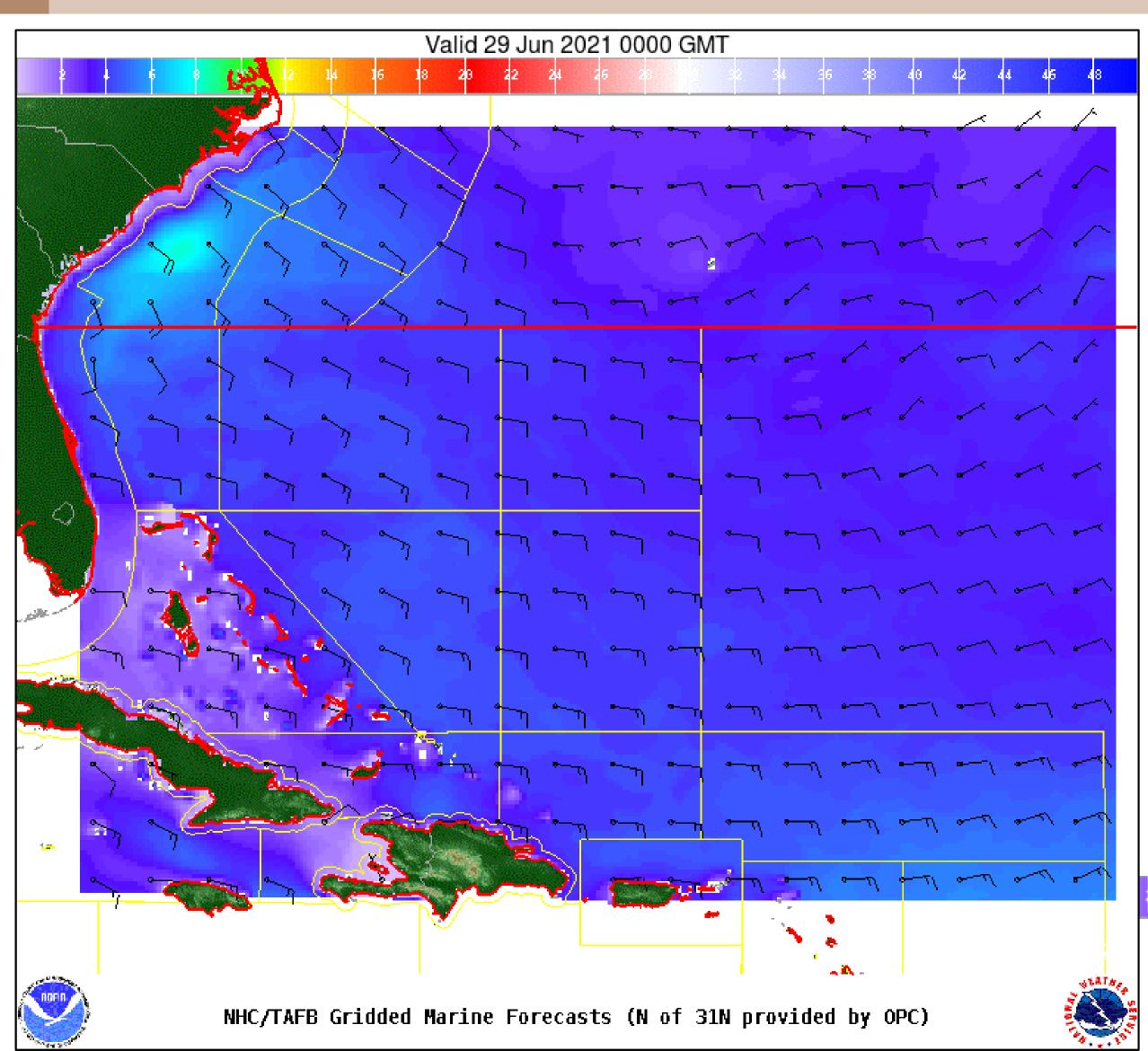


Wind And Waves

Invest AL96



Tropical Analysis and Forecast Branch NWS National Hurricane Center



12 Hour Forecast

7pm EDT, Monday, June 28th, 2021

Peak Winds: 25 kt

Peak Seas: 10 ft



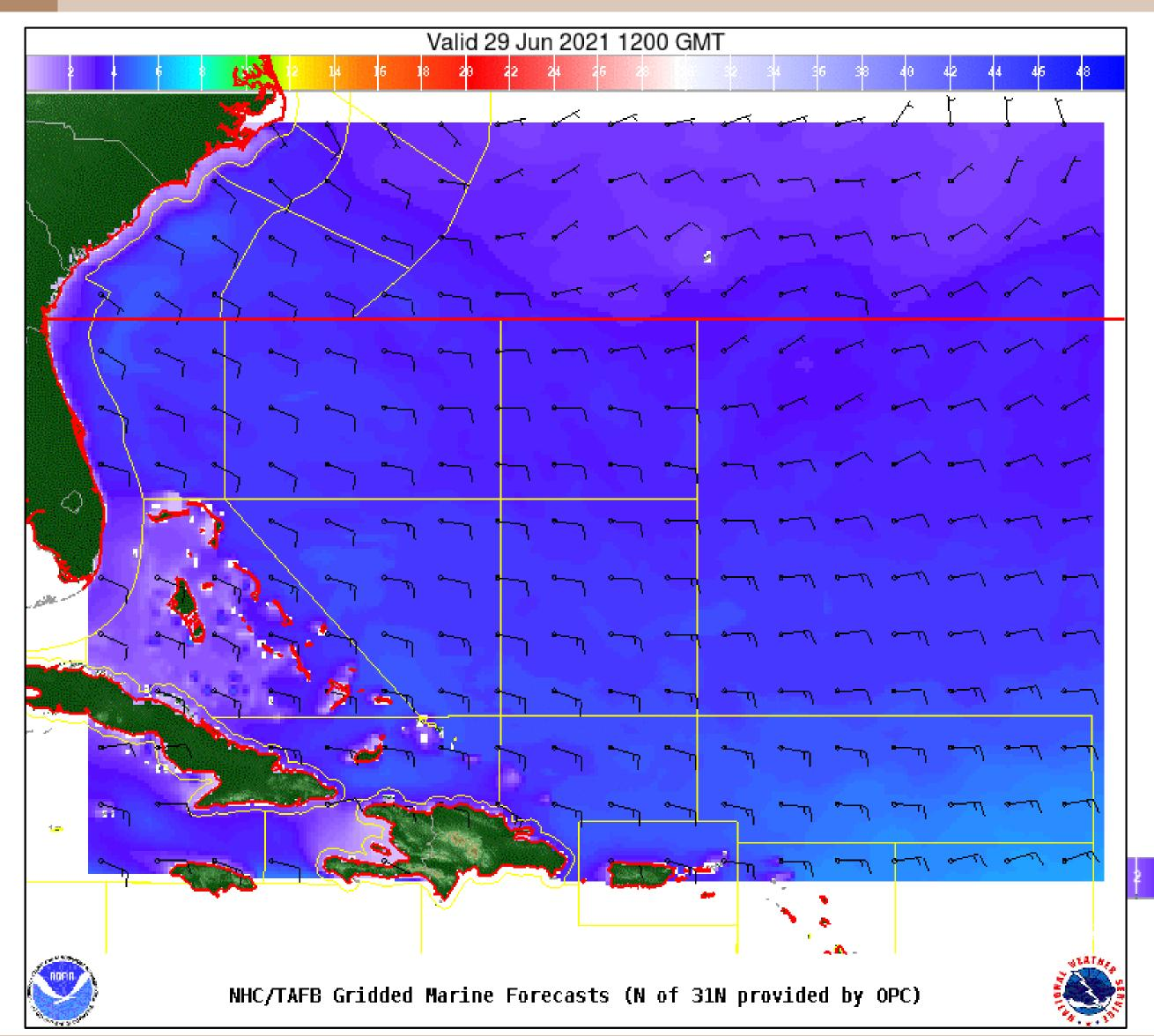


Wind And Waves

Invest AL96



Tropical Analysis and Forecast Branch NWS National Hurricane Center



24 Hour Forecast

7am EDT, Tuesday, June 29th, 2021

Peak Winds: 15 kt

Peak Seas: 6 ft



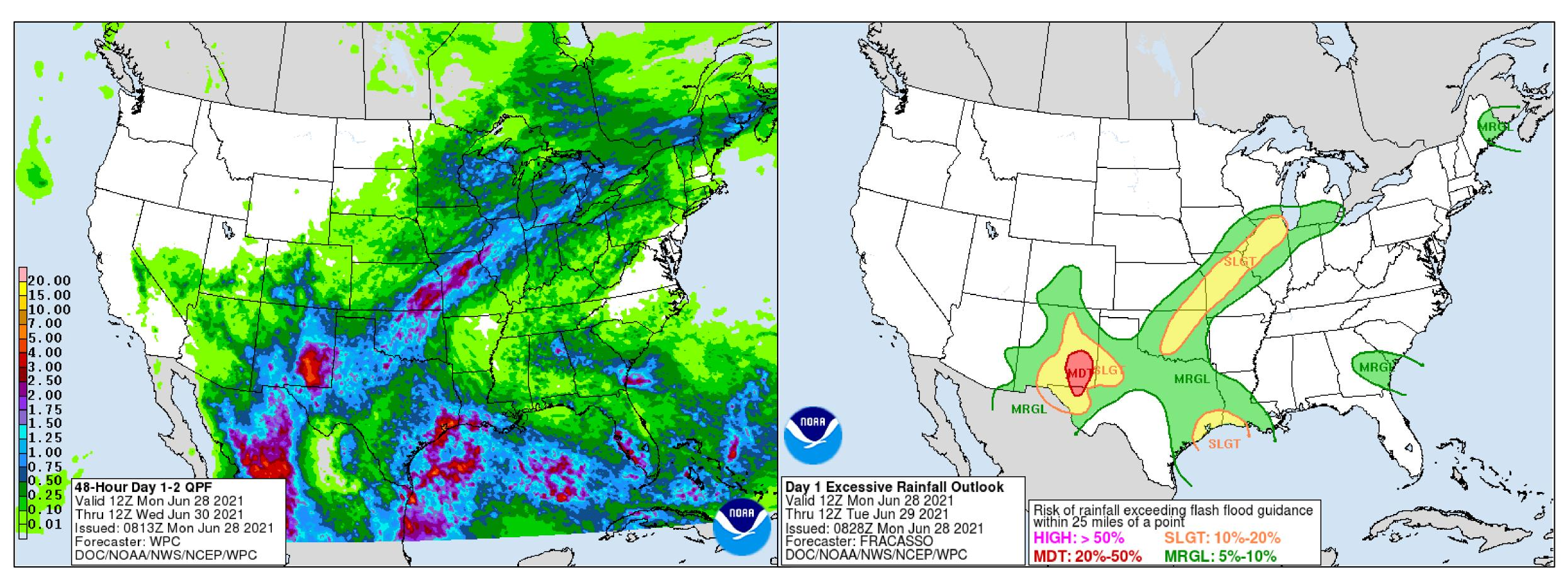


Expected Storm Total Rainfall and Chance of Rainfall Flooding

EATHER SERVICES

Tropical Analysis and Forecast Branch NWS National Hurricane Center

Invest AL96 Images from NWS Weather Predication Center



 Total rainfall in inches through Wednesday morning. Risk of rainfall exceeding flash flood guidance within 25 miles of a point

HIGH: > 50% SLGT: 10%-20%

MDT: 20%-50% MRGL: 5%-10%

Valid through Tuesday morning

- Low pressure system likely to become tropical depression or storm later today
- Expected to make landfall tonight or early Tuesday as either tropical depression or storm in northern GA or SC

IMPACTS FOR D7 through the next 2 days)

Winds – Low-Medium

Storm Surge - Low

Rainfall/Flash Flooding – Low

Tornadoes – None

Waves - Low



INVEST AL96 BRIEFING

You can contact the Tropical Analysis and Forecast Branch at 305-229-4424

You can always find get the latest graphics and information for this storm at www.hurricanes.gov